













Wilbur Cross: Wallingford (1 of 2)





Quinnipiac flood plain, buildings adjacent to highway, loss of woodland buffer (18-33 acres)

Wilbur Cross: Wallingford (2 of 2)

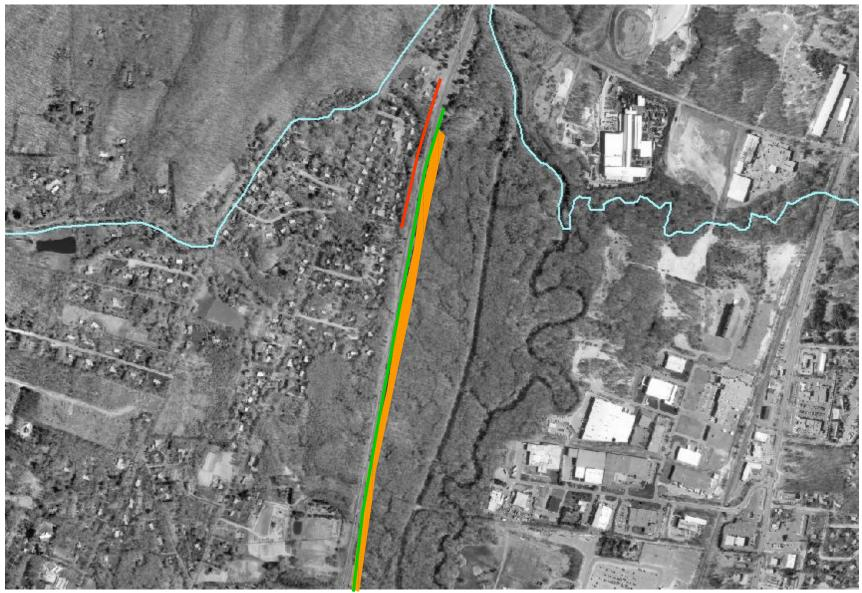




Quinnipiac flood plain, buildings adjacent to highway, loss of woodland buffer (18-33 acres)



Wilbur Cross: North Haven



Quinnipiac flood plain, buildings adjacent to highway, loss of woodland buffer (51-97 acres)

middletown norwalk

Wilbur Cross: North Haven – Hamden



Quinnipiac flood plain, buildings adjacent to highway, loss of woodland buffer (51-97 acres)

Wilbur Cross: Hamden





Wetlands, buildings adjacent to highway, loss of woodland buffer (51-97 acres)

Wilbur Cross: Hamden





Wetlands, buildings adjacent to highway, loss of woodland buffer (51-97 acres)




Wilbur Cross: Orange Service Area



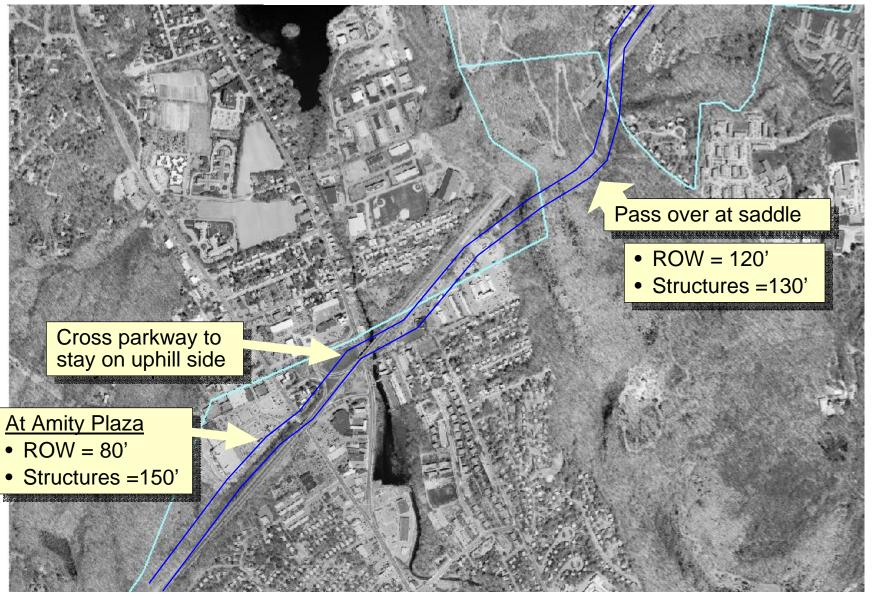


Crossing West Rock: Approaching Tunnel






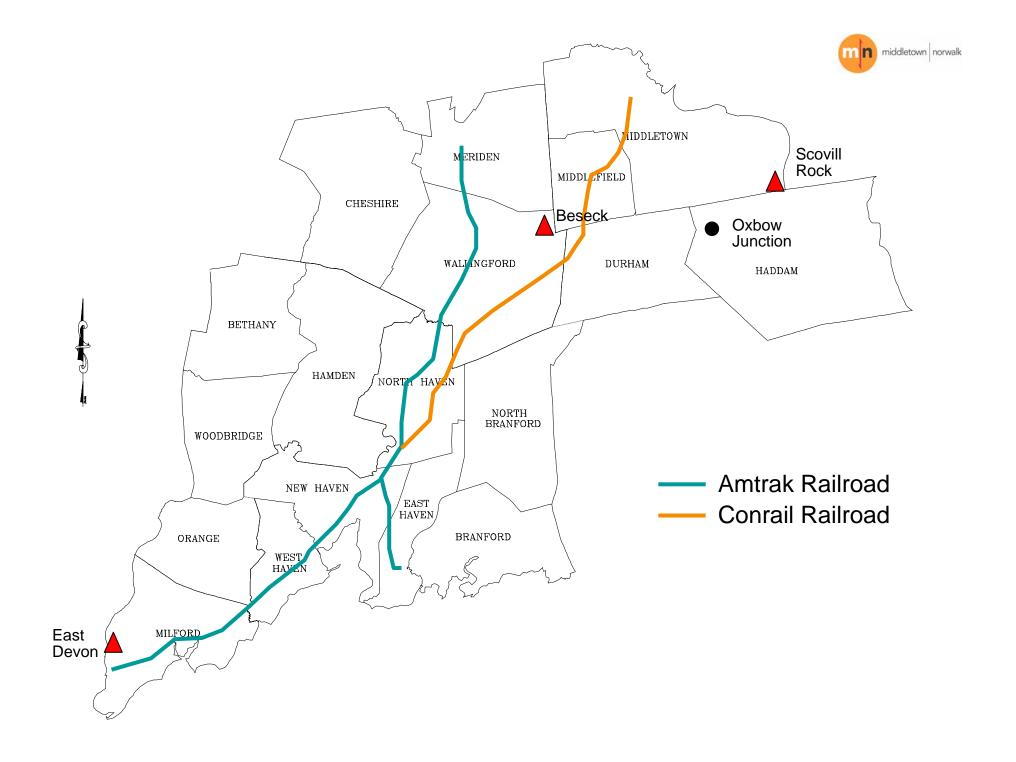
Crossing West Rock






Crossing West Rock: View at Rock Cut







Amtrak: Wallingford (1 of 2)





Amtrak: Wallingford (2 of 2)





Amtrak: Wallingford-North Haven





Conrail/ "Airline": North Haven

