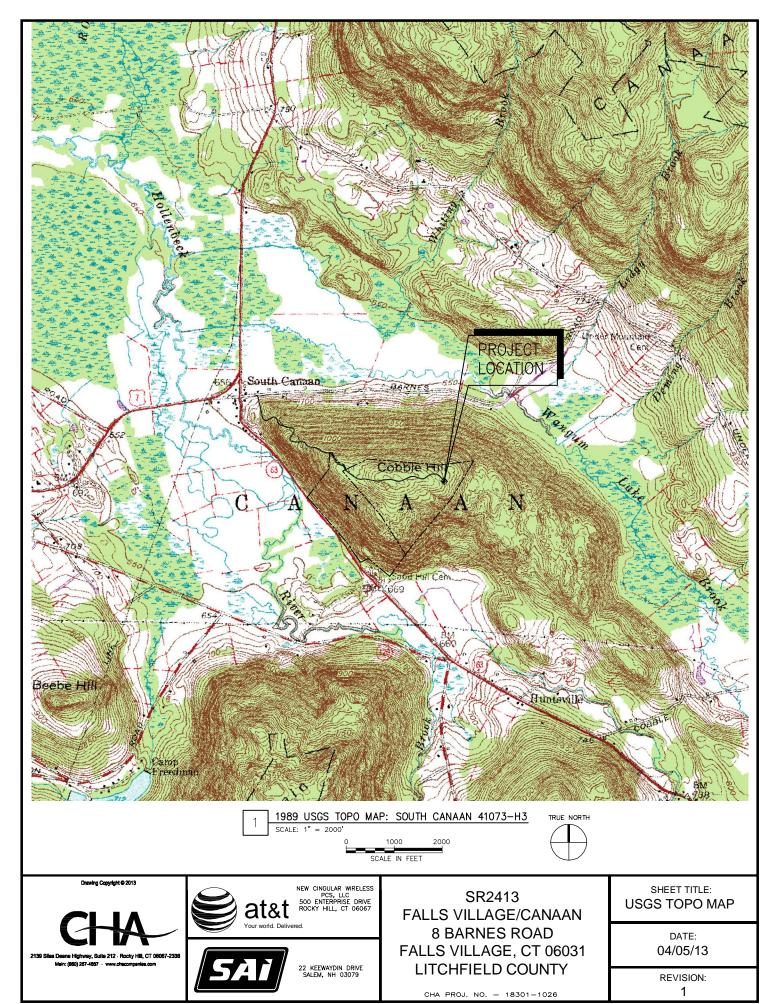
# ATTACHMENT 2









Drawing Copyright © 2013





NEW CINCULAR WIRELESS PCS, LLC SOO ENTERPRISE DRIVE ROCKY HILL, CT 06067



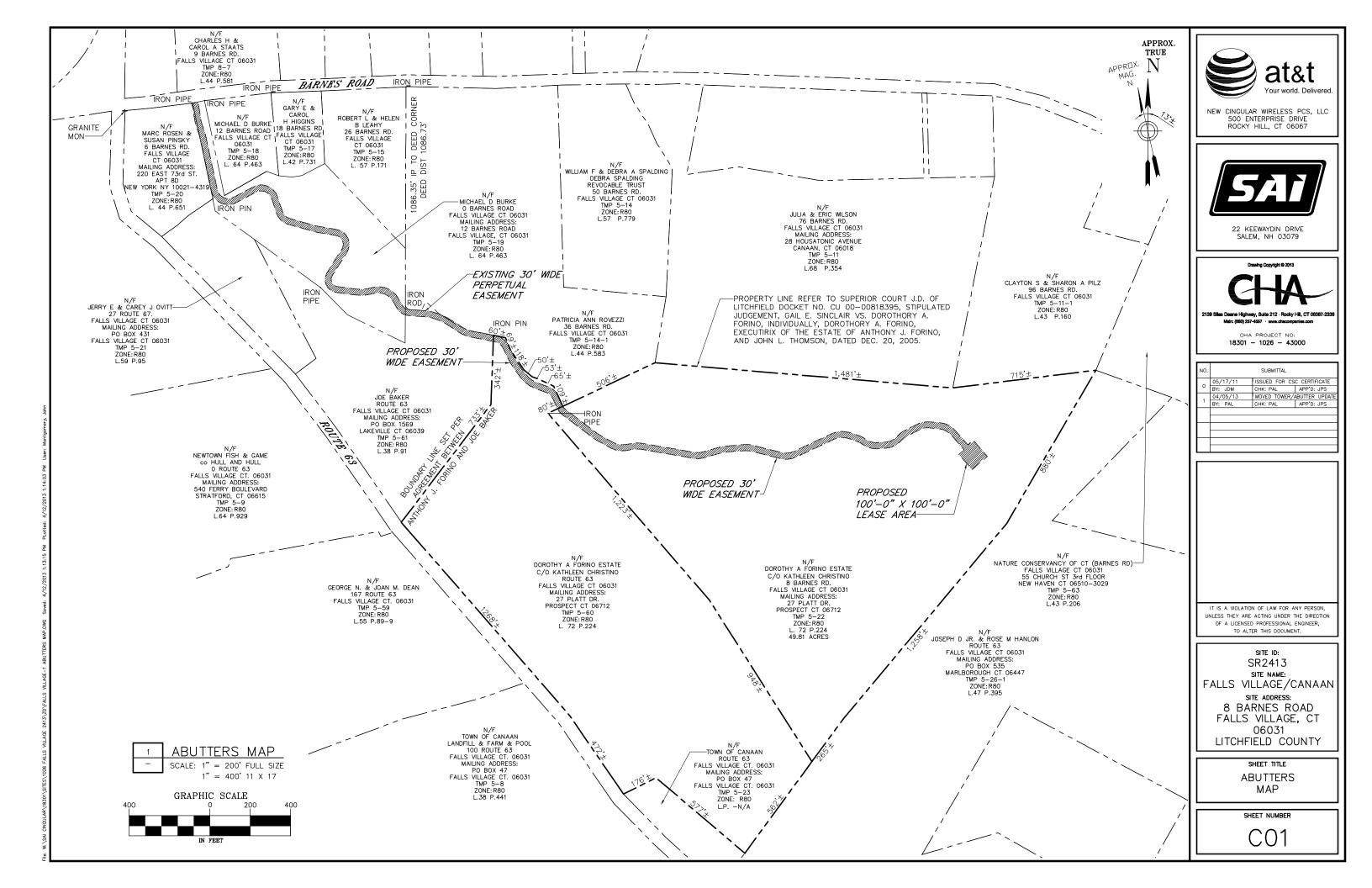
22 KEEWAYDIN DRIVE SALEM, NH 03079 SR2413
FALLS VILLAGE/CANAAN
8 BARNES ROAD
FALLS VILLAGE, CT 06031
LITCHFIELD COUNTY

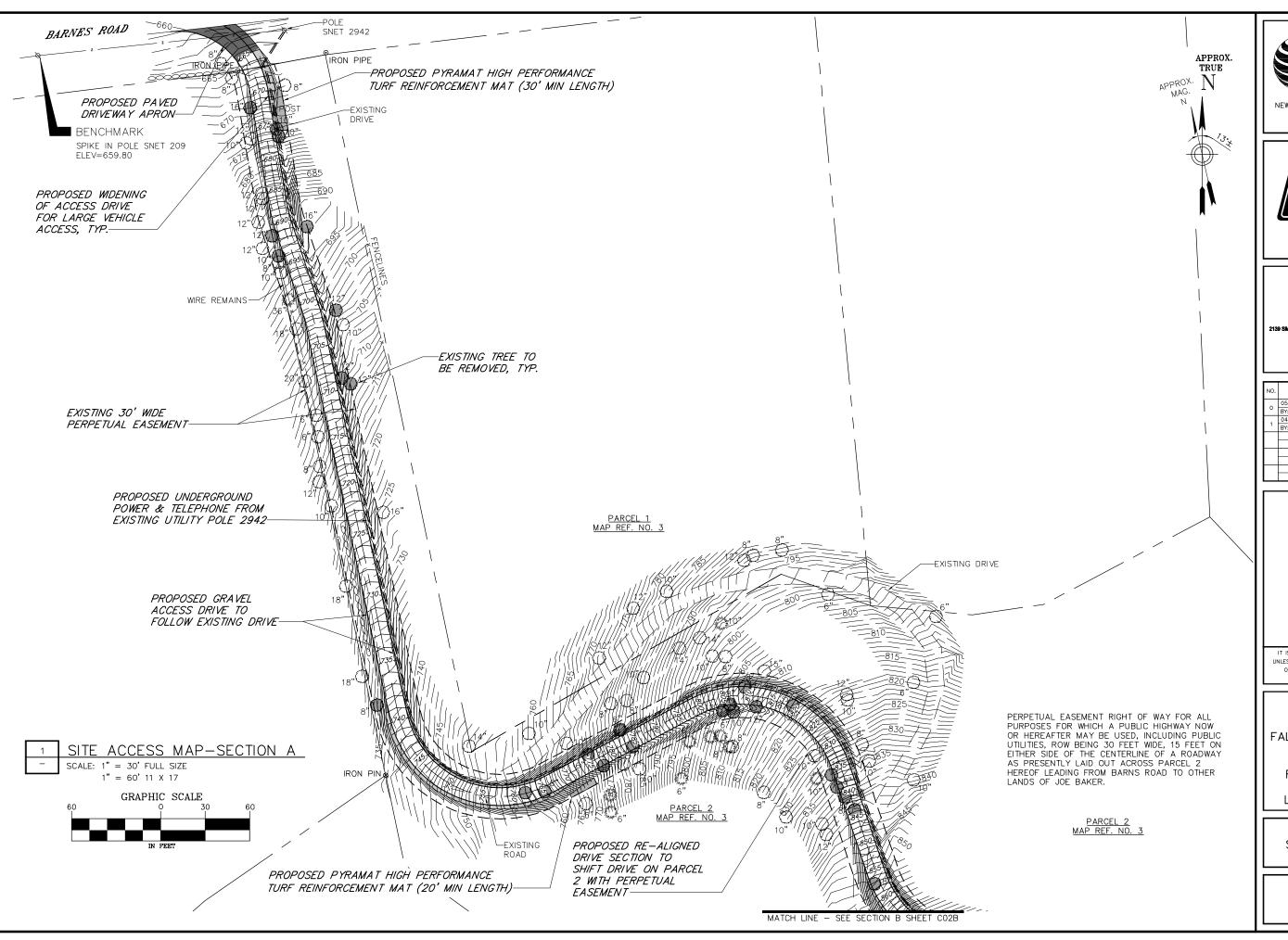
CHA PROJ. NO. - 18301-1026-43000

SHEET TITLE:
AERIAL PHOTO

DATE: 04/05/13

REVISION:







NEW CINGULAR WIRELESS PCS, LLC 500 ENTERPRISE DRIVE ROCKY HILL, CT 06067



22 KEEWAYDIN DRIVE SALEM, NH 03079

Drawing Copyright © 2013

CHA

Main: (860) 257-4557 · www.chacompanies.com

18301 - 1026 - 43000

	NO.	SUBMITTAL		
П	0	05/17/11	ISSUED FOR CS	C CERTIFICATE
		BY: JDM	CHK: PAL	APP'D: JPS
	1	04/05/13	MOVED TOWER/	ABUTTER UPDATE
		BY: PAL	CHK: PAL	APP'D: JPS

IT IS A MOLATION OF LAW FOR ANY PERSON, UNLESS THEY ARE ACTING UNDER THE DIRECTION OF A LICENSED PROFESSIONAL ENGINEER, TO ALTER THIS DOCUMENT.

SITE ID:

SR2413
SITE NAME:

FALLS VILLAGE/CANAAN
SITE ADDRESS:

8 BARNES ROAD
FALLS VILLAGE, CT
06031

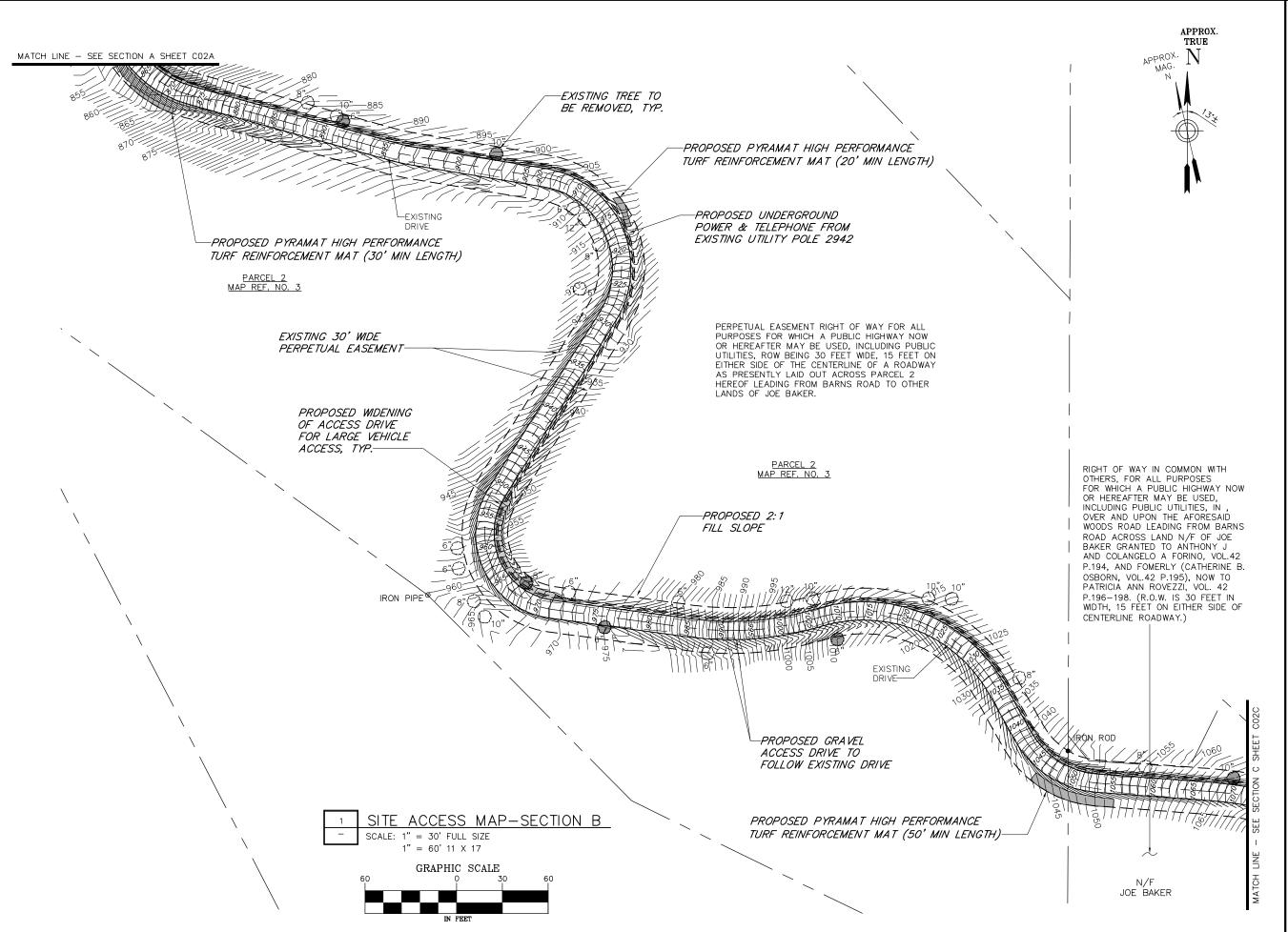
LITCHFIELD COUNTY

SHEET TITLE

SITE ACCESS MAP

SHEET NUMBER

CO2A





NEW CINGULAR WIRELESS PCS, LLC 500 ENTERPRISE DRIVE ROCKY HILL, CT 06067



22 KEEWAYDIN DRIVE SALEM, NH 03079

139 Silas Daana Highway, Suita 212 - Rocky Hill, CT 06067-

CHA PROJECT NO: 18301 - 1026 - 43000

NO	SUBMITTAL		
_	05/17/11	ISSUED FOR CS	C CERTIFICATE
0	BY: JDM	CHK: PAL	APP'D: JPS
	04/05/13	MOVED TOWER/	ABUTTER UPDATE
1	BY: PAL	CHK: PAL	APP'D: JPS
Г			
ı			

IT IS A VIOLATION OF LAW FOR ANY PERSON, UNLESS THEY ARE ACTING UNDER THE DIRECTION OF A LICENSED PROFESSIONAL ENGINEER, TO ALTER THIS DOCUMENT.

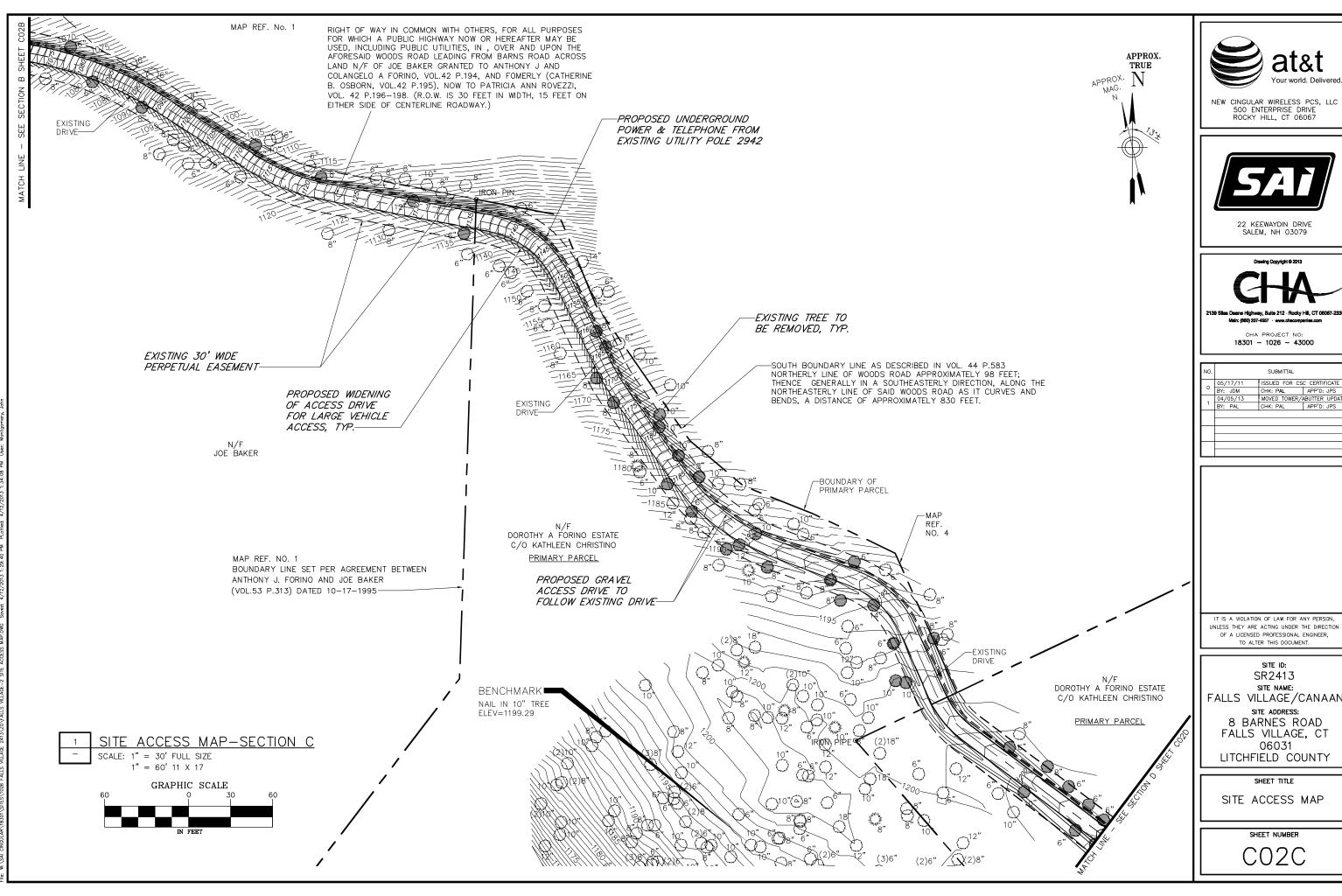
SITE ID:
SR2413
SITE NAME:
FALLS VILLAGE/CANAAN
SITE ADDRESS:
8 BARNES ROAD
FALLS VILLAGE, CT
06031
LITCHFIELD COUNTY

SHEET TITLE

SITE ACCESS MAP

SHEET NUMBER

C02E



at&t



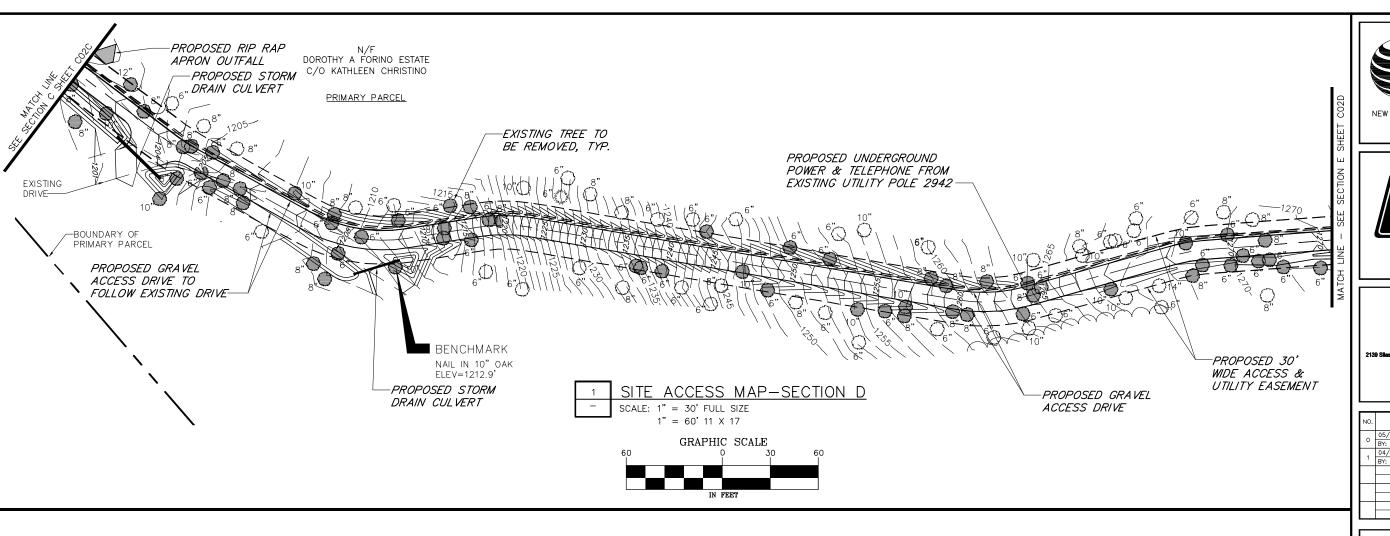
18301 - 1026 - 43000

NO.	SUBMITTAL		
	05/17/11	ISSUED FOR CS	C CERTIFICATE
0	BY: JDM	CHK: PAL	APP'D: JPS
	04/05/13	MOVED TOWER/	ABUTTER UPDATE
1	BY: PAL	CHK: PAL	APP'D: JPS
1			

OF A LICENSED PROFESSIONAL ENGINEER,

SITE NAME: FALLS VILLAGE/CANAAN 8 BARNES ROAD FALLS VILLAGE, CT LITCHFIELD COUNTY

SITE ACCESS MAP





NEW CINGULAR WIRELESS PCS, LLC 500 ENTERPRISE DRIVE ROCKY HILL, CT 06067



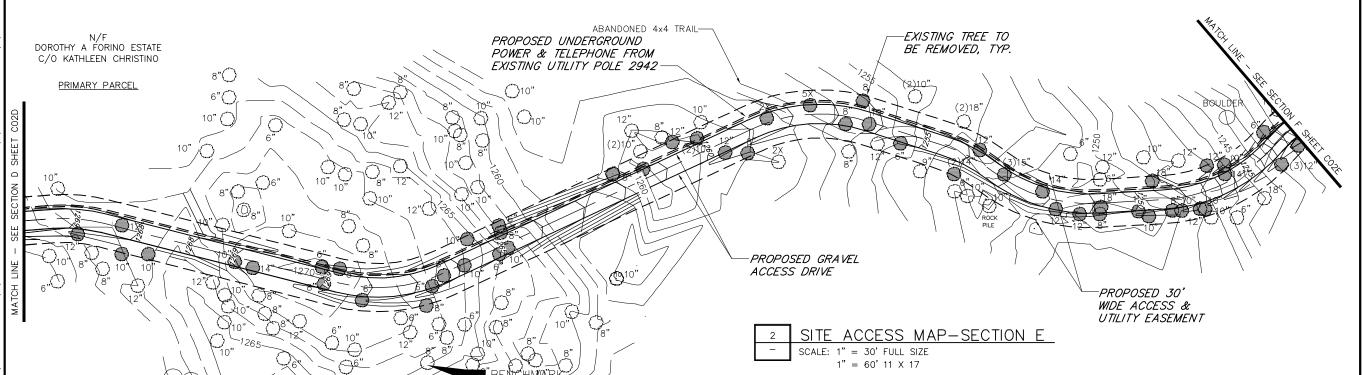
22 KEEWAYDIN DRIVE SALEM, NH 03079

CHA-

CHA PROJECT NO:

18301 - 1026 - 43000

NO.		SUBMITTAL	
_	05/17/11	ISSUED FOR CS	C CERTIFICATE
0	BY: JDM	CHK: PAL	APP'D: JPS
	04/05/13	MOVED TOWER/	ABUTTER UPDATE
1	BY: PAL	CHK: PAL	APP'D: JPS
		-	



GRAPHIC SCALE

IT IS A VIOLATION OF LAW FOR ANY PERSON, UNLESS THEY ARE ACTING UNDER THE DIRECTION OF A LICENSED PROFESSIONAL ENGINEER, TO ALTER THIS DOCUMENT.

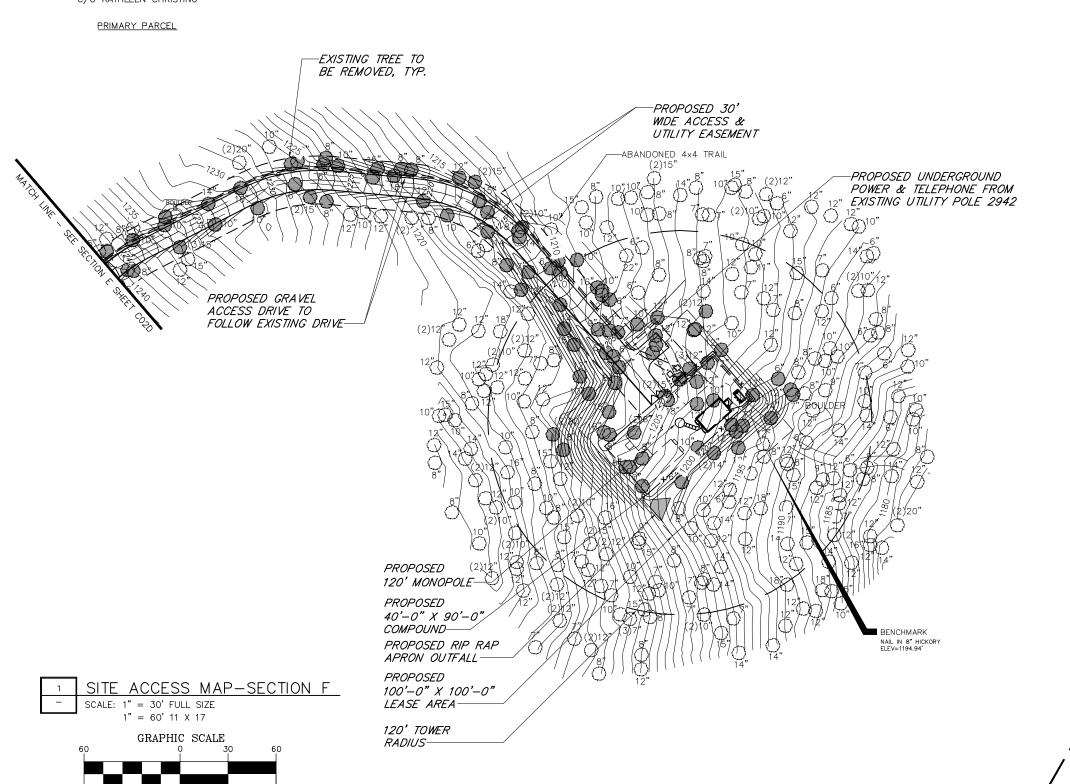
SITE ID:
SR2413
SITE NAME:
FALLS VILLAGE/CANAAN
SITE ADDRESS:
8 BARNES ROAD
FALLS VILLAGE, CT
06031
LITCHFIELD COUNTY

SHEET TITLE

SITE ACCESS MAP

SHEET NUMBER

N/F DOROTHY A FORINO ESTATE C/O KATHLEEN CHRISTINO





APPROX.
TRUE

-BOUNDARY OF PRIMARY PARCEL NEW CINGULAR WIRELESS PCS, LLC 500 ENTERPRISE DRIVE ROCKY HILL, CT 06067



22 KEEWAYDIN DRIVE SALEM, NH 03079

Drawing Copyright @ 2013



2139 Silas Deane Highway, Suite 212 · Rocky Hill, CT 08067-2

18301 - 1026 - 43000

NO.	SUBMITTAL		
0	05/17/11 ISSUED FOR CSC CERTIFICATE		
	BY: JDM	CHK: PAL	APP'D: JPS
1	04/05/13	MOVED TOWER/	ABUTTER UPDATE
	BY: PAL	CHK: PAL	APP'D: JPS
		•	

IT IS A VIOLATION OF LAW FOR ANY PERSON, UNLESS THEY ARE ACTING UNDER THE DIRECTIO OF A LICENSED PROFESSIONAL ENGINEER, TO ALTER THIS DOCUMENT.

SITE ID:

SR2413
SITE NAME:

FALLS VILLAGE/CANAAN
SITE ADDRESS:

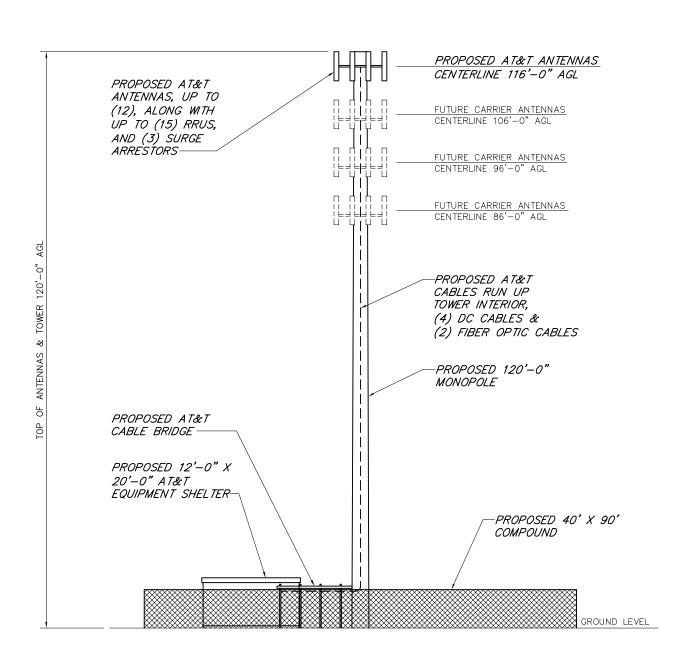
8 BARNES ROAD
FALLS VILLAGE, CT
06031
LITCHFIELD COUNTY

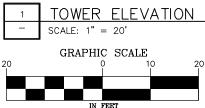
SHEET TIT

SITE ACCESS MAP

SHEET NUMBER

CO2E







Drawing Copyright © 2013



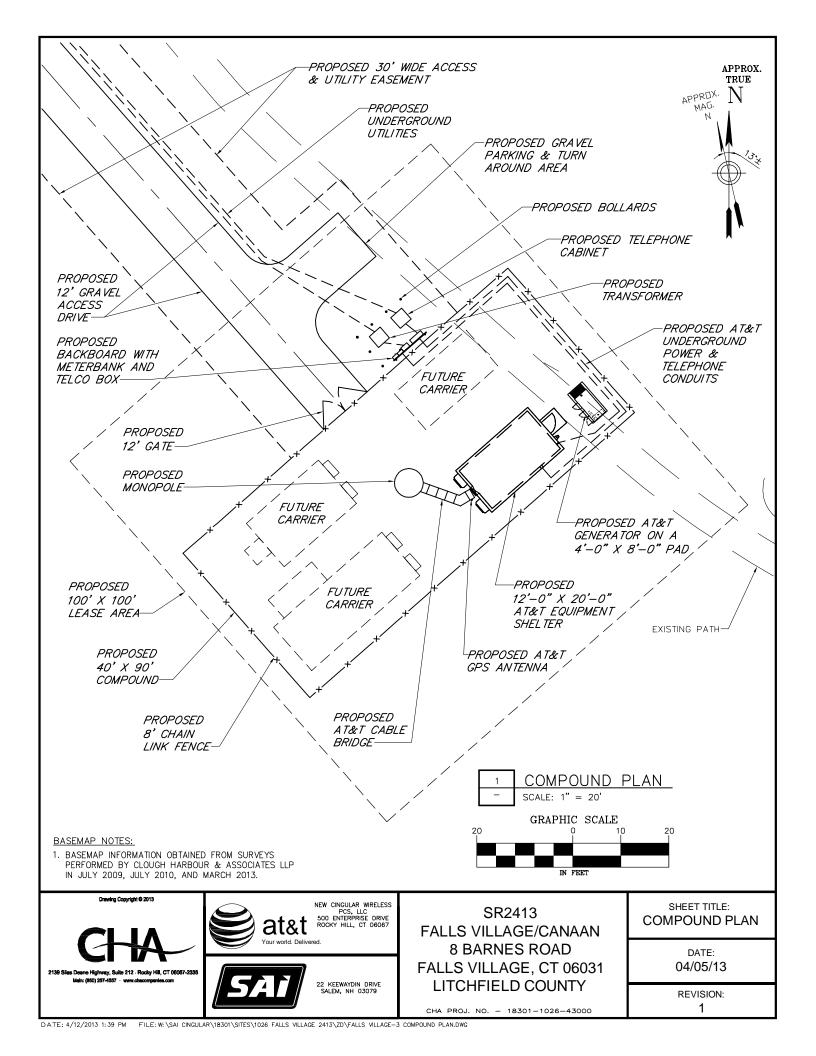
22 KEEWAYDIN DRIVE SALEM, NH 03079 SR2413
FALLS VILLAGE/CANAAN
8 BARNES ROAD
FALLS VILLAGE, CT 06031
LITCHFIELD COUNTY

CHA PROJ. NO. - 18301-1026-43000

SHEET TITLE:
TOWER ELEVATION

DATE: 04/05/13

REVISION:





April 5, 2013

Site Number: SR2413

Site Name: Falls Village / Canaan

Site Address: 8 Barnes Road, Falls Village, CT 06031

### **Access distances:**

Distance of access over new gravel driveway: 5,170'

Total distance of site access: 5,170'

## **Distance to Nearest Wetlands:**

No wetlands found on property.

#### **Distance to Property Lines:**

344' to the northern property boundary 1,487' to the southern property boundary 1,088' to the western property boundary 313' to the eastern property boundary

#### **Residence Information:**

There are 0 residences within 1,000' feet of the tower. The closest residence is 1,580' to the north and is owned by Clayton & Sharon Pilz and is located at 96 Barnes Road.

## **Tree Removal Count:**

See tree letter.

#### Distance to Nearest Town (Must notify town if less than 2,500'):

The nearest town to the proposed tower is Salisbury. The town boundary is 13,400' to the west.



April 5, 2013

New Cingular Wireless PCS, LLC 500 Enterprise Drive Rocky Hill, CT 06067

RE: **Tree Inventory** 

Site: Falls Village / Canaan

8 Barnes Road

Falls Village, CT 06031 CHA # 18301-1026-43000

A site survey was completed at the subject site in July of 2009, July of 2010, and March 2013. A requirement of the survey involved determining the location of all trees within the topographic survey area with a diameter at breast height of 6" or larger. As can be seen on the site access map, there are two-hundred ninety-seven (297) trees with a diameter of 6" or larger within the area of the proposed access road and compound which need to be removed for construction of the facility. The quantity and size of trees being removed is summarized in the table below:

Tree Diameter	Number of Trees
	to be Removed
6"	74
7"	6
8"	71
9"	1
10"	58
12"	46
14"	13
15"	14
16"	5
18"	7
20"	2
TOTAL	297

If you have any questions, comments or need further information, please do not hesitate to contact our office.

Very truly yours,

**CLOUGH HARBOUR & ASSOCIATES LLP** 

Paul Lustam

Paul Lusitani, P.E. Project Engineer

W:\SAI Cingular\18301\Sites\1026 Falls Village 2413\ZD\FALLS VILLAGE-10 TREE INVENTORY.doc