What is the Connecticut Statewide Transportation Study?

The study collected information on average daily travel behavior of representative group of residents in the state of Connecticut including how they travel, where they go, why they travel, and how long it takes. Additionally, the study collected household and person level demographic information.

How are the statistics compiled?

The statistics were generated using travel survey data from the 2016 Connecticut Statewide Transportation Study. All statistics reported are based on weighting analysis to match characteristics of CT residents from the 2009-2013 American Community Survey.

What else should I know about the statistics reported?

Where appropriate, imputed, or logically estimated, values are utilized to supplement the collected data from the survey. As with any survey, the statistics are subject to error and bias.

How can I learn more about the study?

Please visit:

ct.gov/dot/cwp/view.asp?a =1383&Q=586922 for more information.



Greater Bridgeport Valley
MPO Statistics



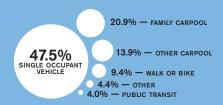


How many trips do CT Residents make on an average weekday?

Total individual trips made is about 1.3 million. These are made by nearly 0.4 million CT residents residing in 0.1 million households.



How do they travel?

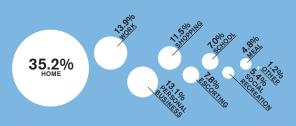


How long do they travel for?





Why do they travel?





What is the composition of households?







What is the profile of vehicle ownership?









What is the distribution of household income?

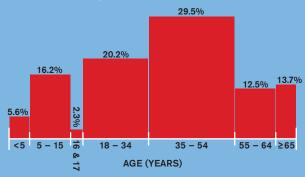


What are the different housing types?





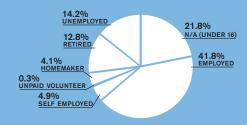
What is the age distribution of residents?



What is the gender profile?



What is the distribution of employment status?



What is the distribution of driver's license status?

