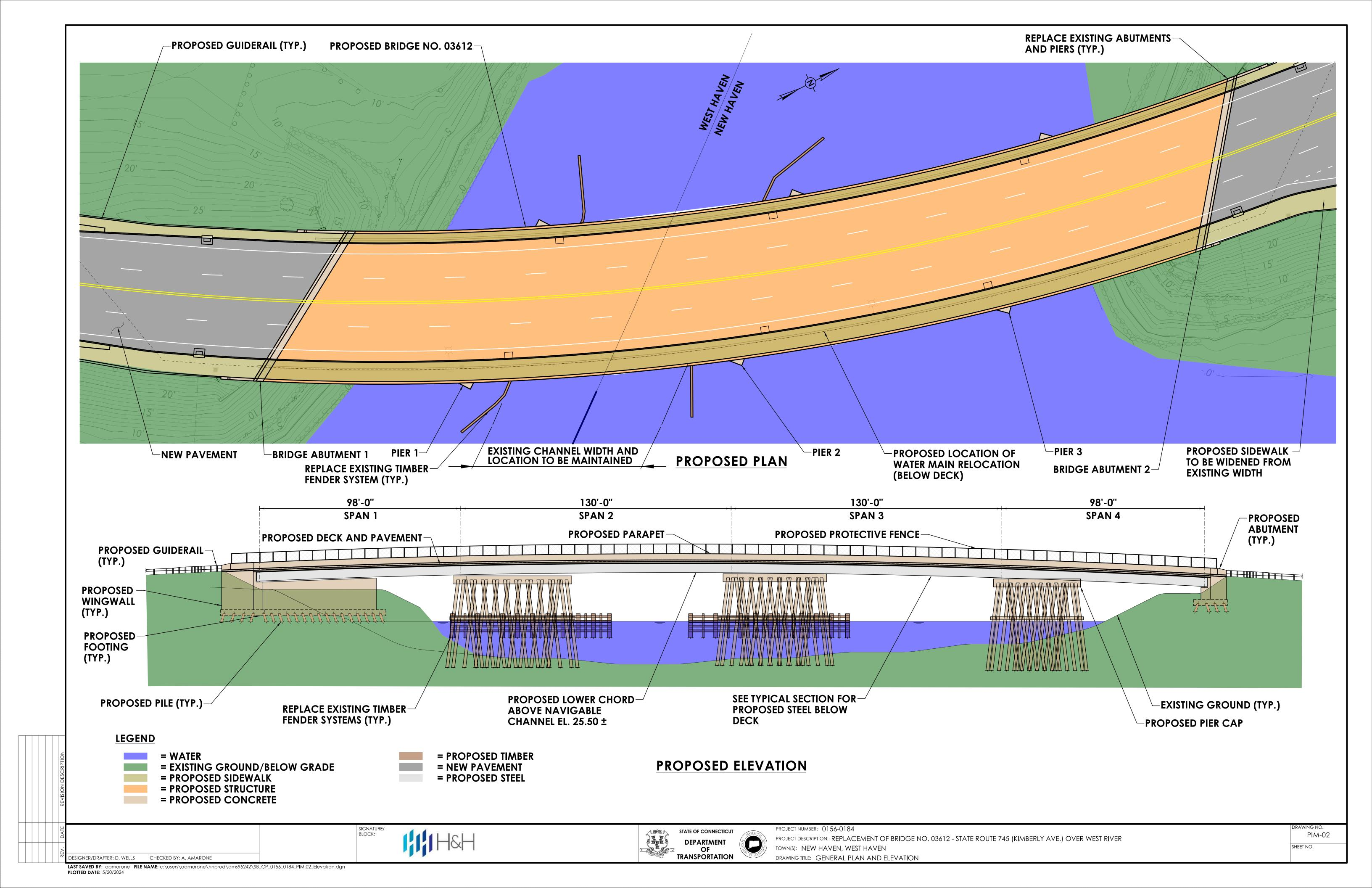
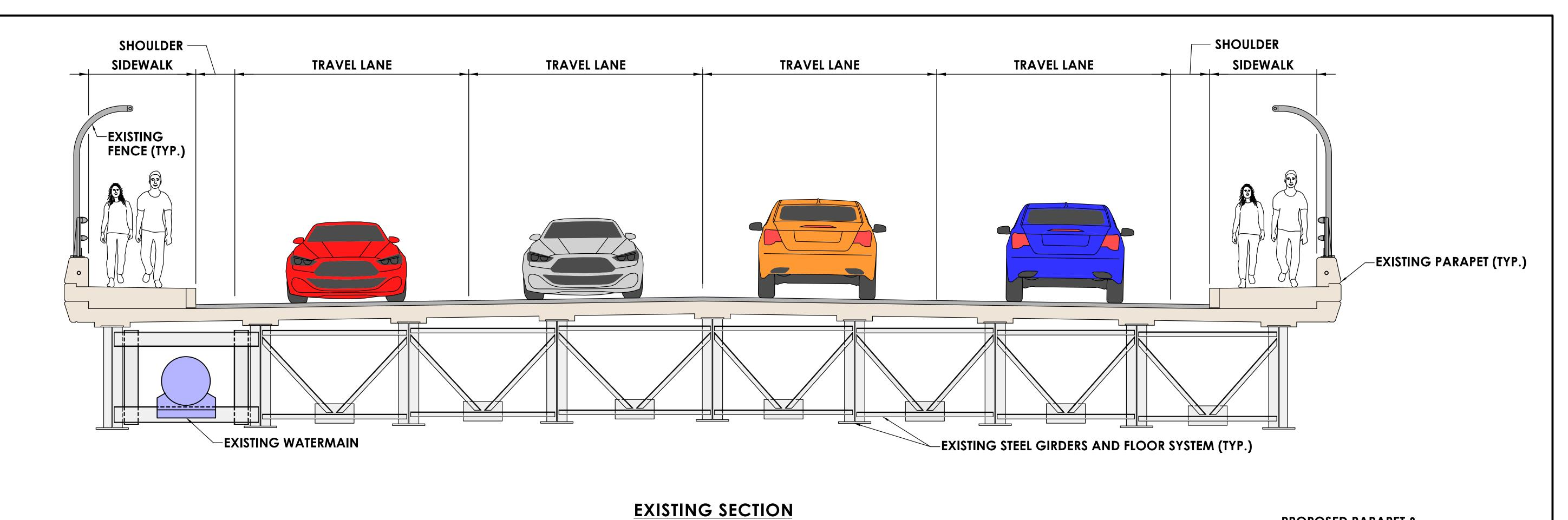
REPLACE EXISTING— CONSTRUCTION EASEMENT— PROPOSED BRIDGE— ABUTMENTS AND PIERS (TYP.) NO. 03612 INTERSECTION SIGNAL AND -APPROXIMATE LIMITS
OF PAVING **CROSSWALK IMPROVEMENTS** KIMBERLY AVE. STATE ROUTE 745 (KIMBERLY AVE.) NOUTE 10 (ELLAT. GRASSO BLVD) **BRIDGE ABUTMENT 1-**PIER 1— PIER 2 PIER 3 -PROPOSED -BRIDGE ABUTMENT 2 RECONSTRUCTED-APPROXIMATE LIMITS— **GUIDERAIL PAVEMENT OF PAVING** PROPOSED FENDER SYSTEM (TYP.)— (TYP.) **LEGEND** PROPOSED LOCATION OF RELOCATED WATER MAIN = RECONSTRUCTED PAVEMENT = EXISTING UNDISTURBED PAVEMENT = PROPOSED SIDEWALK = PROPOSED STRUCTURE = RIGHT OF WAY **OVERALL PLAN** PROJECT NUMBER: 0156-0184 STATE OF CONNECTICUT PIM-01 PROJECT DESCRIPTION: REHABILITATION OF BRIDGE NO. 03612 - STATE ROUTE 745 (KIMBERLY AVE.) OVER WEST RIVER DEPARTMENT

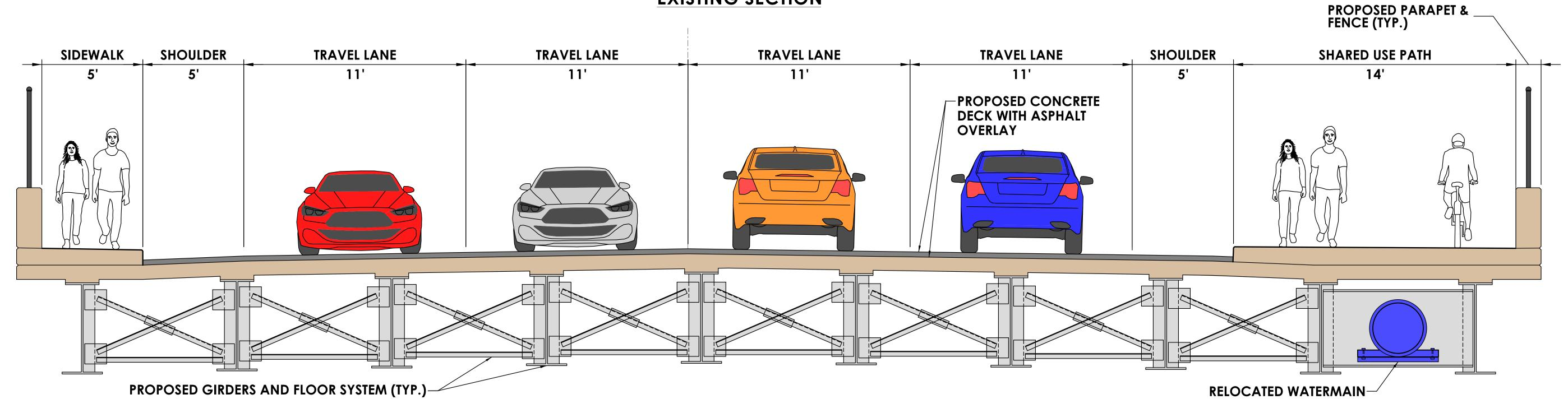
■ OF

TRANSPORTATION DRAWING TITLE: OVERALL PLAN CHECKED BY: A. AMARONE

LAST SAVED BY: aamarone FILE NAME: c:\users\aamarone\hhprod\dms95242\SB_CP_0156_0184_PIM.01_Highway Plan.dgn PLOTTED DATE: 5/20/2024





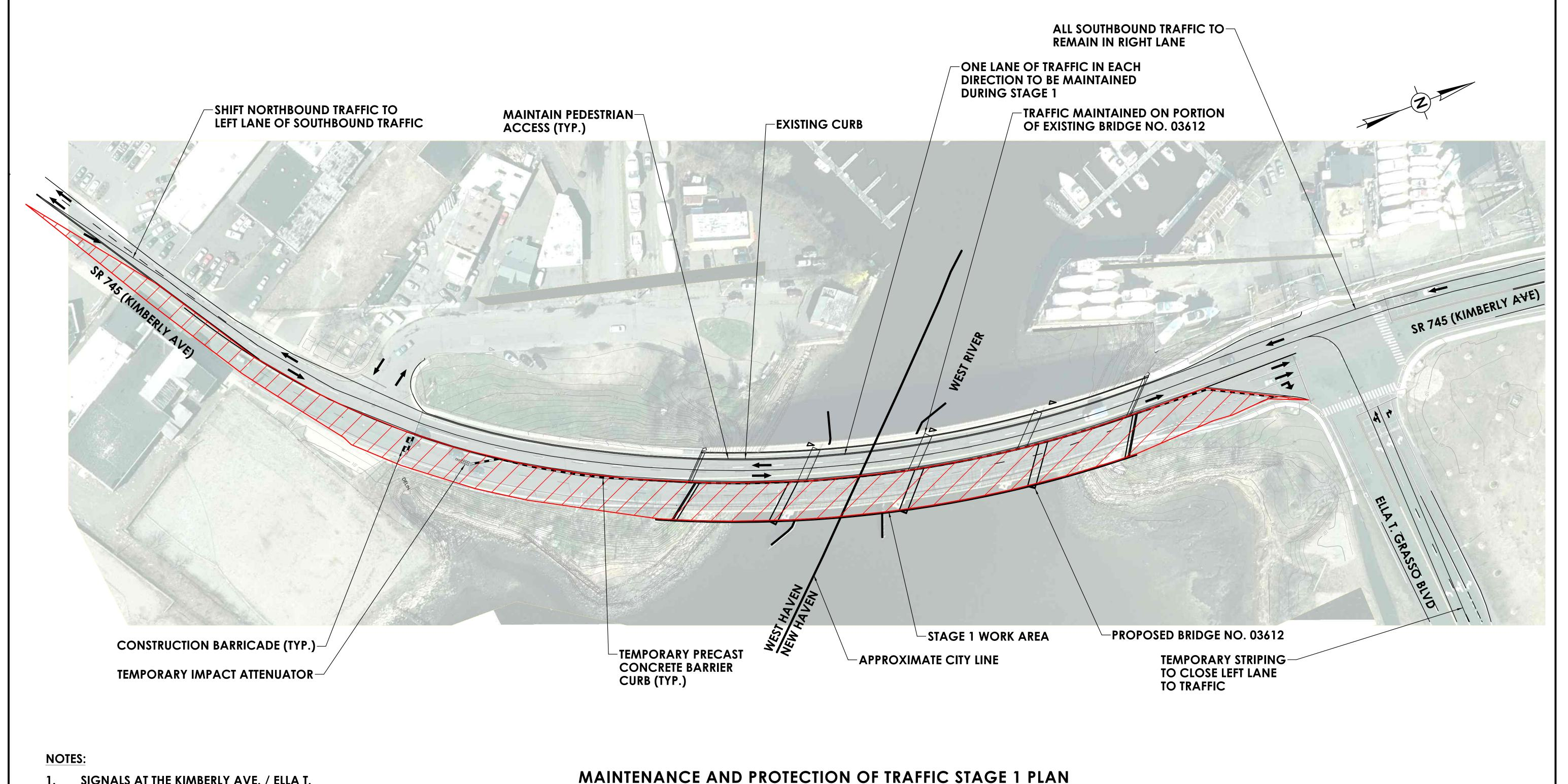


PROPOSED SECTION



OF TRANSPORTATION

PIM-03



- 1. SIGNALS AT THE KIMBERLY AVE. / ELLA T. GRASSO BLVD AND KIMBERLY AVE. / KIMBERLY AVE. EXT. INTERSECTIONS TO BE ADJUSTED AS NECESSARY.
- 2. THE NAVIGATION CHANNEL WILL BE MAINTAINED FOR MARITIME TRAFFIC THROUGHOUT CONSTRUCTION

LEGEND

= ROAD CLOSURE/WORK ZONE

111H&H

STATE OF CONNECTICUT

DEPARTMENT

OF

TRANSPORTATION

CUT

CONNECTICUT

PROJECT NUMBER: 0156-0184

PROJECT DESCRIPTION: REPLACEMENT OF BRIDGE NO. 03612 - STATE ROUTE 745 (KIMBERLY AVE.) OVER WEST RIVER TOWN(S): NEW HAVEN, WEST HAVEN

DRAWING TITLE: MAINTENANCE AND PROTECTION OF TRAFFIC PLAN STAGE 1

PIM-04
SHEET NO.

DESIGNER/DRAFTER: D. WELLS CHECKED BY: A. AMARONE

LAST SAVED BY: jdeschamps PLOTTED DATE: 5/20/2024

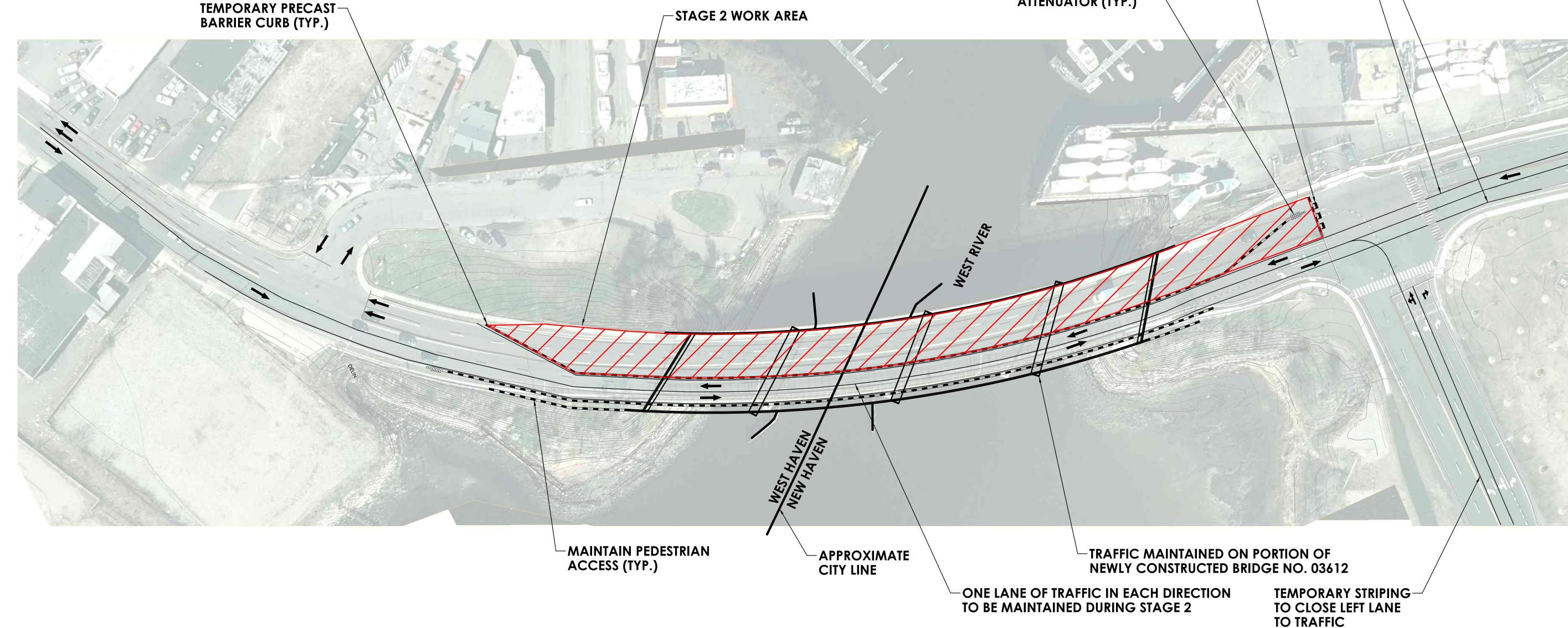
CHECKED BY: A. AMARONE

FILE NAME: c:\hhprod\dms95242\SB_CP_0156_0184_PIM04_MPT Plan Stage 1.dgn

SHIFT NORTHBOUND TRAFFIC TO RIGHT LANE SHIFT SOUTHBOUND TRAFFIC TO LEFT — LANE OF NORTHBOUND TRAFFIC

CONSTRUCTION BARRICADE (TYP.) \neg

TEMPORARY IMPACT—ATTENUATOR (TYP.)



NOTES:

- SIGNALS AT THE KIMBERLY AVE. / ELLA T. GRASSO BLVD AND KIMBERLY AVE. / KIMBERLY AVE. EXT. INTERSECTIONS TO BE ADJUSTED AS NECESSARY.
- THE NAVIGATION CHANNEL WILL BE MAINTAINED FOR MARITIME TRAFFIC THROUGHOUT CONSTRUCTION

LEGEND

= ROAD CLOSURE/WORK ZONE

STATE OF CONNECTICUT DEPARTMENT
OF
TRANSPORTATION

DRAWING TITLE: MAINTENANCE AND PROTECTION OF TRAFFIC PLAN STAGE 2

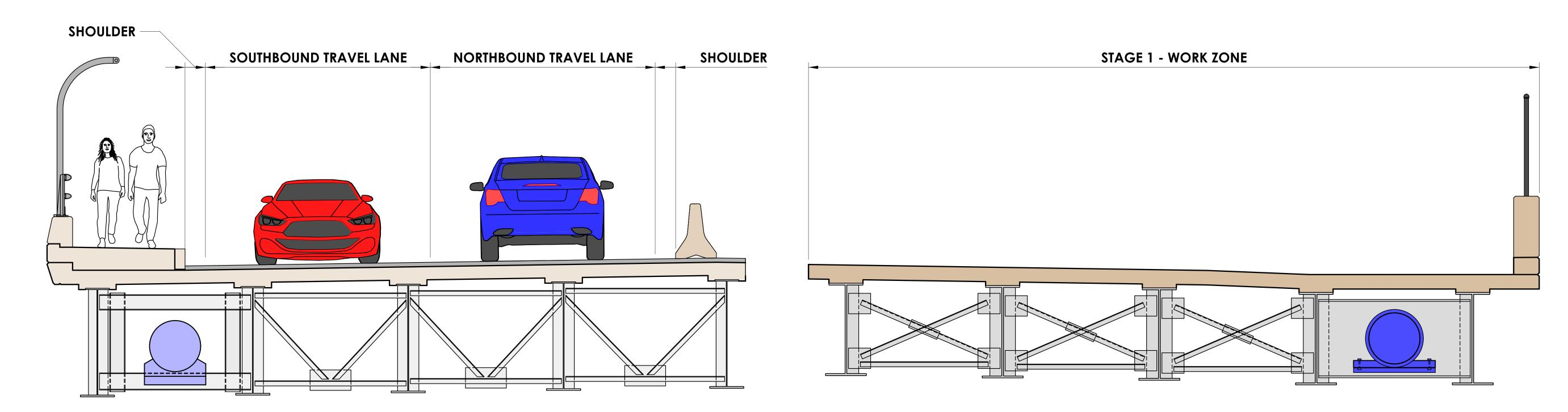
MAINTENANCE AND PROTECTION OF TRAFFIC STAGE 2 PLAN

PROJECT DESCRIPTION: REPLACEMENT OF BRIDGE NO. 03612 - STATE ROUTE 745 (KIMBERLY AVE.) OVER WEST RIVER

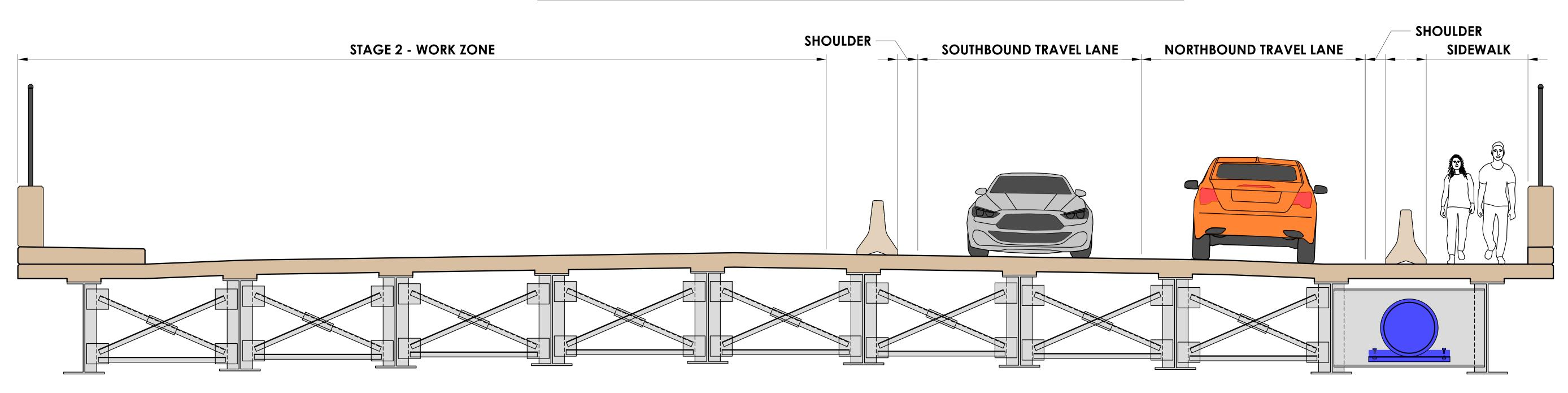
PIM-05

CHECKED BY: A. AMARONE

LAST SAVED BY: aamarone FILE NAME: c:\users\aamarone\hhprod\dms95242\SB_CP_0156_0184_PIM.05_MPT Plan Stage 2.dgn PLOTTED DATE: 5/20/2024



MAINTENANCE AND PROTECTION OF TRAFFIC STAGING PLAN - STAGE 1



MAINTENANCE AND PROTECTION OF TRAFFIC STAGING PLAN - STAGE 2

NOTES:

1. ONLY PARAPET AT EAST SIDEWALK TO BE CONSTRUCTED DURING STAGE 1 TO ALLOW 2 TWO LANES OF TRAFFIC DURING STAGE 2. THE REST OF SIDEWALK WILL BE COMPLETED AFTER STAGE 2 IS COMPLETE.

OF TRANSPORTATION

PROJECT DESCRIPTION: REPLACEMENT OF BRIDGE NO. 03612 - STATE ROUTE 745 (KIMBERLY AVE.) OVER WEST RIVER DRAWING TITLE: MAINTENACE AND PROTECTION OF TRAFFIC STAGING SECTIONS

PIM-06

CHECKED BY: A. AMARONE LAST SAVED BY: aamarone FILE NAME: c:\users\aamarone\hhprod\dms95242\SB_CP_0156_0184_PIM.06_MPT Stage Construction Section.dgn PLOTTED DATE: 5/20/2024