Connecticut Department of Transportation



Public Informational Meeting Project Number 82-316

Reconfiguration of the Route 17 On-Ramp onto Route 9 North

City of Middletown

Date: 07/26/2016

CT DOT Representatives

Timothy Wilson, P.E.

Manager of Highway Design

William Britnell, P.E.

Transportation Principal Engineer

Matthew Vail, P.E.

Project Manager

Erik Jarboe, P.E.

Project Engineer

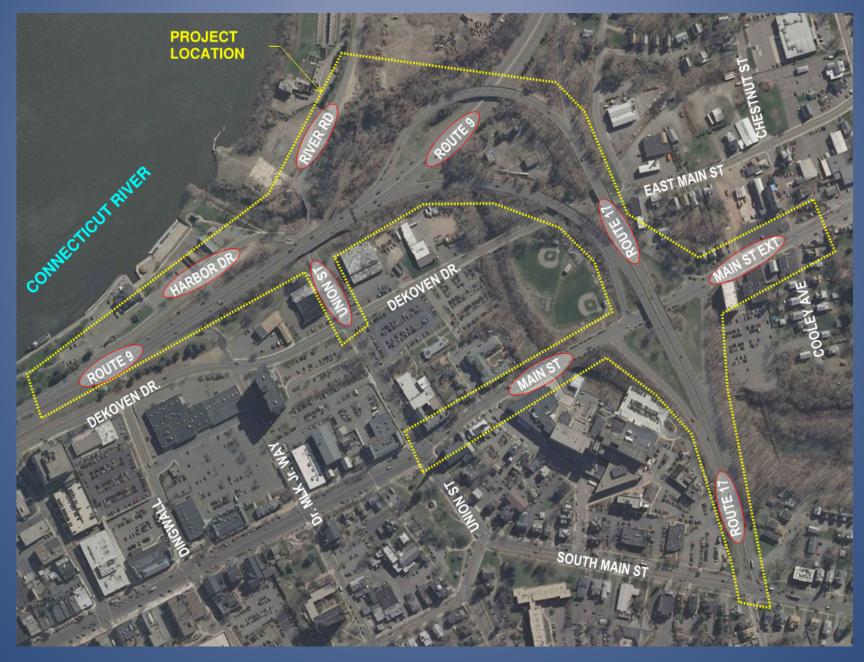
Manny Pires

Project Designer

LOCATION



LOCATION



PURPOSE

To address the safety concerns at the Route 17 on-ramp onto Route 9 north.

PROBLEM(S)

- The existing roadway geometry and traffic condition do not meet driver's expectancy
- Classified as No. 2 on the Department's 2012
 Suggested List of Surveillance Study Site (SLOSSS) i.e. the 2nd highest frequency crash locations within the State
- 334 crashes reported at the site including 71 injuries,
 where rear-end accounted for 95% (from 2012 -2014)



View when approaching stop sign



CRASH EXPERIENCE



CRASH EXPERIENCE



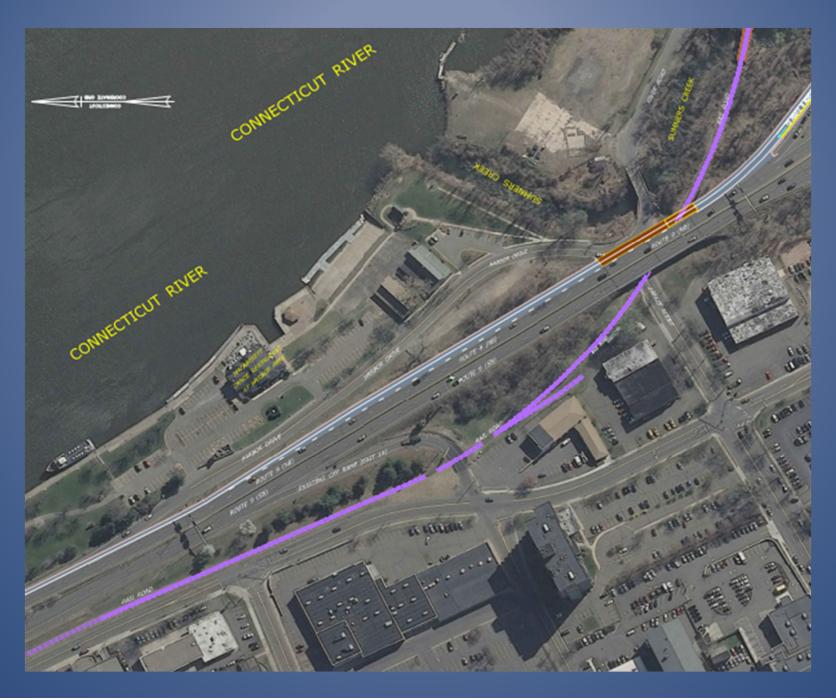
CRASH EXPERIENCE




- Total of 334 Accidents from Jan. 2012 to Dec. 2014 (3 year period).
- 95% of these accidents were rear-end crashes.
- This ramp has been classified as number two on the Department's statewide list of high frequency crash locations.

- Remove stop sign & improve the on-ramp's geometry
- Provide an adequate length of acceleration lane (widening/new bridge)
- Relocation of intersection of Union Street, Harbor Drive, and River Road
- Close the existing on-ramp onto Route 9 from Harbor Drive
- Intersections Improvements on Main Street:
 - ❖ Replacement of the existing intersections at Route 17 and Main Street/Extension interchange with a teardrop type roundabout
 - Widening of the Route 17 north off-ramp onto Main Street Ext.
 - Installation of a traffic signal at the intersection of Main Street Extension and Cooley Ave.
 - Milling and paving of a section of Main Street and Main Street
 Extension (from Crescent Street to Cooley Ave.)
 - Construction of new sidewalks and sidewalk ramps

- Remove stop sign & improve the on-ramp's geometry
- Provide an adequate length of acceleration lane (widening/new bridge)
- Relocation of intersection of Union Street, Harbor Drive, and River Road
- Close the existing on-ramp onto Route 9 from Harbor Drive
- Intersections Improvements on Main Street:
 - Replacement of the existing intersections at the Route 17 and Main Street/Extension interchange with a teardrop roundabout
 - Widening of the Route 17 north off-ramp onto Main Street Ext.
 - Installation of a traffic signal at the intersection of Main Street Extension and Cooley Ave.
 - Milling and paving of a section of Main Street and Main Street Extension (from Crescent Street to Cooley Ave.)
 - Construction of new sidewalks and sidewalk ramps



- Remove stop sign & improve the on-ramp's geometry
- Provide an adequate length of acceleration lane (widening/new bridge)
- Relocation of intersection of Union Street, Harbor Drive, and River Road
- Close the existing on-ramp onto Route 9 from Harbor Drive
- Intersections Improvements on Main Street:
 - Replacement of the existing intersections at the Route 17 and Main Street/Extension interchange with a teardrop roundabout
 - ❖ Widening of the Route 17 north off-ramp onto Main Street Ext.
 - Installation of a traffic signal at the intersection of Main Street Extension and Cooley Ave.
 - Milling and paving of a section of Main Street and Main Street Extension (from Crescent Street to Cooley Ave.)
 - Construction of new sidewalks and sidewalk ramps



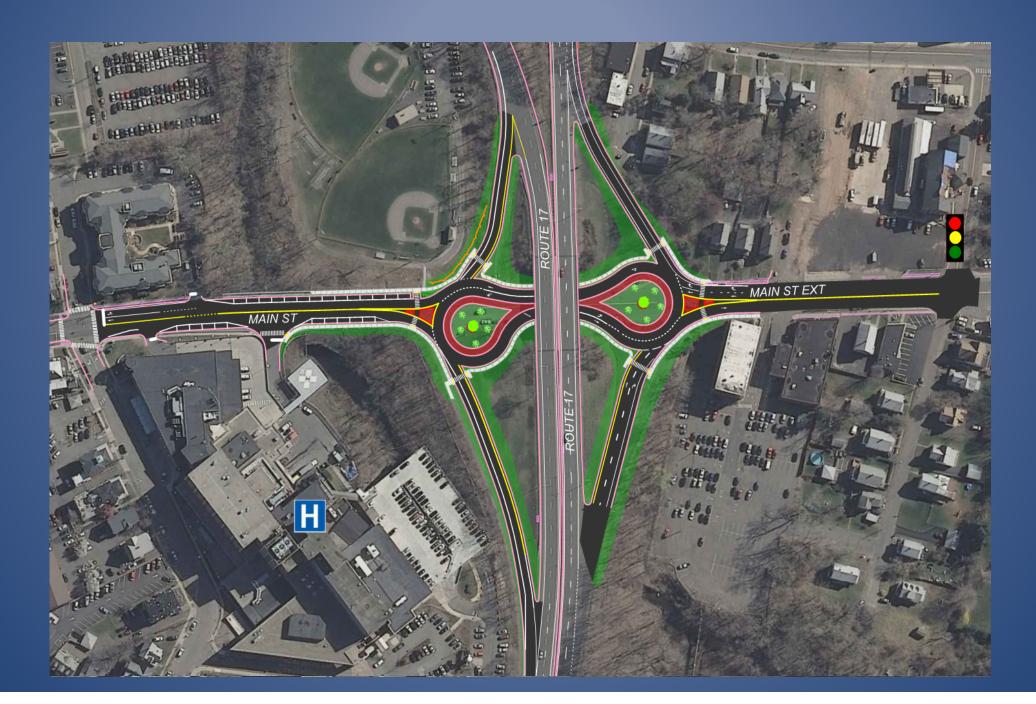
- Remove stop sign & improve the on-ramp's geometry
- Provide an adequate length of acceleration lane (widening/new bridge)
- Relocation of intersection of Union Street, Harbor Drive, and River Road
- Close the existing on-ramp onto Route 9 from Harbor Drive
- Intersections Improvements on Main Street:
 - Replacement of the existing intersections at the Route 17 and Main Street/Extension interchange with a teardrop roundabout
 - Widening of the Route 17 north off-ramp onto Main Street Ext.
 - Installation of a traffic signal at the intersection of Main Street Extension and Cooley Ave.
 - Milling and paving of a section of Main Street and Main Street Extension (from Crescent Street to Cooley Ave.)
 - Construction of new sidewalks and sidewalk ramps



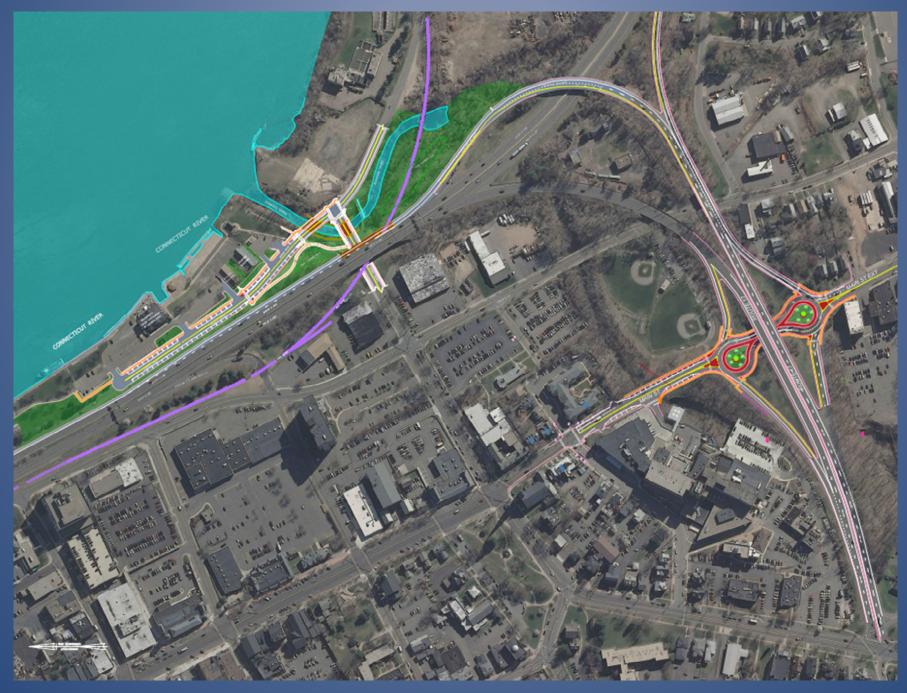
- Remove stop sign & improve the on-ramp's geometry
- Provide an adequate length of acceleration lane (widening/new bridge)
- Relocation of intersection of Union Street, Harbor Drive, and River Road
- Close the existing on-ramp onto Route 9 from Harbor Drive
- Intersections Improvements on Main Street:
 - Replacement of the existing intersections at the Route 17 and Main Street/Extension interchange with a teardrop roundabout
 - Widening of the Route 17 north off-ramp onto Main Street Ext.
 - Installation of a traffic signal at the intersection of Main Street Extension and Cooley Ave.
 - Milling and paving of a section of Main Street and Main Street Extension (from Crescent Street to Cooley Ave.)
 - Construction of new sidewalks and sidewalk ramps



- Remove stop sign & improve the on-ramp's geometry
- Provide an adequate length of acceleration lane (widening/new bridge)
- Relocation of intersection of Union Street, Harbor Drive, and River Road
- Close the existing on-ramp onto Route 9 from Harbor Drive
- Intersections Improvements on Main Street:
 - Replacement of the existing intersections at the Route 17 and Main Street/Extension interchange with a teardrop roundabout
 - Widening of the Route 17 north off-ramp onto Main Street Ext.
 - Installation of a traffic signal at the intersection of Main Street Extension and Cooley Ave.
 - Milling and paving of a section of Main Street and Main Street Extension (from Crescent Street to Cooley Ave.)
 - Construction of new sidewalks and sidewalk ramps



OVERALL PLAN OF WORK



CONSTRUCTION CONSIDERATIONS

Property Impacts

- Majority of work within State Right of Way
- Acquisitions required along Riverfront Property
- Minor impacts at Route 17 and Main Street Extension

Maintaining Traffic

- Possible detours
- Alternating one-way traffic
- Access to private properties and businesses maintained at all times

CONSTRUCTION CONSIDERATIONS

Current Schedule

Design Completion Construction

December 2018 Spring of 2019

Project Cost

Estimated Construction Cost: \$35,000,000.00

Funding

20% State 80% Federal