

Overview

Location: Stafford, Somers and Ellington

Description: 7,170 total acres. Open to small game, waterfowl, fall/spring turkey and deer hunting.

Please see the CT Hunting Guide for more information.

Note: This map depicts an approximation of property boundaries. Please obey all postings.

Symbols:

Approximate Boundary

500ft Firearms

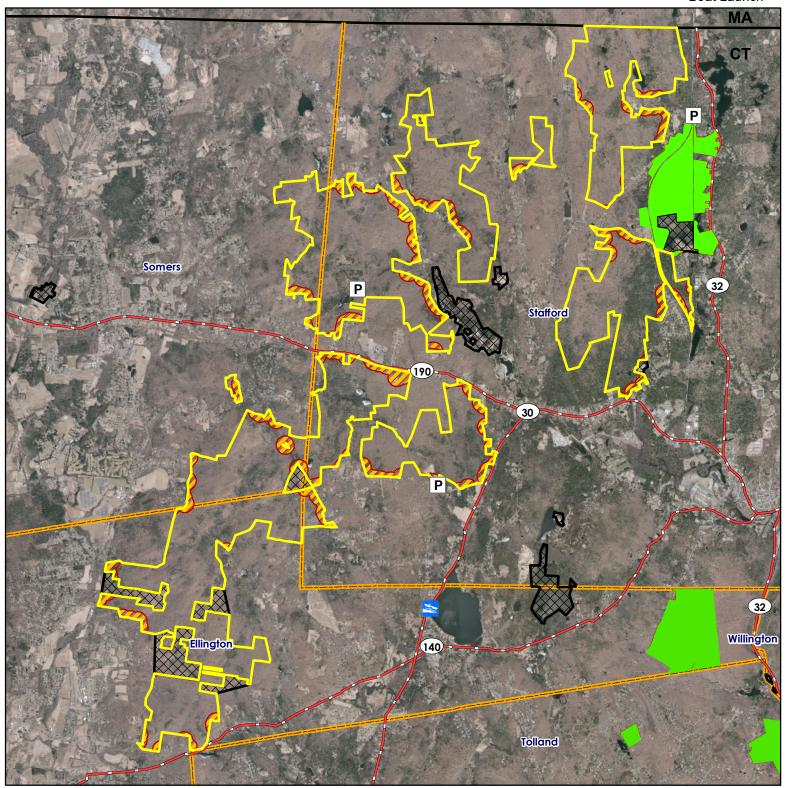
Restriction Zones

Closed to Hunting

Other areas open to hunting, please see other maps for details.

Parking Area

Trailered **Boat Launch**





Stafford



Description: 7,078 total acres. Some sections adjacent to Ellithorpe Flood Control Area. Open to small game,

waterfowl, fall/spring turkey and deer hunting. Please see the CT Hunting Guide for more information.

Note: This map depicts an approximation of property boundaries. Please obey all postings.

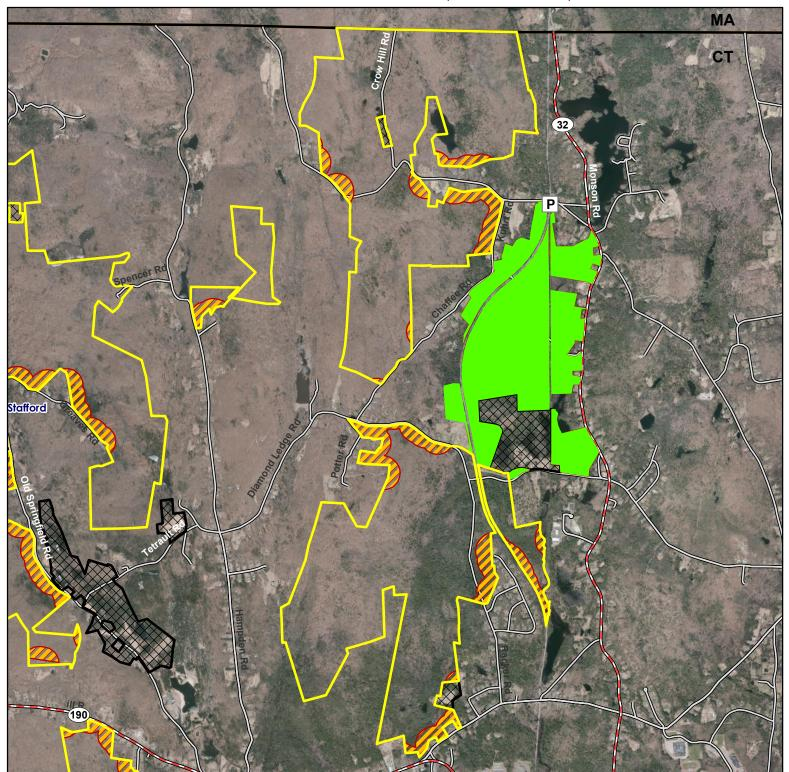
Symbols:

Approximate /// Boundary

500ft Firearms Restriction Zones

Closed to Hunting Ellithorpe Flood Control Area, please see other maps for details.

Parking





Somers



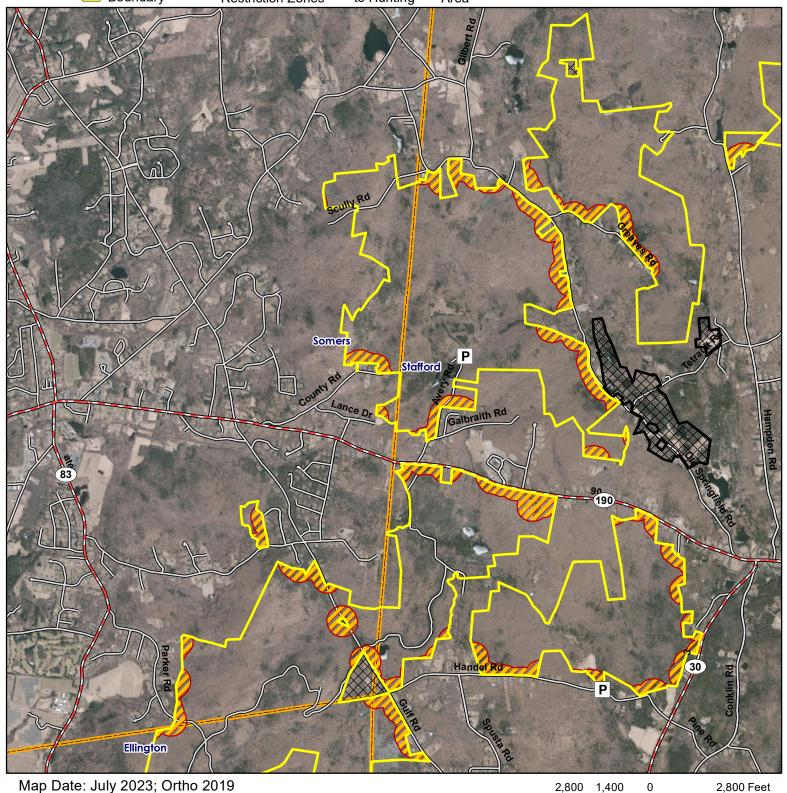
Location: Somers, Stafford and Ellington

Description: 7,078 total acres. Open to small game, waterfowl, fall/spring turkey and deer hunting. Please see CT Hunting Guide for

Access: Parking area off Country Road/Avery Road. From Route 190 take Galbraith Road and turn left on the first dirt road through the open gate to parking area.

Note: This map depicts an approximation of property boundaries. Please obey all postings.

Closed to Hunting Parking Area Approximate /// 500ft Firearms Restriction Zones Symbols:



2,800





Ellington

Location: Ellington, Stafford and Somers

Description: 7,078 total acres. Open to small game, waterfowl, fall and spring turkey and deer hunting. Please

see CT Hunting Guide for more information.

Note: This map depicts an approximation of property boundaries. Please obey all postings.

Symbols:

Approximate Boundary

