

Overview (map 1 of 5)



Location: Salem, East Lyme, Lyme, and Old Lyme

**Description:** 4,937 total acres. The areas outlined in yellow are open to all forms of hunting. Please note the Archery Only Areas outlined in green, no firearms hunting allowed in those areas.

**Note:** This map depicts an approximation of property boundaries. Please obey all postings.

Symbols:

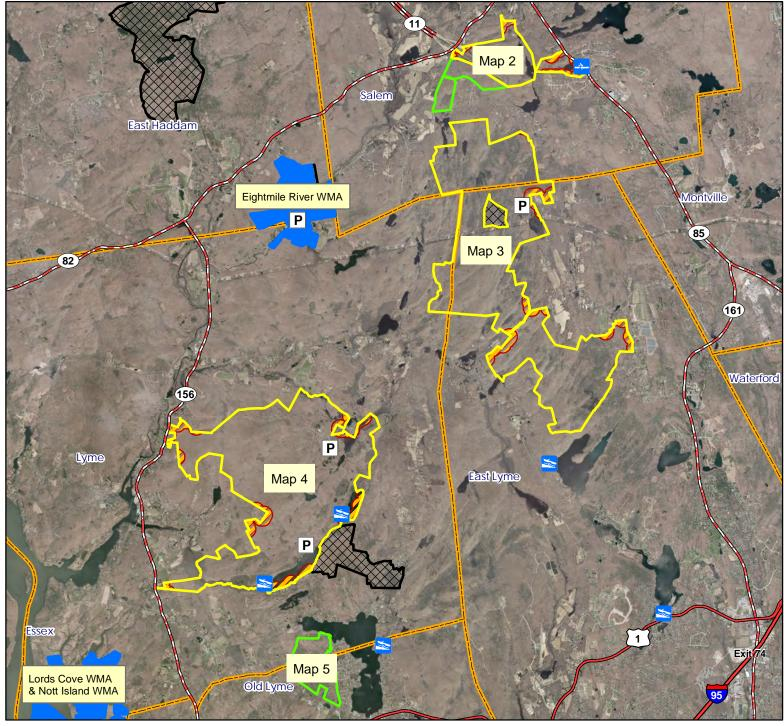
Approximate Only Archery Soundary Only 500ft Firearms Restriction Zones

Closed to Hunting

Parking Area

Trailered
Boat Launch





Map Date: September 2023; Ortho 2019



### map 2 of 5



Location: Salem

Description: 769 acres. The areas outlined in yellow are open to all forms of hunting. Please note the Archery Only

Areas outlined in green, no firearms hunting allowed in those areas. Access: No parking on old Route 11 corridor. Access from town roads.

Note: This map depicts an approximation of property boundaries. Please obey all postings.

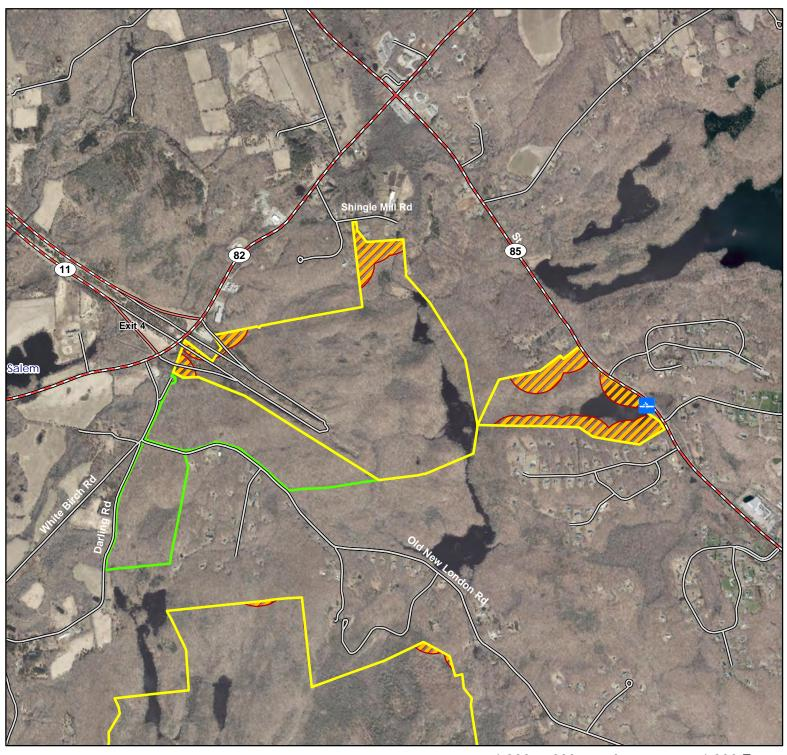
Symbols:

Approximate Boundary

Archery Only 500ft Firearms
Restriction Zones

4

Car Top Boat Launch



Map Date: September 2023; Ortho 2019



### map 3 of 5



Location: Salem, East Lyme and Lyme

Description: 2,192 acres. The areas outlined in yellow are open to all forms of hunting. Please note the Archery Only

Areas outlined in green in Salem, no firearms hunting allowed in those areas.

Access: Parking lot off of Holmes Road.

Note: This map depicts an approximation of property boundaries. Please obey all postings.

500ft Firearms Archery Approximate P Parking Area Closed to Hunting Symbols: **Restriction Zones** Boundary Only Salem Montville Lyme East Lyme 3,250 1,625 3,250 Feet Map Date: September 2023; Ortho 2019



#### Tanney Hill Block map 4 of 5

Location: Lyme

Description: 2,111 acres. This area outlined in yellow is open to all forms of hunting.

Access: Parking lots on Keeny Road

Note: This map depicts an approximation of property boundaries. Please obey all postings.

Symbols:

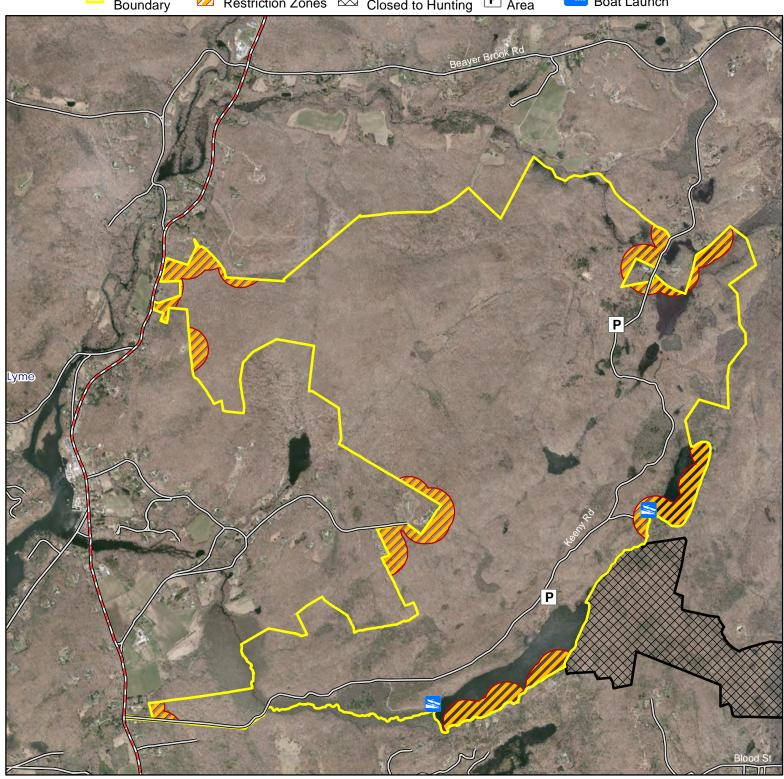
Approximate Boundary

500ft Firearms
Restriction Zones

Beckett Hill SP
Closed to Hunting

Parking Area

Trailered Boat Launch



Map Date: September 2023; Ortho 2019

2,400

1,200

0

2,400 Feet



Rogers Lake Block (map 5 of 5)

Location: Lyme and Old Lyme

Description: 186 acres. This section is an Archery Only Area, no firearms hunting allowed.

Access: Street side parking on Town Woods Road

**Note:** This map depicts an approximation of property boundaries. Please obey all postings.

Symbols: Archery Only

