French River Water Quality Investigation and Watershed Based Plan

EASTERN CONNECTICUT CONSERVATION DISTRICT


SEPTEMBER 25, 2017

French River Watershed Based Plan

- Funded in part by an EPA clean water act §319 nonpoint source grant through the CT DEEP (60% of project costs).
- In cooperation with the Town of Thompson and The Last Green Valley Volunteer Water Quality Monitoring Program.



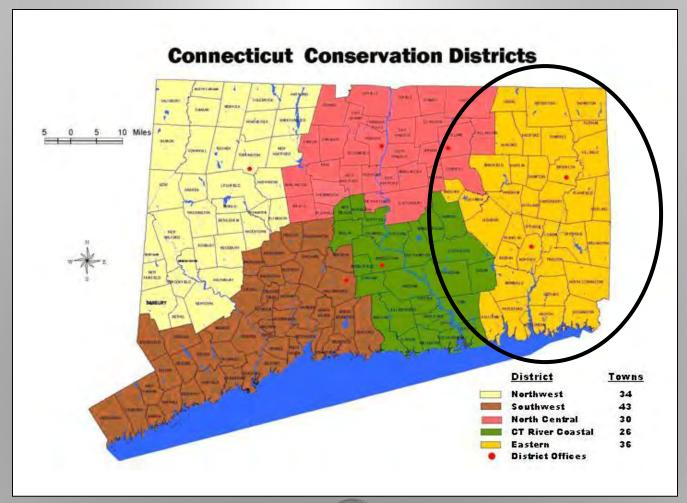




The Eastern Connecticut Conservation District, Inc.

A Not-For-Profit Natural Resource Conservation Organization

Connecticut's Five Conservation Districts



(

Primary Activities:

- 1. Conduct projects, watershed management investigations and test new conservation methods.
- 2. Present workshops on natural resource topics.
- 3. Assist town land use commissions with environmental reviews of development plans.
- 4. Work with local citizens and towns to raise awareness of natural resource concerns.





- Part 1 Why is a WBP needed?
- Part 2 What is a watershed-based plan?
- Part 3 The water quality improvement project

Part 1 -Why is a Watershed Plan

Needed for the French River?



o Clean Water Act (1972)

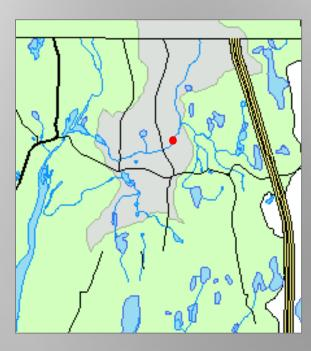
UNITED STA

ENTAL PROT

- Establish water quality standards.
- Classify as:
 - Drinkable
 - Fishable
 - Swimmable
- Assess State waters (305b report).
- Prepare a list of waters not meeting designated uses (303d list).

CT DEEP Ambient Water Quality Monitoring Program 2010

CT DEEP Site 6134 – upstream of Labby Road



Data: 2010 from (Station 6134) from CT DEEP targeted sampling efforts, 2012 TMDL Cycle

Single sample *E. coli* (colonies/100 mL) data from all monitoring stations on Long Branch Brook with annual geometric means calculated by station (notes located at the end of the table)

Station Name	Station Location	Date	Results	Wet/Dry	Geomean
6134	Labbey Road crossing	6/14/2010	130	wet	
6134	Labbey Road crossing	6/23/2010	120	wet	
6134	Labbey Road crossing	6/28/2010	112 [†]	dry	
6134	Labbey Road crossing	7/8/2010	74	dry	
6134	Labbey Road crossing	7/13/2010	104 [†]	dry	
6134	Labbey Road crossing	7/22/2010	215 [†]	dry	143*
6134	Labbey Road crossing	7/29/2010	510	wet	(0%)
6134	Labbey Road crossing	8/5/2010	1000* (59%)	wet	
6134	Labbey Road crossing	8/11/2010	75	dry	
6134	Labbey Road crossing	8/19/2010	92 [†]	dry	
6134	Labbey Road crossing	9/15/2010	52	dry	

Shaded cells indicate an exceedance of water quality criteria

Average of two duplicate samples

*Indicates single sample and geometric mean values used to calculate the percent reduction

CT Water Quality Standards

2011 Connecticut Water Quality Standards

APPENDIX B: WATER QUALITY CRITERIA FOR BACTERIAL INDICATORS OF SANITARY QUALITY SEE ALSO STANDARDS # 23 AND 25

CLASS	INDICATOR	CRITERIA
AA	Total coliform	Monthly Moving Average less than 100/100ml Single Sample Maximum 500/100ml
A		
AA, A, B	Escherichia coli	Geometric Mean less than 126/100ml Single Sample Maximum 235/100ml
AA, A, B	Escherichia coli	Geometric Mean less than 126/100ml Single Sample Maximum 410/100ml
AA, A, B	Escherichia coli	Geometric Mean less than 126/100ml Single Sample Maximum 576/100ml
		Single Sample Maximum 576/100m
SA	Fecal coliform	Geometric Mean less than 14/100ml 90% of Samples less than 31/100ml
SB	Fecal coliform	Geometric Mean less than 88/100ml 90% of Samples less than 260/100ml
SA, SB	Enterococci	Geometric Mean less than 35/100ml Single Sample Maximum 104/100ml
SA, SB	Enterococci	Geometric Mean less than 35/100ml Single Sample Maximum 500/100ml
	AA A AA, A, B AA, A, B AA, A, B SA SB	AATotal coliformAAA. A. BEscherichia coliAA. A. BEscherichia coliAA. A. BEscherichia coliAA. A. BFecal coliformSAFecal coliformSBFecal coliformSA, SBEnterococci

	1.					
	20	10 St	tate of C	Connecticut		
0	luteg	rated	Water (Quality Rep	ort	
Waterbody Na	me French River-01			Waterbody Segment ID	CT3300-00_01	
			f West Thompson Flood Control da ekley Hill Road crossing), Thompso		4.61 Miles	
Impaired Designat	ted Use Cause Escherichia coli		Potential Source Source Unknown		Category	5

2014 State of Connecticut Integrated Water Quality Report


Waterbody Segment ID	Waterbody Name	Location	Miles	Aquatic Life	Recreation
		Mouth at INLET to Langers Pond (part of French River segment 2) parallel to Wilsonville Road, US to			
	Long Branch Brook (Thompson)-	confluence with Knowlton Brook, US of Labby Road			
CT3300-02_01	01	crossing, Thompson.	0.96	Not Assessed	Not Supporting



Water Quality Study



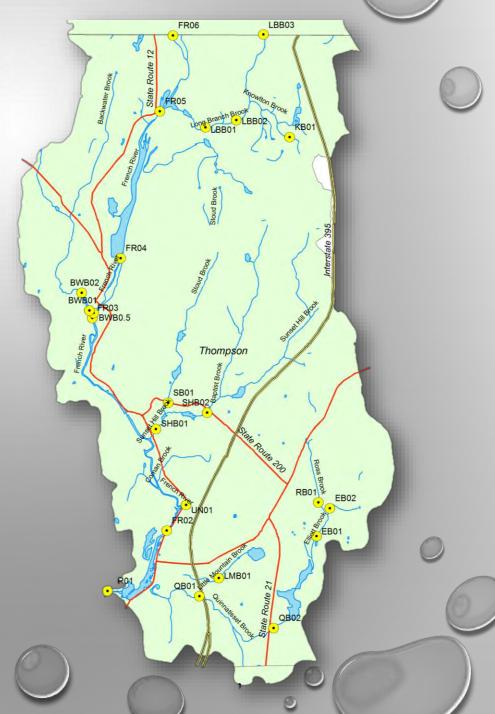




Coliform Images Courtesy of Alisa Phillips-Griggs - FRWA

Sampling Sifes





Sampling Sites

Stream Name	Site #	Latitude	Longitude	Location
French River	FR01	41.943292	-71.897819	500 ft US of Quinebaug River confluence
French River	FR02	41.952033	-71.886097	RT 12 at pull-over north of Riverside Pizza
French River	FR03	41.983142	-71.900250	N end of Riverside Park 100 ft DS of foot bridge
				North Grosvenordale Pond outlet - begin impaired
French River	FR04	41.991856	-71.894589	segment
French River	FR05	42.013231	-71.886617	Langers Pond – US Wilsonville Road
French River	FR06	42.024269	-71.883911	MA/CT state line - off Perryville Rd
Long Branch Brook	LBB01	42.010817	-71.877747	US Wagher Road
Long Branch Brook	LBB02	42.011836	-71.871667	US Labby Road
Long Branch Brook	LBB03	42.024311	-71.866200	MA/CT state line - off Labby Rd
Knowlton Brook	KB01	42.009269	-71.861267	DS Wilsonville Road
Backwater Brook	BWB0.5	41.983897	-71.899989	end of box culvert at French River canal
Backwater Brook	BWB01	41.984258	-71.900814	US Main Street at School St
Backwater Brook	BWB02	41.986861	-71.902283	off end of Floral Ave
Sunset Hill Brook	SHB01	41.966858	-71.888022	DS of Klondike Ave
Sunset Hill Brook	SHB02	41.969183	-71.877956	DS Thompson Hill Road (RT 200)
Stoud Brook	SB01	41.970656	-71.885594	US Thompson Hill Road (RT 200)
unnamed brook Marianapolis	UN01	41.955744	-71.882292	US RT 12 just south of RT 395 S on-ramp
Little Mountain Brook	LMB01	41.945006	-71.876000	DS Robbins Road
Quinatissett Brook	QB01	41.942406	-71.879853	US Ballard Road
Quinatissett Brook	QB02	41.937647	-71.865400	US RT 21 at Quinatissett Golf Course
Elliott Brook	EB01	41.950992	-71.856833	DS Chase Road
Elliott Brook	EB02	41.955036	-71.854150	DS Quaddick Road
Ross Brook	RB01	41.955903	-71.856375	DS Quaddick Road

Sampling Results

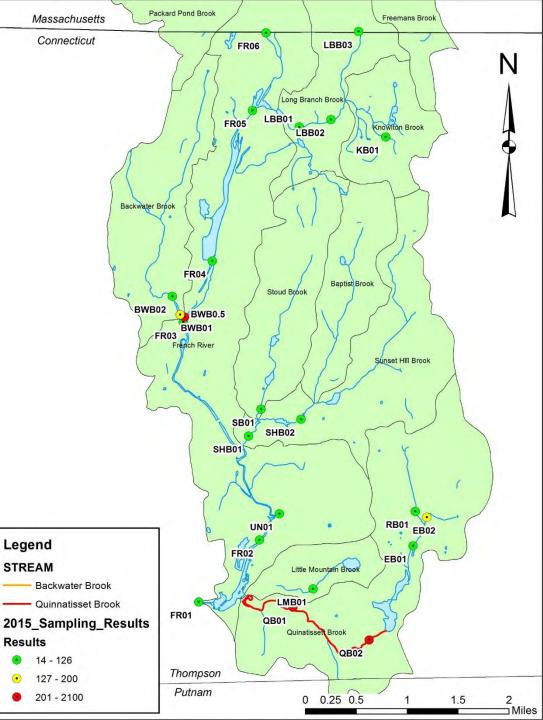
Site	6/9/15	6/16/15	6/23/15	6/30/15	7/7/15	7/14/15	7/21/15	7/28/15	Geomean
FR01	20	420	140	85	41	31	86	86	74
FR02	75	63	110	110	110	52	170	120	101
FR03	130	51	200	31	20	31	74	75	47
FR04	<10	10	73	<10	<10	<10	20	<10	14
FR05	41	230	63	20	31	63	63	75	57
FR06	75	300	74	52	52	150	52	96	87
LBB01	20	560	110	10	<10	84	20	10	36
LBB02	20	360	160	85	74	31	<10	41	56
LBB03	<10	280	170	63	20	98	52	63	61
KB01	84	880	98	85	31	63	20	110	83
SHB01	96	320	53	31 (98	160	1400	320	124
SHB02	10	63	41	41	<10	20	31	<10	22
SB01	41	98	63	31	31	10	75	41	33
BWB0.5*								820	
BWB01	86	200	130	110	340	110	84	85	135
RMR05	20	/3	41	110	<10	<10	41	41	32
UN01	10	150	120	41	10	73	20	31	37
LMB01	41	230	84	63	41	270	52	830	96
QB01	160	410	330	220	110	370	790	1100	338
QB02**						2100	280	170	361
KBU I **						110	120	31	74
EB01**						160	97		125
EB02**						110	300	98	148
Wet/Dry	dry	wet	dry	dry	dry	dry	wet***	dry	dry
Bold text ind		edance of ex	isting water	quality stan	dard.				
* Single sam	ple collecte	ed at Backwat	er Brook cul	vert outfall					

* Single sample collected at Backwater Brook culvert outfall

** Sites added to bracket water quality observations at QB01

***Rain began midway through sampling



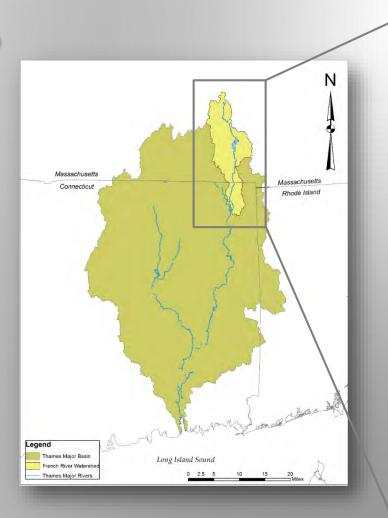


Part 2 – What is a Watershed Plan?

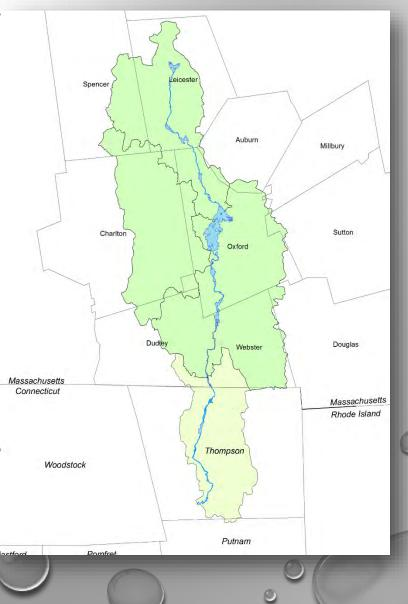
A watershed plan is a blueprint that uses a hydrologically defined approach to:

- Identify water quality problems in a watershed
- Identify pollutant sources, loads and reductions
- Provide management recommendations to improve water quality
- Establish a framework to move forward and evaluate the plan goals, objectives and success.

French River Watershed



French River watershed: 112 square miles Lower French River watershed: 20 square miles



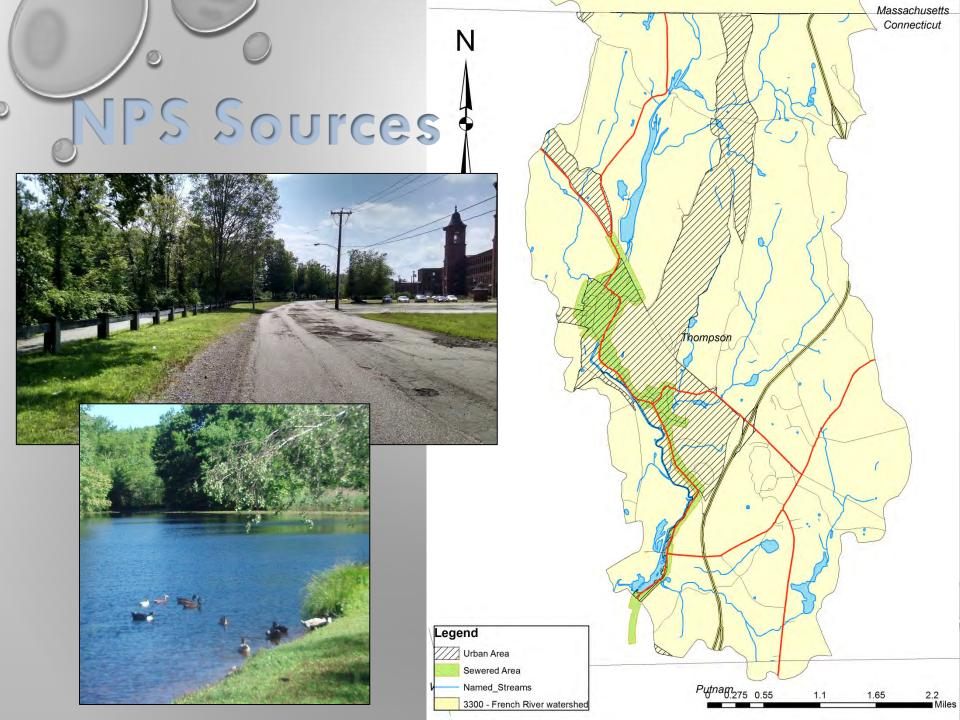
Pollutant Sources



0

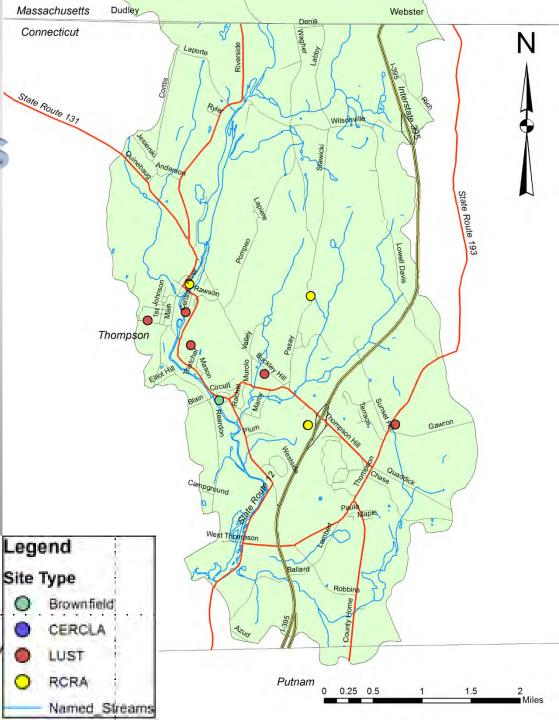
NPS Sources

Possible Source	Location	Pollutant(s)	Receiving Waterbody
Impervious Cover/ Stormwater Runoff/ Outfalls	North Grosvenordale/ Grosvenordale UAs	Sediment, bacteria, fertilizer/herbicides/ pesticides, industrial chemicals, automotive chemicals/metals	French River
Sanitary Sewers	Route 12/Main Street	Bacteria, nutrients, pharmaceuticals, household chemicals	French River
Septic Systems	Marianapolis, Thompson Hill, Quinatissett Golf Club	Bacteria, nutrients, pharmaceuticals, household chemicals	Unnamed stream, Elliott Brook, Quinatissett Brook
Agriculture/ Livestock/ Poultry	Chase Road, County Home Road, Robbins Road, Ballard Road	Bacteria, nutrients, chemical fertilizers, herbicides/pesticides, vehicular chemicals	Ross Brook, Elliott Brook, Quinatissett Brook
Pets	Main Street, River Street, Riverwalk, Riverside Park	Bacteria, nutrients	French River, Backwater Brook
Waterfowl	Duhamel Pond	Bacteria, nutrients	Backwater Brook

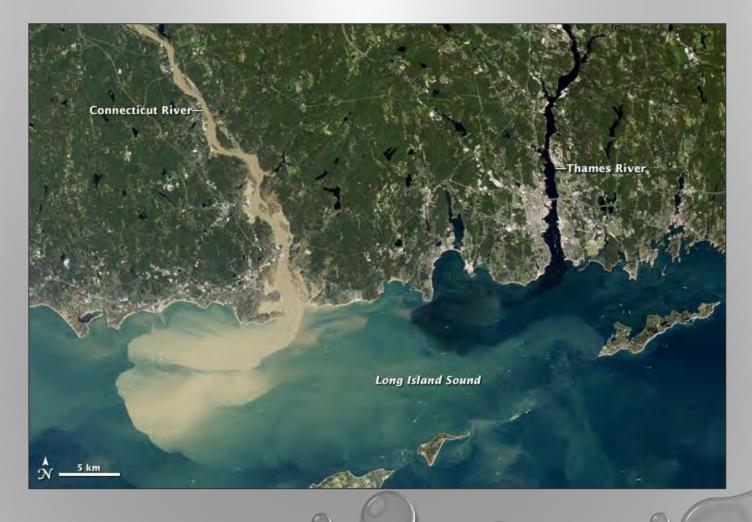


Point Sources

- Stormwater permits (industrial, commercial, construction, MS4)
- AFOs/CAFOs
- Hazardous waste sites
- Brownfields
- Underground storage tanks (UST)
- Winter road maintenance practices
- Land clearing/timber harvests



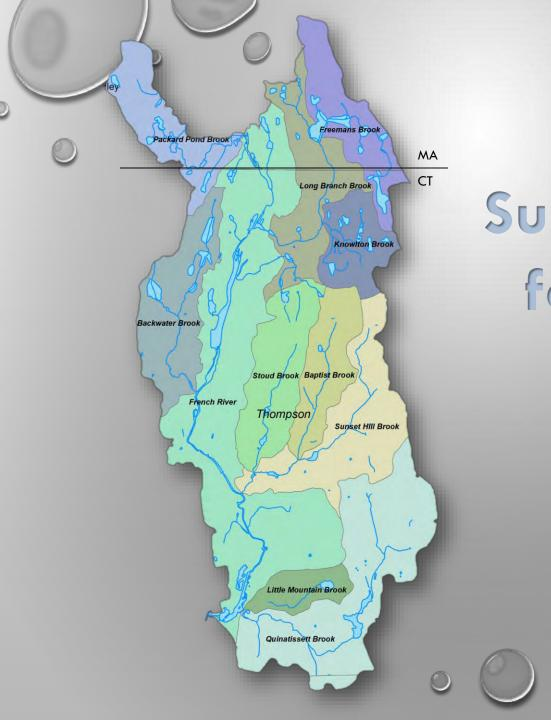
Pollutant Loads



Watershed Treatment Model

- Desktop (excel) program developed by the Center For Watershed Protection (CWP)
- Based on the Simple Method (Schueler, 1987)
- Estimates annual pollutant loads based on:
 - Watershed area
 - Land cover types and % coverage
 - Annual rainfall
 - Runoff coefficients
 - Pollutant concentrations (in mg/l)

- WTM incorporates additional elements into the simple method model, such as:
 - Existing structural and behavioral management practices that may reduce existing pollutant loading,
 - The effects of use of future management practices on pollutant loading, and
 - Effects of future development in the subject watershed on existing loading levels.



Subwatersheds for Modeling

Pollutant Loads by Land Use Type*

NPS Pollutant Sou	Irce	TN (lb/yr)	TP (lb/yr)	TSS (lb/yr)	Fecal Coliform (billion/yr)	Runoff Volume (ac-ft/yr)	TN (% of load)	TP (% of load)	TSS (% of load)	Fecal Coliform (% of load)
LDR (<1du/acre)	3,713	548	86,633	161,157	652	7	10	4	14
MDR (1-4 du/acr	e)	2,384	352	55,628	103,479	419	4	6	3	9
HDR (>4 du/acre	e)	494	73	11,517	21,425	87	1	1	1	2
Multi-family		178	26	4,160	7,739	31	0	0	0	1
Commercial		668	70	13,685	29,010	117	1	1	1	3
Roadway		15,821	1,720	921,760	627,006	2,536	28	31	42	56
Industrial		439	50	16,155	18,179	74	1	1	1	2
Forest		23,762	1,901	950,490	114,059	1,164	42	34	43	10
Rural		1,201	183	26,100	10,179	33	2	3	1	1
Pasture/Hay		2,625	399	57,060	22,253	72	5	7	3	2
Cropland		165	25	3 <i>,</i> 590	1,400	4	0	0	0	0
Open Water		5,492	215	66,511	0 0		10	4	3	0
Land Use Total	1	56,942	5,562	2,213,289	1,115,886	5,189	100	100	100	100
Secondary NPS So	urces									
Septic Systems	1,7	73	295	11,818	5,218	0	53	49	2	37
Stream Channel Erosion	C)	0	703,188	0	0	0	0	98	0
Hobby Farms/ Livestock	1,5	50	306	0	8,740	0	47	51	0	63
Secondary Source Total	· 3.323		602	715,007	13,958	0	100	100	100	100
Load Reductions from Existing Practices	-1,0)84 -	-1,107	63,231	52,016	-42	-	-	-	-
Total All Sources	61,3	349	7,271	2,865,065	1,077,827	5,036	- 11	-	0-(March

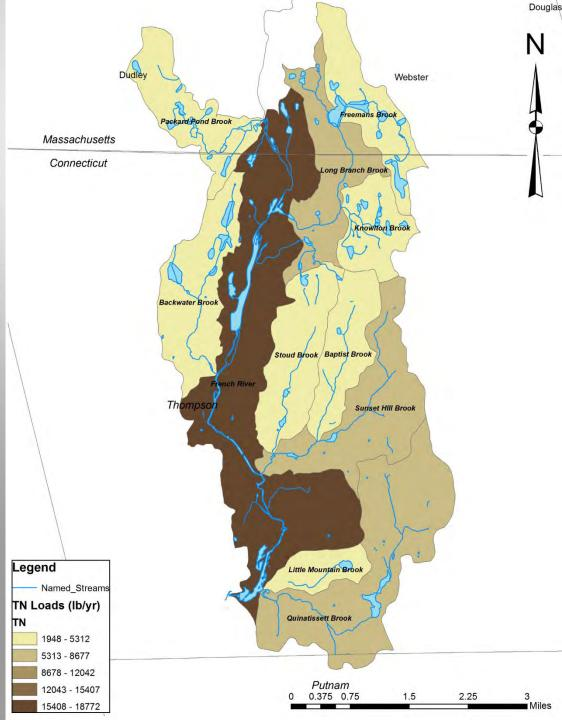
Pollutant Loads by Subwatershed*

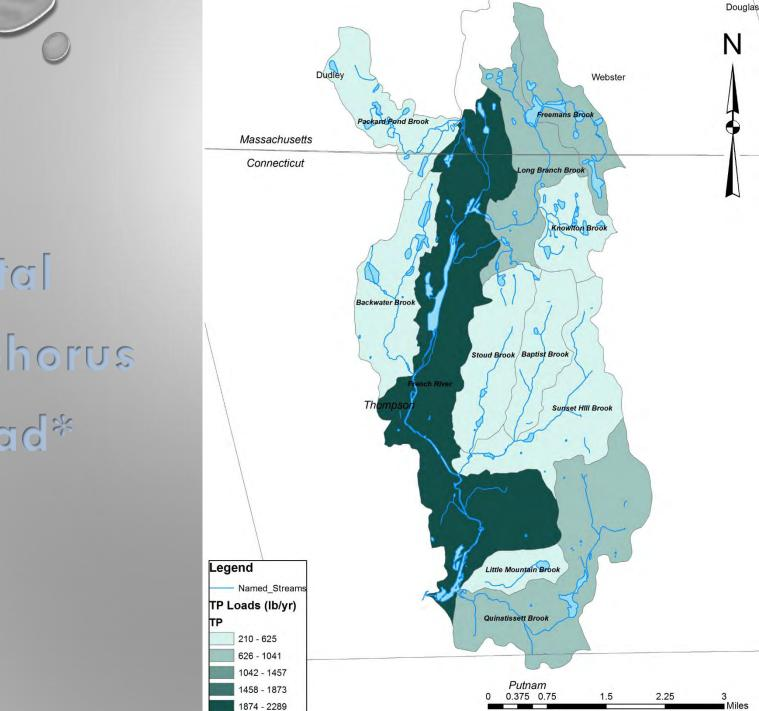
		Existing Poll	utant Loads (lb	Existing Pollutant Yields (lbs/ac/year)				
Local Watershed	TN	ТР	TSS	Fecal Coliform (billion/yr)	TN	ТР	TSS	Fecal Coliform (% of load)
French River (3,519 acres)	18,772	2,289	879,990	377,231	5	1	250	107
Packard Pond Brook*								
(835 acres)	4,586	607	208,601	96,311	5	1	250	115
Long Branch Brook (979 acres)	5,366	670	248,998	105,189	5	1	254	107
Freeman's Brook* (799 acres)*	4,819	661	222,157	123,527	6	1	278	155
Knowlton Brook (575 acres)	2,464	271	129,126	42,103	4	0	225	73
Backwater Brook (1,053 acres)	3,836	395	203,918	57,541	4	0	194	55
Sunset Hill Brook (1,283 acres)	5,353	593	263,755	83,624	4	0	206	65
Baptist Brook (688 acres)	2,465	210	107,846	19,191	4	0	157	28
Stoud Brook (934 acres)	3,070	310	141,018	27,909	3	0	151	30
Little Mountain Brook (340 acres)	1,948	251	92,578	38,673	6	1	272	114
Quinatissett Brook (1,953 acres)	8,668	1,014	367,078	106,530	4	1	188	55
Total (12,958 acres)	61,349	7,271	2,865,065	1,077,827	5	1	221	83

* Watersheds discharge to the French River in Massachusetts

Total Nitrogen Load*

0

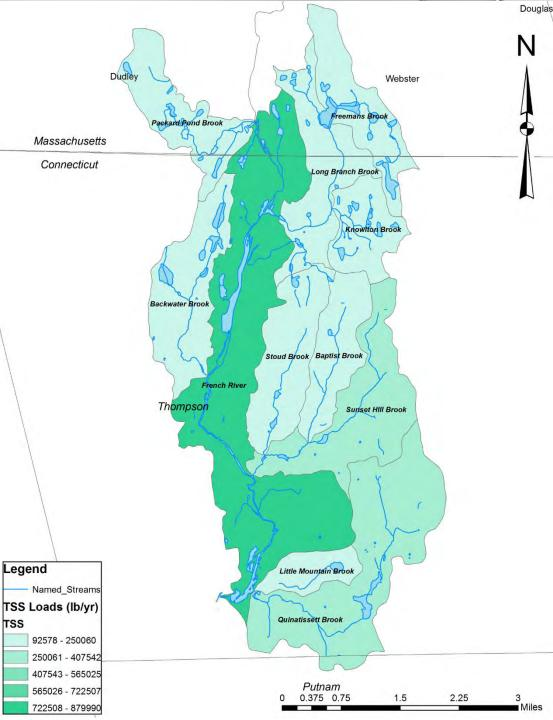




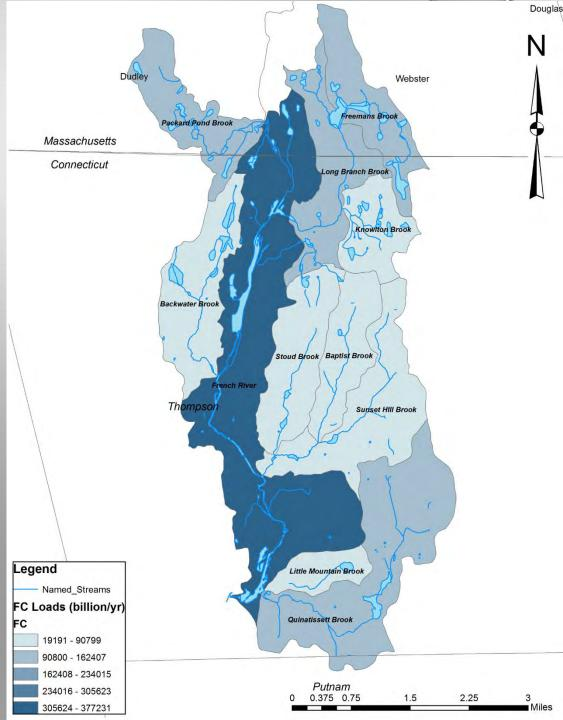
Total Phosphorus Load*

0

Total Suspended Sediment Load*



Fecal Coliform Load







Bacteria Load Reductions

Site	Site Description	Geomean	% Load Reduction Required
FR01	French River 500 ft upstream of Quinebaug River confluence	74	0
FR02	French River at Rt 12 near Riverside Pizza	101	0
FR03	French River at Riverside Park 100 ft downstream of the footbridge	47	0
FR04	French River upstream of outlet at North Grosvenordale Pond	14	0
FR05	French River upstream of Wilsonville Road bridge	57	0
FR06	French River at the CT/MA state line	87	0
LBBO1	Long Branch Brook upstream of Wagher Road	36	0
LBB02	Long Branch Brook upstream of Labby Road	56	0
LBBO3	Long Branch Brook at the CT/MA state line	61	0
KB01	Knowlton Brook downstream of Wilsonville Road	83	0
SHB01	Sunset Hill Brook downstream of Klondike Avenue	124	0
SHB02	Sunset Hill Brook downstream of Thompson Hill Road (RT 200)	22	0
SB01	Stoud Brook upstream of Thompson Hill Road (RT 200)	33	0
BWB0.5*	Backwater Brook culvert outfall at the French River canal	820*	30%
BWB01	Backwater Brook downstream of Phelps Pond outlet	135	7%
BWB02	Backwater Brook upstream of Phelps Pond off Floral Avenue	32	0
UN01	Unnamed stream upstream of Route 12 by I-395 SB on-ramp	37	0
LMB01	Little Mountain Brook downstream of Robbins Road	96	0
QB01	Quinatissett Brook downstream of Ballard Road	338	63 %
QB02**	Quinatissett Brook downstream of Reams Pond outlet	361	65 %
RB01**	Ross Brook downstream of Quaddick Road	74	0
EB01**	Elliott Brook downstream of Quaddick Road	125	0
EB02**	Elliott Brook downstream of Chase Road	148	15%
* Reduction	based on single sample limit (576 cfu/100ml)		
**Only thre	e samples were taken at these sites and do not constitute a reliable sam	ple set.	

• NPS Load Reductions

								Pre-	
Sub-	Existing	Pre-	%	Existing	Pre-	%	Existing	developed	% Reduction
watershed	TN	developed	Reduction	ТР	developed	Reduction	TSS	TSS	TSS
	(lb/year)	TN (lb/year)	TN (lb/year)	(lb/year)	TP (lb/year)	TP (lb/year)	(lb/year)	(lb/year)	(lb/year)
French River									
Local	18,772	10,295	82	2,289	747	206	879,990	468,560	88
Packard Pond									
Brook*	4,586	2,446	87	607	177	242	208,601	111,187	88
Long Branch									
Brook	5,366	2,512	114	670	198	239	248,998	127,784	95
Freeman's									
Brook*	4,819	2,103	129	661	163	306	222,157	104,608	112
Knowlton									
Brook	2,464	1,524	62	271	118	130	129,126	75,451	71
Backwater									
Brook	3,836	2,703	42	395	213	86	203,918	137,393	48
Sunset Hill									
Brook	5,353	3,323	61	593	260	128	263,755	167,636	57
Baptist Brook	2,465	2,020	22	210	146	44	107,846	91,653	18
Stoud Brook	3,070	2,464	25	310	191	63	141,018	122,423	15
Little									0
Mountain									
Brook	1,948	935	108	251	70	257	92,578	44,836	106
Quinatissett									0
Brook	8,668	5,219	66	1,014	400	153	367,078	256,402	43
* Watersheds d	lischarge to	the French Riv	ver in Massach	usetts.	(e)			OF	ashillinger a
% Reduction =									3

Goals, Objectives and Recommended Best Management Practices (BMPs)



Watershed Plan Goals

- Protect water quality in the French River watershed where it is good
- Improve water quality in the impaired stream segments



Watershed Plan Objectives

- Objective 1 Create a team or coalition to implement the watershed plan.
- Objective 2 Raise public awareness of water quality status and threats.
- Objective 3 Promote land-use regulations and practices that are protective of water quality.
- Objective 4 Reduce effective impervious cover in the MS4 Urban Area.
- Objective 5 Protect and preserve high quality tributaries and undeveloped headwater areas from existing pollutant sources and future threats related to new development.
- Objective 6 Improve and protect water quality in the French River and impaired tributaries.
- Objective 7 Promote good housekeeping practices.

Land Use Regulations and Policy Review

- Adopt land-use planning recommendations proposed in plans of conservation and development and open space plan.
- Adopt and/or update farm-friendly land-use regulations
- Review and strengthen existing land-use regulations pertaining to erosion and sediment control and stormwater management.
- Incorporate language to encourage or require the use of Green Infrastructure (GI) and Low Impact Development (LID) practices into site plan design and development.
- Identify and evaluate any existing or perceived institutional barriers to GI and LID.
- Adopt regulatory language necessary to implement MS4 General Permit.

Reduce Effective Impervious Cover in the MS4 Urban Area*

- Identify priority stormwater catchments in urban areas.
- Encourage or require LID/GI practices on new and redeveloped parcels in the urban area.
- Install BMPs on high IC parcels to reduce stormwater runoff and NPS.
- Conduct IC outreach and education.
- * See slide 21 for the Thompson MS4 urban area.

Brotect and Preserve High Quality Tributaries and Undeveloped Headwater Areas

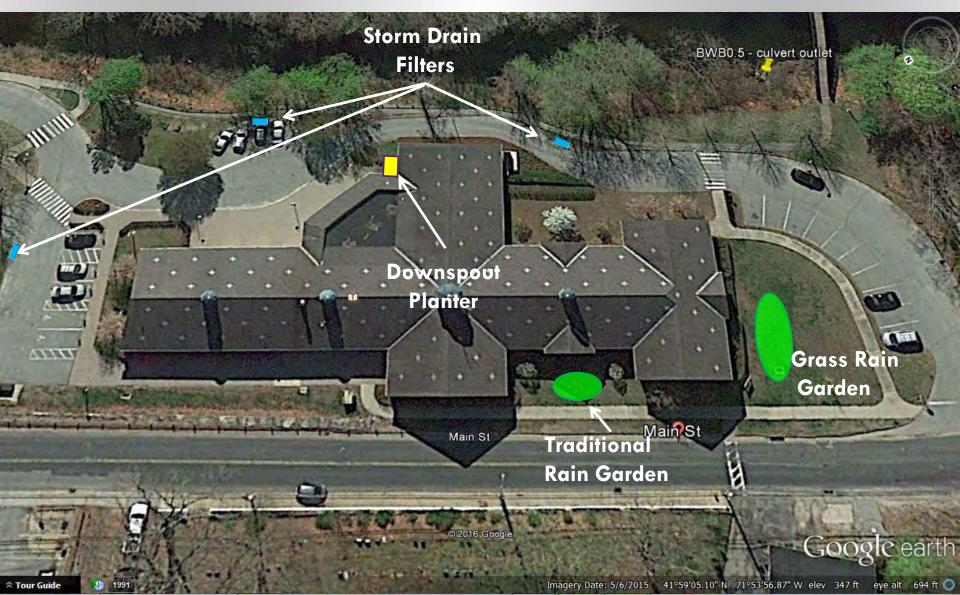
- Support recommendations in the plan of conservation and development and the conservation and open space plan.
- Promote the use of regulatory and non-regulatory tools to preserve open space.
- Provide regulatory protections for vegetated riparian zones.
- Promote the use of lid to reduce stormwater runoff and improve water quality.
- Encourage the use of forestry BMPs to protect stream crossings and prevent soil erosion
- Conduct outreach to promote the benefits of open space.

Improve and Protect Water Quality in the French River and Impaired Tributaries

- Conduct water quality monitoring.
- Conduct water quality improvement projects.
- Implement MS4 SWMP.
- Reduce pet and nuisance waterfowl waste.
- Restore impacted riparian areas to the best extent practicable.
- Conduct NPS education and outreach campaigns.

Part 3 -Thompson Public Library Stormwater Improvement Project

OThompson Public Library Water Quality Improvement Project O







PERENNIAL RAIN GARDEN



DOWNSPOUT PLANTER



 \bigcirc

STORMDRAIN FILTERS



 \bigcirc

TREE FILTER



Next Steps



- 1. Identify and reach out to prospective watershed management team members.
- 2. Identify a meeting space, establish a meeting schedule.
- 3. Review watershed management plan.
- 4. Identify and prioritize short, medium and longterm goals.
- 5. Select one or two short term implementation projects.



Judy Rondeau

Natural Resource Specialist

Eastern Connecticut Conservation District 139 Wolf Den Road Brooklyn, CT 06234 860.774.9600 x 13

judy.rondeau@comcast.net