



Connecticut Department of Energy and Environmental Protection License*

Structures, Dredging & Fill and Tidal Wetlands Permit

Licensee(s): The Connecticut Light and Power Company d/b/a Eversource Energy Licensee Address(s): 107 Selden Street Berlin, CT 06037 License Number(s): 202304621-SDFTW Municipality: Norwalk Project Description: Relocation of twin 115kV transmission lines from monopoles and catenaries on the Norwalk Walk Bridge into two parallel conduits beneath the Norwalk River Project Address/Location: 90 Water St. under Norwalk River to CT-136 & Goldstein Place Intersection Waters: Norwalk River Authorizing CT Statute(s) CGS Section 22a-359 to 363g; CGS Section 22a-28 to 35; CGS and/or Federal Law: Section 22a-90 to 112 Applicable Regulations of CT State Agencies: 22a-30-1 to 17 CT State Agencies: Agency Contact: Land & Water Resources Division, Bureau of Water Protection & Land Reuse, 860-424-3019 License Expiration: Five (5) years from the date of issuance of this license. Project Site Plan Set: Line 1028 & 1146 Darien-Fitch and Sono-Sherwood 115-kV Underground Transmission Line for Eversource Energy. Sheets 1- 8 prepared by Power Engineers for Eversource. Sheets 1,2,& 4-8 last revised 12/02/2021, sheet 3 last revised 03/11/2019,		
Licensee Address(s): 107 Selden Street Berlin, CT 06037 License Number(s): 202304621-SDFTW Municipality: Norwalk Project Description: Relocation of twin 115kV transmission lines from monopoles and catenaries on the Norwalk Walk Bridge into two parallel conduits beneath the Norwalk River Project Address/Location: 90 Water St. under Norwalk River to CT-136 & Goldstein Place Intersection Waters: Norwalk River Authorizing CT Statute(s) CGS Section 22a-359 to 363g; CGS Section 22a-28 to 35; CGS and/or Federal Law: Section 22a-90 to 112 Applicable Regulations of CT State Agencies: 22a-30-1 to 17 CT State Agencies: Agency Contact: Land & Water Resources Division, Bureau of Water Protection & Land Reuse, 860-424-3019 License Expiration: Five (5) years from the date of issuance of this license. Project Site Plan Set: Line 1028 & 1146 Darien-Fitch and Sono-Sherwood 115-kV Underground Transmission Line for Eversource Energy. Sheets 1- 8 prepared by Power Engineers for Eversource. Sheets 1,2,& 4-8	Licensee(s):	The Connecticut Light and Power Company
Berlin, CT 06037 License Number(s): 202304621-SDFTW Municipality: Norwalk Project Description: Relocation of twin 115kV transmission lines from monopoles and catenaries on the Norwalk Walk Bridge into two parallel conduits beneath the Norwalk River Project Address/Location: 90 Water St. under Norwalk River to CT-136 & Goldstein Place Intersection Waters: Norwalk River Authorizing CT Statute(s) CGS Section 22a-359 to 363g; CGS Section 22a-28 to 35; CGS and/or Federal Law: Section 22a-90 to 112 Applicable Regulations of 22a-30-1 to 17 CT State Agencies: Bureau of Water Resources Division, Bureau of Water Protection & Land Reuse, 860-424-3019 License Expiration: Five (5) years from the date of issuance of this license. Project Site Plan Set: Line 1028 & 1146 Darien-Fitch and Sono-Sherwood 115-kV Underground Transmission Line for Eversource Energy. Sheets 1-8 prepared by Power Engineers for Eversource. Sheets 1,2,& 4-8		d/b/a Eversource Energy
Berlin, CT 06037 License Number(s): 202304621-SDFTW Municipality: Norwalk Project Description: Relocation of twin 115kV transmission lines from monopoles and catenaries on the Norwalk Walk Bridge into two parallel conduits beneath the Norwalk River Project Address/Location: 90 Water St. under Norwalk River to CT-136 & Goldstein Place Intersection Waters: Norwalk River Authorizing CT Statute(s) CGS Section 22a-359 to 363g; CGS Section 22a-28 to 35; CGS and/or Federal Law: Section 22a-90 to 112 Applicable Regulations of 22a-30-1 to 17 CT State Agencies: Bureau of Water Resources Division, Bureau of Water Protection & Land Reuse, 860-424-3019 License Expiration: Five (5) years from the date of issuance of this license. Project Site Plan Set: Line 1028 & 1146 Darien-Fitch and Sono-Sherwood 115-kV Underground Transmission Line for Eversource Energy. Sheets 1-8 prepared by Power Engineers for Eversource. Sheets 1,2,& 4-8		
Berlin, CT 06037 License Number(s): 202304621-SDFTW Municipality: Norwalk Project Description: Relocation of twin 115kV transmission lines from monopoles and catenaries on the Norwalk Walk Bridge into two parallel conduits beneath the Norwalk River Project Address/Location: 90 Water St. under Norwalk River to CT-136 & Goldstein Place Intersection Waters: Norwalk River Authorizing CT Statute(s) CGS Section 22a-359 to 363g; CGS Section 22a-28 to 35; CGS and/or Federal Law: Section 22a-90 to 112 Applicable Regulations of 22a-30-1 to 17 CT State Agencies: Bureau of Water Resources Division, Bureau of Water Protection & Land Reuse, 860-424-3019 License Expiration: Five (5) years from the date of issuance of this license. Project Site Plan Set: Line 1028 & 1146 Darien-Fitch and Sono-Sherwood 115-kV Underground Transmission Line for Eversource Energy. Sheets 1-8 prepared by Power Engineers for Eversource. Sheets 1,2,& 4-8	Licensee Address(s):	107 Selden Street
Municipality:NorwalkProject Description:Relocation of twin 115kV transmission lines from monopoles and catenaries on the Norwalk Walk Bridge into two parallel conduits beneath the Norwalk RiverProject Address/Location:90 Water St. under Norwalk River to CT-136 & Goldstein Place IntersectionWaters:Norwalk RiverAuthorizing CT Statute(s) and/or Federal Law:CGS Section 22a-359 to 363g; CGS Section 22a-28 to 35; CGS section 22a-90 to 112Applicable Regulations of CT State Agencies:22a-30-1 to 17Agency Contact:Land & Water Resources Division, Bureau of Water Protection & Land Reuse, 860-424-3019License Expiration:Five (5) years from the date of issuance of this license.Project Site Plan Set:Line 1028 & 1146 Darien-Fitch and Sono-Sherwood 115-kV Underground Transmission Line for Eversource Energy. Sheets 1- 8 prepared by Power Engineers for Eversource. Sheets 1,2,& 4-8		Berlin, CT 06037
Project Description:Relocation of twin 115kV transmission lines from monopoles and catenaries on the Norwalk Walk Bridge into two parallel conduits beneath the Norwalk RiverProject Address/Location:90 Water St. under Norwalk River to CT-136 & Goldstein Place IntersectionWaters:Norwalk RiverAuthorizing CT Statute(s)CGS Section 22a-359 to 363g; CGS Section 22a-28 to 35; CGS and/or Federal Law:Section 22a-90 to 112Applicable Regulations of CT State Agencies:22a-30-1 to 17 Bureau of Water Resources Division, Bureau of Water Protection & Land Reuse, 860-424-3019License Expiration:Five (5) years from the date of issuance of this license.Project Site Plan Set:Line 1028 & 1146 Darien-Fitch and Sono-Sherwood 115-kV Underground Transmission Line for Eversource Energy. Sheets 1- 8 prepared by Power Engineers for Eversource. Sheets 1,2,& 4-8	License Number(s):	202304621-SDFTW
Project Description:Relocation of twin 115kV transmission lines from monopoles and catenaries on the Norwalk Walk Bridge into two parallel conduits beneath the Norwalk RiverProject Address/Location:90 Water St. under Norwalk River to CT-136 & Goldstein Place IntersectionWaters:Norwalk RiverAuthorizing CT Statute(s)CGS Section 22a-359 to 363g; CGS Section 22a-28 to 35; CGS and/or Federal Law:Section 22a-90 to 112Applicable Regulations of CT State Agencies:22a-30-1 to 17 Bureau of Water Resources Division, Bureau of Water Protection & Land Reuse, 860-424-3019License Expiration:Five (5) years from the date of issuance of this license.Project Site Plan Set:Line 1028 & 1146 Darien-Fitch and Sono-Sherwood 115-kV Underground Transmission Line for Eversource Energy. Sheets 1- 8 prepared by Power Engineers for Eversource. Sheets 1,2,& 4-8		
catenaries on the Norwalk Walk Bridge into two parallel conduits beneath the Norwalk RiverProject Address/Location:90 Water St. under Norwalk River to CT-136 & Goldstein Place IntersectionWaters:Norwalk RiverAuthorizing CT Statute(s)CGS Section 22a-359 to 363g; CGS Section 22a-28 to 35; CGS and/or Federal Law:Section 22a-90 to 112Applicable Regulations of CT State Agencies:22a-30-1 to 17 CT State Agencies:Agency Contact:Land & Water Resources Division, Bureau of Water Protection & Land Reuse, 860-424-3019License Expiration:Five (5) years from the date of issuance of this license.Project Site Plan Set:Line 1028 & 1146 Darien-Fitch and Sono-Sherwood 115-kV Underground Transmission Line for Eversource Energy. Sheets 1- 8 prepared by Power Engineers for Eversource. Sheets 1,2,& 4-8	Municipality:	Norwalk
catenaries on the Norwalk Walk Bridge into two parallel conduits beneath the Norwalk RiverProject Address/Location:90 Water St. under Norwalk River to CT-136 & Goldstein Place IntersectionWaters:Norwalk RiverAuthorizing CT Statute(s)CGS Section 22a-359 to 363g; CGS Section 22a-28 to 35; CGS and/or Federal Law:Section 22a-90 to 112Applicable Regulations of CT State Agencies:22a-30-1 to 17 CT State Agencies:Agency Contact:Land & Water Resources Division, Bureau of Water Protection & Land Reuse, 860-424-3019License Expiration:Five (5) years from the date of issuance of this license.Project Site Plan Set:Line 1028 & 1146 Darien-Fitch and Sono-Sherwood 115-kV Underground Transmission Line for Eversource Energy. Sheets 1- 8 prepared by Power Engineers for Eversource. Sheets 1,2,& 4-8		
Project Address/Location:90 Water St. under Norwalk RiverProject Address/Location:90 Water St. under Norwalk River to CT-136 & Goldstein Place IntersectionWaters:Norwalk RiverAuthorizing CT Statute(s)CGS Section 22a-359 to 363g; CGS Section 22a-28 to 35; CGS and/or Federal Law:Section 22a-90 to 112Applicable Regulations of CT State Agencies:22a-30-1 to 17Agency Contact:Land & Water Resources Division, Bureau of Water Protection & Land Reuse, 860-424-3019License Expiration:Five (5) years from the date of issuance of this license.Project Site Plan Set:Line 1028 & 1146 Darien-Fitch and Sono-Sherwood 115-kV Underground Transmission Line for Eversource Energy. Sheets 1- 8 prepared by Power Engineers for Eversource. Sheets 1,2,& 4-8	Project Description:	Relocation of twin 115kV transmission lines from monopoles and
Project Address/Location: 90 Water St. under Norwalk River to CT-136 & Goldstein Place Intersection Waters: Norwalk River Authorizing CT Statute(s) CGS Section 22a-359 to 363g; CGS Section 22a-28 to 35; CGS and/or Federal Law: Section 22a-90 to 112 Applicable Regulations of CT State Agencies: 22a-30-1 to 17 CT State Agencies: Agency Contact: Land & Water Resources Division, Bureau of Water Protection & Land Reuse, 860-424-3019 License Expiration: Five (5) years from the date of issuance of this license. Project Site Plan Set: Line 1028 & 1146 Darien-Fitch and Sono-Sherwood 115-kV Underground Transmission Line for Eversource Energy. Sheets 1- 8 prepared by Power Engineers for Eversource. Sheets 1,2,& 4-8		catenaries on the Norwalk Walk Bridge into two parallel conduits
Intersection Waters: Norwalk River Authorizing CT Statute(s) CGS Section 22a-359 to 363g; CGS Section 22a-28 to 35; CGS and/or Federal Law: Section 22a-90 to 112 Applicable Regulations of 22a-30-1 to 17 CT State Agencies: Agency Contact: Land & Water Resources Division, Bureau of Water Protection & Land Reuse, 860-424-3019 License Expiration: Five (5) years from the date of issuance of this license. Project Site Plan Set: Line 1028 & 1146 Darien-Fitch and Sono-Sherwood 115-kV Underground Transmission Line for Eversource Energy. Sheets 1-8 prepared by Power Engineers for Eversource. Sheets 1,2,& 4-8		beneath the Norwalk River
Intersection Waters: Norwalk River Authorizing CT Statute(s) CGS Section 22a-359 to 363g; CGS Section 22a-28 to 35; CGS and/or Federal Law: Section 22a-90 to 112 Applicable Regulations of 22a-30-1 to 17 CT State Agencies: Agency Contact: Land & Water Resources Division, Bureau of Water Protection & Land Reuse, 860-424-3019 License Expiration: Five (5) years from the date of issuance of this license. Project Site Plan Set: Line 1028 & 1146 Darien-Fitch and Sono-Sherwood 115-kV Underground Transmission Line for Eversource Energy. Sheets 1-8 prepared by Power Engineers for Eversource. Sheets 1,2,& 4-8		
Waters:Norwalk RiverAuthorizing CT Statute(s)CGS Section 22a-359 to 363g; CGS Section 22a-28 to 35; CGS and/or Federal Law:Section 22a-90 to 112Applicable Regulations of CT State Agencies:22a-30-1 to 17 CT State Agencies:Agency Contact:Land & Water Resources Division, Bureau of Water Protection & Land Reuse, 860-424-3019License Expiration:Five (5) years from the date of issuance of this license.Project Site Plan Set:Line 1028 & 1146 Darien-Fitch and Sono-Sherwood 115-kV Underground Transmission Line for Eversource Energy. Sheets 1- 8 prepared by Power Engineers for Eversource. Sheets 1,2,& 4-8	Project Address/Location:	90 Water St. under Norwalk River to CT-136 & Goldstein Place
Authorizing CT Statute(s) and/or Federal Law:CGS Section 22a-359 to 363g; CGS Section 22a-28 to 35; CGS section 22a-90 to 112Applicable Regulations of CT State Agencies:22a-30-1 to 17 	<u> </u>	
and/or Federal Law: Section 22a-90 to 112 Applicable Regulations of 22a-30-1 to 17 CT State Agencies: Agency Contact: Land & Water Resources Division, Bureau of Water Protection & Land Reuse, 860-424-3019 License Expiration: Five (5) years from the date of issuance of this license. Project Site Plan Set: Line 1028 & 1146 Darien-Fitch and Sono-Sherwood 115-kV Underground Transmission Line for Eversource Energy. Sheets 1- 8 prepared by Power Engineers for Eversource. Sheets 1,2,& 4-8	Waters:	Norwalk River
and/or Federal Law: Section 22a-90 to 112 Applicable Regulations of 22a-30-1 to 17 CT State Agencies: Agency Contact: Land & Water Resources Division, Bureau of Water Protection & Land Reuse, 860-424-3019 License Expiration: Five (5) years from the date of issuance of this license. Project Site Plan Set: Line 1028 & 1146 Darien-Fitch and Sono-Sherwood 115-kV Underground Transmission Line for Eversource Energy. Sheets 1- 8 prepared by Power Engineers for Eversource. Sheets 1,2,& 4-8		
Applicable Regulations of CT State Agencies: 22a-30-1 to 17 Agency Contact: Land & Water Resources Division, Bureau of Water Protection & Land Reuse, 860-424-3019 License Expiration: Five (5) years from the date of issuance of this license. Project Site Plan Set: Line 1028 & 1146 Darien-Fitch and Sono-Sherwood 115-kV Underground Transmission Line for Eversource Energy. Sheets 1- 8 prepared by Power Engineers for Eversource. Sheets 1,2,& 4-8		
CT State Agencies: Agency Contact: Land & Water Resources Division, Bureau of Water Protection & Land Reuse, 860-424-3019 License Expiration: Five (5) years from the date of issuance of this license. Project Site Plan Set: Line 1028 & 1146 Darien-Fitch and Sono-Sherwood 115-kV Underground Transmission Line for Eversource Energy. Sheets 1- 8 prepared by Power Engineers for Eversource. Sheets 1,2,& 4-8	and/or Federal Law:	Section 22a-90 to 112
CT State Agencies: Agency Contact: Land & Water Resources Division, Bureau of Water Protection & Land Reuse, 860-424-3019 License Expiration: Five (5) years from the date of issuance of this license. Project Site Plan Set: Line 1028 & 1146 Darien-Fitch and Sono-Sherwood 115-kV Underground Transmission Line for Eversource Energy. Sheets 1- 8 prepared by Power Engineers for Eversource. Sheets 1,2,& 4-8		
Agency Contact: Land & Water Resources Division, Bureau of Water Protection & Land Reuse, 860-424-3019 License Expiration: Five (5) years from the date of issuance of this license. Project Site Plan Set: Line 1028 & 1146 Darien-Fitch and Sono-Sherwood 115-kV Underground Transmission Line for Eversource Energy. Sheets 1- 8 prepared by Power Engineers for Eversource. Sheets 1,2,& 4-8	Applicable Regulations of	22a-30-1 to 17
Bureau of Water Protection & Land Reuse, 860-424-3019License Expiration: Five (5) years from the date of issuance of this license.Project Site Plan Set: Line 1028 & 1146 Darien-Fitch and Sono-Sherwood 115-kV Underground Transmission Line for Eversource Energy. Sheets 1- 8 prepared by Power Engineers for Eversource. Sheets 1,2,& 4-8	CT State Agencies:	
Bureau of Water Protection & Land Reuse, 860-424-3019License Expiration: Five (5) years from the date of issuance of this license.Project Site Plan Set: Line 1028 & 1146 Darien-Fitch and Sono-Sherwood 115-kV Underground Transmission Line for Eversource Energy. Sheets 1- 8 prepared by Power Engineers for Eversource. Sheets 1,2,& 4-8		
License Expiration: Five (5) years from the date of issuance of this license.Project Site Plan Set: Line 1028 & 1146 Darien-Fitch and Sono-Sherwood 115-kV Underground Transmission Line for Eversource Energy. Sheets 1- 8 prepared by Power Engineers for Eversource. Sheets 1,2,& 4-8	Agency Contact:	
Project Site Plan Set: Line 1028 & 1146 Darien-Fitch and Sono-Sherwood 115-kV Underground Transmission Line for Eversource Energy. Sheets 1- 8 prepared by Power Engineers for Eversource. Sheets 1,2,& 4-8		
Underground Transmission Line for Eversource Energy. Sheets 1- 8 prepared by Power Engineers for Eversource. Sheets 1,2,& 4-8	License Expiration:	Five (5) years from the date of issuance of this license.
Underground Transmission Line for Eversource Energy. Sheets 1- 8 prepared by Power Engineers for Eversource. Sheets 1,2,& 4-8		
8 prepared by Power Engineers for Eversource. Sheets 1,2,& 4-8	Project Site Plan Set:	Line 1028 & 1146 Darien-Fitch and Sono-Sherwood 115-kV
		Underground Transmission Line for Eversource Energy. Sheets 1-
		8 prepared by Power Engineers for Eversource. Sheets 1,2,& 4-8

*Connecticut's Uniform Administrative Procedure Act defines License to include, "the whole or part of any agency permit, certificate, approval, registration, charter or similar form of permission required by law . . ."

An Affirmative Action/Equal Opportunity Employer



License Enclosures: LWRD General Conditions, Site Plan Set, Land Record Filings, LWRD Work Commencement Form, LWRD Compliance Certification Form.

Authorized Activities:

The Licensee is hereby authorized to conduct the following work as described in application # 202304621 and as depicted on any site plan sheets / sets cited herein:

Relocate overhead utilities into underground bore holes by:

- a. installing sedimentation and erosion controls;
- b. constructing bore pits in the uplands on either side of the Norwalk River;
- c. creating two 44" bore holes approximately 20' apart;
- d. pulling HDPE conduit and transmission lines through the bore holes and reconnecting to the circuits on the upland on either side of the Norwalk River; and,
- e. restoring work areas and removing sedimentation and erosion controls.

Failure to comply with the terms and conditions of this license shall subject the Licensee and / or the Licensee's contractor(s) to enforcement actions and penalties as provided by law.

This license is subject to the following Terms and Conditions:

- 1. License Enclosure(s) and Conditions. The Licensee shall comply with all applicable terms and conditions as may be stipulated within the License Enclosure(s) listed above.
- 2. **Time-of-Year Restrictions.** Horizontal directional drilling authorized herein is prohibited between June 1st and August 30th, inclusive, of any year in order to protect shellfish resources from potential drilling fluids releases in the area unless otherwise authorized in writing by the Commissioner
- 3. Final Plan Approvals. The Licensee shall provide, at a minimum of 30-days prior to work commencement and for the Commissioner's review and written approval, an updated *Monitoring and Operations Plan, Horizontal Directional Drilling, Norwalk Bridge Transmission Relocation Project; Flood Contingency Plan;* and an *Inadvertent Release Contingency Plan for Horizontal Directional Drilling* along with the Site- and Contractor-Specific Inadvertent Release Contingency Plan. Copies of the approved plans shall be kept at the drilling entry and exit pit locations at all times to ensure compliance.
- 4. **Drilling Fluid Release.** In the event of a detectable release of drilling fluid into the Norwalk River, the Licensee shall conduct monitoring for dissolved oxygen, pH, and turbidity levels in the immediate vicinity of the release as well as within a 50' off-set both upriver and downriver of the release point. Such data shall be provided to DEEP Fisheries for review. Based on monitoring results, any habitat remediation shall be conducted in coordination with DEEP Fisheries biologist recommendations.

5. **Performance Bond for Drilling Activities.** Prior to the commencement of the work authorized herein, the Licensee shall post a performance bond or other financial surety in an amount of \$774,000 in favor of the Commissioner in order to secure the performance of all directional drilling work authorized herein in accordance with the terms and conditions of this license. Prior to posting such surety, the Licensee shall submit to the Commissioner for review and written approval the amount, form, and terms of surety. Such surety shall only be released upon completion of the work authorized herein and upon written approval of the Commissioner.

Issued under the authority of the Commissioner of Energy and Environmental Protection on:

Date

Emma Cimino Deputy Commissioner Environmental Quality Branch



portal.ct.gov/DEEP

Affirmative Action/Equal Opportunity Employer

LWRD General Conditions

- 1. Land Record Filing (for Structures Dredging & Fill, Tidal Wetlands, Certificate of Permission, and Long Island Sound General Permit Licenses only). The Licensee shall file the Land Record Filing on the land records of the municipality in which the subject property is located not later than thirty (30) days after license issuance pursuant to Connecticut General Statutes (CGS) Section 22a-363g. A copy of the Notice with a stamp or other such proof of filing with the municipality shall be submitted to <u>DEEP.LWRDRegulatory@ct.gov</u> no later than sixty (60) days after license issuance. If a Land Record Filing form is not enclosed and the work site is not associated with an upland property, no filing is required.
- 2. Contractor Notification. The Licensee shall give a copy of the license and its attachments to the contractor(s) who will be carrying out the authorized activities prior to the start of construction and shall receive a written receipt for such copy, signed and dated by such contractor(s). The Licensee's contractor(s) shall conduct all operations at the site in full compliance with the license and, to the extent provided by law, may be held liable for any violation of the terms and conditions of the license. At the work site, the contractor(s) shall, whenever work is being performed, have on site and make available for inspection a copy of the license and the authorized plans.
- **3.** Work Commencement¹. Not later than two (2) weeks prior to the commencement of any work authorized herein, the Licensee shall submit to <u>DEEP.LWRDRegulatory@ct.gov</u>, on the Work Commencement Form attached hereto, the name(s) and address(es) of all contractor(s) employed to conduct such work and the expected date for commencement and completion of such work, if any.
 - For water diversion activities authorized pursuant to 22a-377(c)-1 of the Regulations of Connecticut State Agencies, the Licensee shall also notify the Commissioner in writing two weeks prior to initiating the authorized diversion.
 - For emergency activities authorized pursuant Connecticut General Statutes Section 22a-6k, the Licensee shall notify the Commissioner, in writing, of activity commencement at least one (1) day prior to construction and of activity completion no later than five (5) days after conclusion.
- 4. For Coastal Licenses Only License Notice. The Licensee shall post the first page of the License in a conspicuous place at the work area while the work authorized therein is undertaken.
- **5.** Unauthorized Activities. Except as specifically authorized, no equipment or material, including but not limited to, fill, construction materials, excavated material or debris, shall be

¹ The Work Commencement condition and the need for a Work Commencement Form is not applicable to Flood Management Certification approvals.

deposited, placed or stored in any wetland or watercourse on or off-site. The Licensee may not conduct work within wetlands or watercourses other than as specifically authorized, unless otherwise authorized in writing by the Commissioner. Tidal wetlands means "wetland" as defined by section 22a-29 and "freshwater wetlands and watercourses" means "wetlands" and "watercourses" as defined by section 22a-38.

- 6. Management of Materials. Any materials removed from the site shall be managed in accordance with all federal, state, and local requirements, including Chapter 446K Water Pollution Control, Chapter 445 Hazardous Waste, and Chapter 446d Solid Waste of the Connecticut General Statutes.
- 7. Unconfined Instream Work. Unless otherwise noted in a condition of the license, the following conditions apply to projects in non-coastal waters:
 - Unconfined instream work is limited to the period June 1 through September 30.
 - Confinement of a work area by cofferdam techniques using sand bag placement, sheet pile installation (vibratory method only), portadam, or similar confinement devices is allowed any time of the year. The removal of such confinement devices is allowed any time of the year.
 - Once a work area has been confined, in-water work within the confined area is allowed any time of the year.
 - The confinement technique used shall completely isolate and protect the confined area from all flowing water. The use of silt boom/curtain or similar technique as a means for confinement is prohibited.
- 8. For State Actions Only Material or Equipment Storage in the Floodplain. Unless approved by a Flood Management Exemption, the storage of any materials at the site which are buoyant, hazardous, flammable, explosive, soluble, expansive, radioactive, or which could in the event of a flood be injurious to human, animal or plant life, below the elevation of the five-hundred (500) year flood is prohibited. Any other material or equipment stored at the site below said elevation by the Licensee or the Licensee's contractor must be firmly anchored, restrained or enclosed to prevent flotation. The quantity of fuel stored below such elevation for equipment used at the site shall not exceed the quantity of fuel that is expected to be used by such equipment in one day. In accordance with the licensee's Flood Contingency Plan, the Licensee shall remove equipment and materials from the floodplain during periods when flood warnings have been issued or are anticipated by a responsible federal, state or local agency. It shall be the Licensee's responsibility to obtain such warnings when flooding is anticipated.
- **9.** Temporary Hydraulic Facilities for Water Handling. If not reviewed and approved as a part of the license application, temporary hydraulic facilities shall be designed by a qualified professional and in accordance with the *Connecticut Guidelines for Soil Erosion and Sediment Control*, the 2004 Connecticut Stormwater Quality Manual, or the Department of Transportation's ConnDOT Drainage Manual, as applicable. Temporary hydraulic facilities may include channels, culverts or bridges which are required for haul roads, channel relocations, culvert installations, bridge construction, temporary roads, or detours.

- **10. Excavated Materials.** Unless otherwise authorized, all excavated material shall be staged and managed in a manner which prevents additional impacts to wetlands and watercourses.
- **11. Best Management Practices.** The Licensee shall not cause or allow pollution of any wetlands or watercourses, including pollution resulting from sedimentation and erosion. In constructing or maintaining any authorized structure or facility or conducting any authorized activity, or in removing any such structure or facility, the Licensee shall employ best management practices to control storm water discharges, to prevent erosion and sedimentation, and to otherwise prevent pollution of wetlands and other waters of the State. For purposes of the license, "pollution" means "pollution" as that term is defined by CGS section 22a-423. Best Management Practices include, but are not limited, to practices identified in the *Connecticut Guidelines for Soil Erosion and Sediment Control* as revised, 2004 Connecticut Stormwater Quality Manual, Department of Transportation's ConnDOT Drainage Manual as revised, and the Department of Transportation Standard Specifications as revised.
- 12. In-Water Work Vessel Staging and Storage. (for Structures Dredging & Fill, Tidal *Wetlands, Certificate of Permission*, and *Long Island Sound General Permit* Licenses only). For any barge, vessel, skiff or floating work platform ("work vessels") utilized in the execution of the work authorized herein, the Licensee shall ensure that such work vessels:
 - do not rest on, or come in contact with, the substrate at any time, unless specifically authorized in the license.
 - are not stored over intertidal flats, submerged aquatic vegetation or tidal wetland vegetation or in a location that interferes with navigation. In the event any work vessel is grounded, no dragging or prop dredging shall occur to free it.
- **13. Work Site Restoration.** Upon completion of any authorized work, the Licensee shall restore all areas impacted by construction, or used as a staging area or accessway in connection with such work, to their condition prior to the commencement of such work.
- **14. Inspection.** The Licensee shall allow any representative of the Commissioner to inspect the project location at reasonable times to ensure that work is being or has been conducted in accordance with the terms and conditions of this license.

15. Change of Use. (Applies only if a use is specified within the License "Project Description")

- a. The work specified in the license is authorized solely for the purpose set forth in the license. No change in purpose or use of the authorized work or facilities as set forth in the license may occur without the prior written approval of the Commissioner. The Licensee shall, prior to undertaking or allowing any change in use or purpose from that which is authorized by this license, request permission from the Commissioner for such change. Said request shall be in writing and shall describe the proposed change and the reason for the change.
- b. A change in the form of ownership of any structure authorized herein from a rental/lease commercial marina to a wholly-owned common interest community or dockominium may constitute a change in purpose as specified in paragraph (a) above.
- 16. De Minimis Alteration. The Licensee shall not deviate from the authorized activity without

prior written approval from the Commissioner. The Licensee may request a de minimis change to any authorized structure, facility, or activity. A de minimis alteration means a change in the authorized design, construction or operation that individually and cumulatively has minimal additional environmental impact and does not substantively alter the project as authorized.

- For diversion activities authorized pursuant to 22a-377(c)-2 of the Regulations of Connecticut State Agencies, a de minimis alteration means an alteration which does not significantly increase the quantity of water diverted or significantly change the capacity to divert water.
- 17. Extension Request. The Licensee may request an extension of the license expiration date. Such request shall be in writing and shall be submitted to <u>DEEP.LWRDRegulatory@ct.gov</u> at least thirty (30) days prior to the license expiration. Such request shall describe the work done to date, what work still needs to be completed, and the reason for such extension. The Commissioner may extend the expiration date of this license for a period of up to one year, in order for the Licensee to complete the authorized activities. It shall be at the Commissioner's sole discretion to grant or deny such request. No more than three (3) one-year extensions will be granted under this license.
- **18. Compliance Certification.** Not later than 90 days after completion of the authorized work, the Licensee shall prepare and submit to <u>DEEP.LWRDRegulatory@ct.gov</u>, the attached Compliance Certification Form. Such Compliance Certification shall be completed, signed, and sealed by the Licensee and a Connecticut Licensed Design Professional. If non-compliance is indicated on the form, or the Commissioner has reason to believe the activities and/or structures were conducted in non-compliance with the license, the Commissioner may require the Licensee to submit as-built plans as a condition of this license.
- **19. Maintenance.** The Licensee shall maintain all authorized structures or work in optimal condition or shall remove such structures or facility and restore the affected waters to their prework condition. Any such maintenance or removal activity shall be conducted in accordance with applicable law and any additional approvals required by law.
- **20. No Work After License Expiration.** Work conducted after the license expiration date is a violation of the license and may subject the licensee to enforcement action, including penalties, as provided by law.
- **21. License Transfer.** The license is not transferable without prior written authorization of the Commissioner. A request to transfer a license shall be submitted in writing and shall describe the proposed transfer and the reason for such transfer. The Licensee's obligations under the license shall not be affected by the passage of title to the license site to any other person or municipality until such time as a transfer is approved by the Commissioner.
- **22. Document Submission.** Any document required to be submitted to the Commissioner under the license or any contact required to be made with the Commissioner shall, unless otherwise specified in writing by the Commissioner, be directed to:

DEEP.LWRDRegulatory@ct.gov or

Regulatory Section Land & Water Resources Division Department of Energy and Environmental Protection 79 Elm Street Hartford, Connecticut 06106-5127 860-424-3019

- **23. Date of Document Submission.** The date of submission to the Commissioner of any document required by the license shall be the date such document is received by the Commissioner. The date of any notice by the Commissioner under the license, including but not limited to notice of approval or disapproval of any document or other action, shall be the date such notice is personally delivered or the date three (3) days after it is mailed by the Commissioner, whichever is earlier. Except as otherwise specified in the license, the word "day" as used in the license means calendar day. Any document or action which is required by the license to be submitted or performed by a date which falls on a Saturday, Sunday or a Connecticut or federal holiday shall be submitted or performed on or before the next day which is not a Saturday, Sunday, or a Connecticut or federal holiday.
- **24. Certification of Documents.** Any document, including but not limited to any notice, which is required to be submitted to the Commissioner under the license shall be signed by the Licensee and by the individual or individuals responsible for actually preparing such document, each of whom shall certify in writing as follows: "I have personally examined and am familiar with the information submitted in this document and all attachments and certify that based on reasonable investigation, including my inquiry of those individuals responsible for obtaining the information, the submitted information is true, accurate and complete to the best of my knowledge and belief, and I understand that any false statement made in this document or its attachments may be punishable as a criminal offense."
- **25.** Accuracy of Documentation. In evaluating the application for the license, the Commissioner has relied on information and data provided by the Licensee and on the Licensee's representations concerning site conditions, design specifications and the proposed work, including but not limited to representations concerning the commercial, public or private nature of the work or structures, the water-dependency of said work or structures, its availability for access by the general public, and the ownership of regulated structures or filled areas. If such information proves to be false, deceptive, incomplete or inaccurate, the license may be modified, suspended or revoked, and any unauthorized activities may be subject to enforcement action.
- **26.** Limits of Liability. In granting the license, the Commissioner has relied on all representations of the Licensee, including information and data provided in support of the Licensee's application. Neither the Licensee's representations nor the issuance of the license shall constitute an assurance by the Commissioner as to the structural integrity, the engineering feasibility or the efficacy of such design.
- **27. Reporting of Violations.** In the event that the Licensee becomes aware that they did not or may not comply, or did not or may not comply on time, with any provision of this license or of any document incorporated into the license, the Licensee shall immediately notify the

agency contact specified within the license and shall take all reasonable steps to ensure that any noncompliance or delay is avoided or, if unavoidable, is minimized to the greatest extent possible. In so notifying the agency contact, the Licensee shall provide, for the agency's review and written approval, a report including the following information:

- a. the provision(s) of the license that has been violated;
- b. the date and time the violation(s) was first observed and by whom;
- c. the cause of the violation(s), if known;
- d. if the violation(s) has ceased, the duration of the violation(s) and the exact date(s) and times(s) it was corrected;
- e. if the violation(s) has not ceased, the anticipated date when it will be corrected;
- f. steps taken and steps planned to prevent a reoccurrence of the violation(s) and the date(s) such steps were implemented or will be implemented; and
- g. the signatures of the Licensee and of the individual(s) responsible for actually preparing such report.

If the violation occurs outside of normal business hours, the Licensee shall contact the Department of Energy and Environmental Protection Emergency Dispatch at 860-424-3333. The Licensee shall comply with any dates which may be approved in writing by the Commissioner.

- **28. Revocation/Suspension/Modification.** The license may be revoked, suspended, or modified in accordance with applicable law.
- **29. Other Required Approvals.** License issuance does not relieve the Licensee of their obligations to obtain any other approvals required by applicable federal, state and local law.
- **30. Rights.** The license is subject to and does not derogate any present or future property rights or powers of the State of Connecticut, and conveys no property rights in real estate or material nor any exclusive privileges, and is further subject to any and all public and private rights and to any federal, state or local laws or regulations pertinent to the property or activity affected hereby.
- **31. Condition Conflicts.** In the case where a project specific special condition listed on the license differs from, or conflicts with, one of the general conditions listed herein, the project specific special condition language shall prevail. It is the licensee's responsibility to contact the agency contact person listed on the license for clarification if needed prior to conducting any further regulated activities.



portal.ct.gov/DEEP

Affirmative Action/Equal Opportunity Employer

Land Record Filing*

To: DO NOT FILE

Signature and

NOTE: Due to the electronic delivery of this license and the legal requirement to have a live signature on this document, the "Land Record Filing" as detailed in General Condition #1 will be sent to the Licensee via U.S. Mail for the Licensee to file with the city/town clerk.

<u>Date</u>:

<u>Subject</u>:

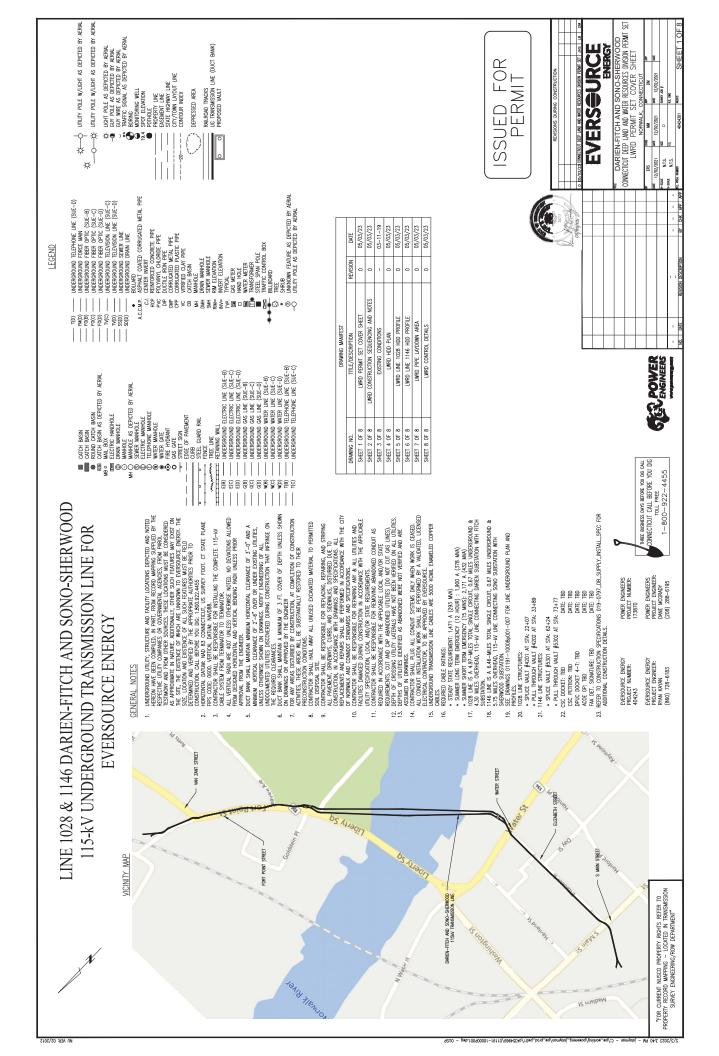
License #

If you have any questions pertaining to this matter, please contact the Land & Water Resources Division at 860-424-3019.

Return to:

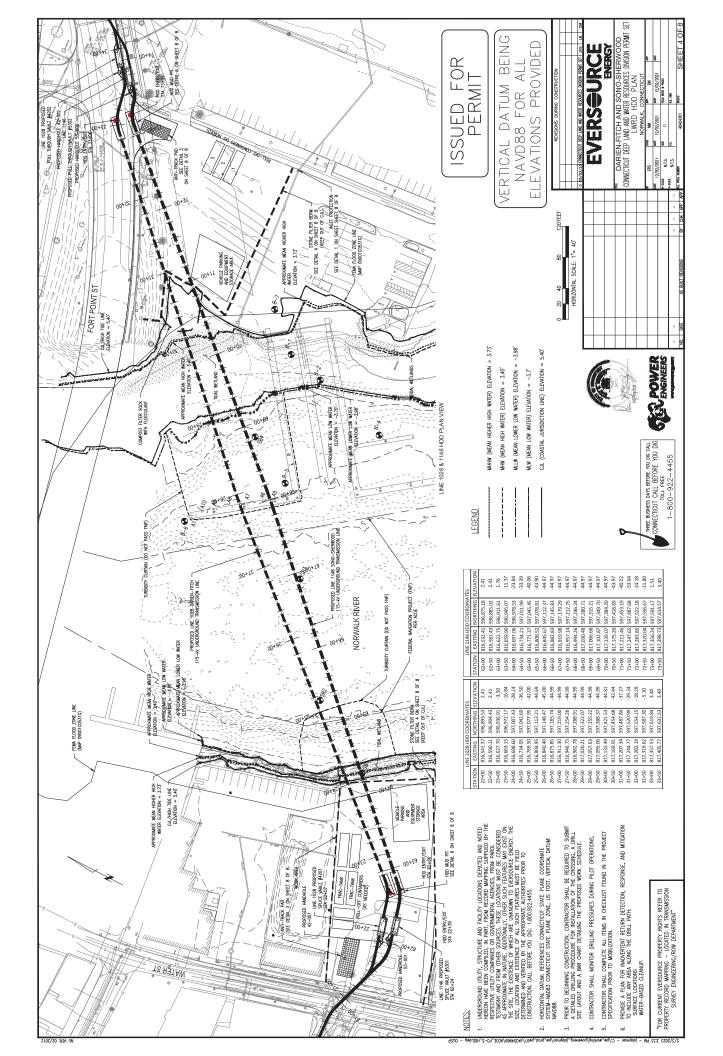
Land & Water Resources Division State of Connecticut Department of Energy & Environmental Protection 79 Elm Street Hartford, CT 06106-5127

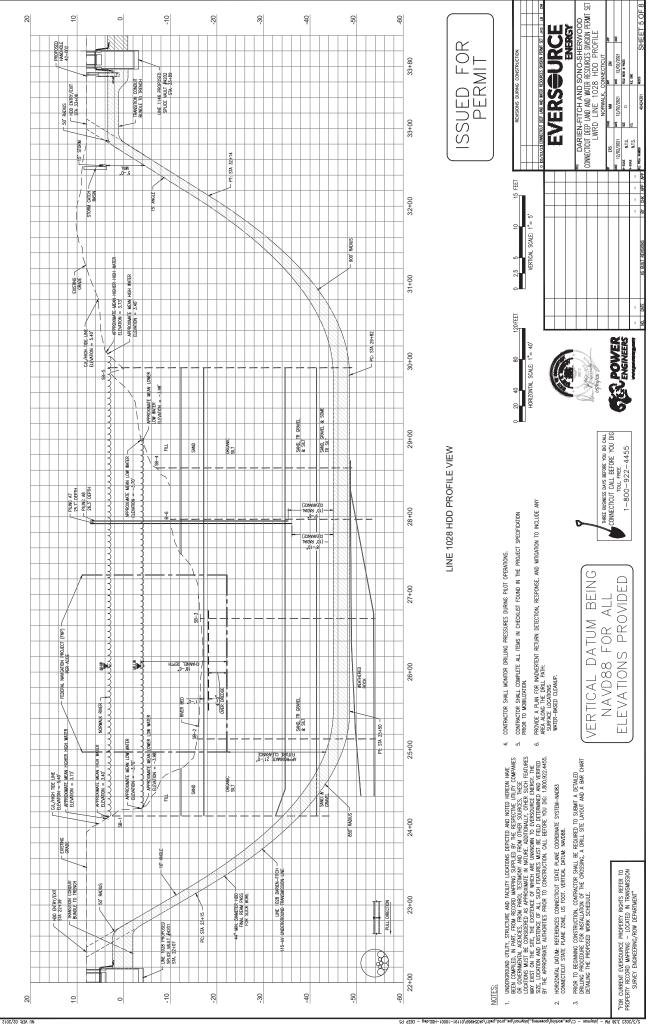
*The Licensee shall file the Land Record Filing on the land records of the municipality in which the subject property is located not later than thirty (30) days after license issuance pursuant to Connecticut General Statutes (CGS) Section 22a-363g. A copy of the Notice with a stamp or other such proof of filing with the municipality shall be submitted to the Commissioner no later than sixty (60) days after license issuance.




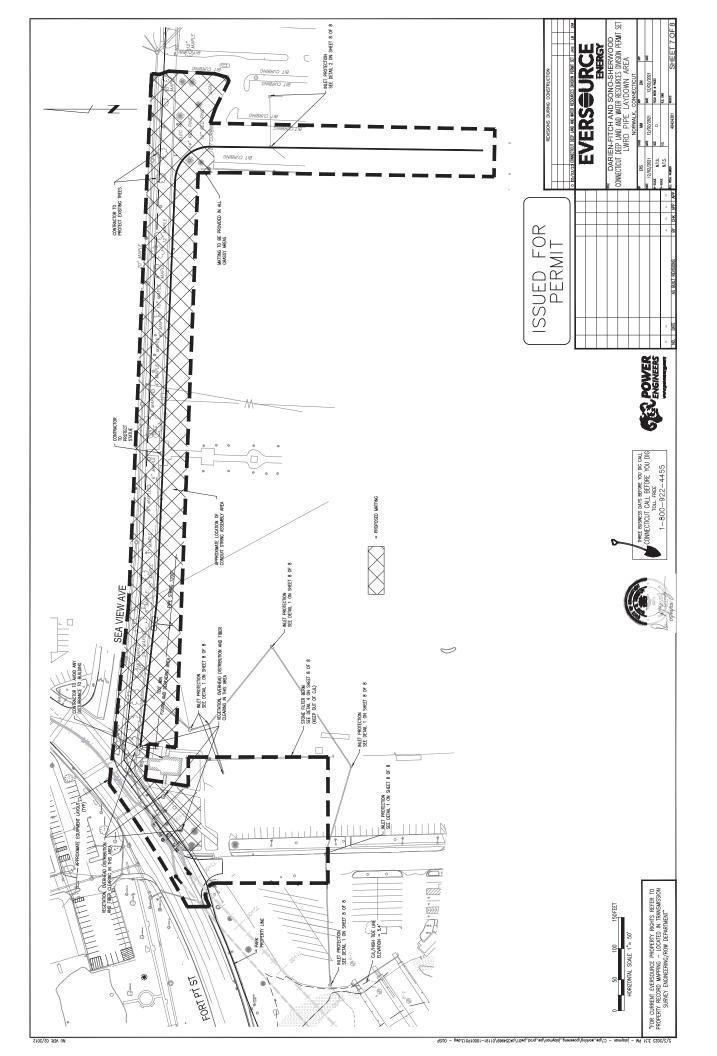
THE FOLLOWING SUGGESTED SEQUENCE OF MALOR CONSTRUCTION ACTIVITIES ARE BASED UPON ENGINEETING JUDGENENT AND BEST MANAGAMENT PRACTICES. THE CONTRACTOR MAY ELECT TO AJTER THE SCUENCING TO BEST MEET THE CONSTRUCTION SCHEDULE, THE EXISTING SITE ACTIVITIES, WEATHER CONDITIONS, AND UNFORESERN CONDITIONS.	1. ALL FERSION AND STIMPENT CONTROL MESSIRES SHALL BE CONSTRUCTED IN A COORDANCE WITH THE STANDARDS AND SEPCIFICATIONS OF THE "ZEOSCO AND SCIPTURE TO BE CARE DESIGNATION ON THOUSE, CIDERE BULLETIN NO. 34, AND ALL AMENDARITS AND ADDRIAMA THEFTID AS FIRITISED AT THE CI FEPE AMINITAMITY THE CONSTRUCTOR SHALL ARADISES CONSTRUCTIONS AND
	ANDERNA ENTREV AS TRADEMONT DE LASSA MOUNTANT, IN CONTRAVIANT PORTA POLE EN EXERCIANCE A VARIANCIANA EXUMATION A MATTENNAS ENTRAVIA EQUINATENTA AND ESTI MANASAMENT PORTISSA MANAL FOR MASSACHUSETIS AND CONNECTIOUT, DATED SEPTEMBER 2016 (SAM MANUAL), MHOLEDER IS MORE STRAVESTI SAMLA POPULSE.
1.1 DUCT BANK AND VAULTS SUGGESTED CONSTRUCTION SEQUENCE	
SMME OF THE SUGGESTED SECUENCE OF WORK BELOW MY TWE PLACE MULTIFLE TIMES AT DIFFERENT LOCATIONS BASED ON A PHASED CONSTRUCTION MAPPROACH, WANTY FOR THE INSTALLATION OF THE DUCT BANK AND WULTS. AUDITIVALLY, SPECIFIC CONSTRUCTION SECUENCING IS RECURRED FOR THE MORMALK RICER HOD (SEE SECTION 3.2), THE GENERAL CONSTRUCTION SECUENCE IS SUMMAZED	 INSTALL DOWNOL MEGARES AS SHOWN ON THE PLANS MOD EXEMPTES AS MESSARY TO PREDRY SQUE ERCOOM AND SEDMENT TRANSPORT TO RESOLARE AREAS. ADDITIONAL CONTROLS, NOT DEPICTED ON THE PLANS, MAY BE RECESSARY IT IS THE RESPONSIBILITY THANSPORT TO RESOLARE AREAS. ADDITIONAL CONTROLS, NOT DEPICTED ON THE PLANS, MAY BE RECESSARY IT IS THE RESPONSIBILITY CONDITIONS.
BELLOW. • CONDUCT A PRE-CONSTRUCTION METTING TO DISCUSS THE PROPOSED WORK AND EROSION AND SEDIMENTATION CONTROL MEDSURES. THE MEETING SHOULD BE ATTENDED BY THE OWNER, THE OWNER, REPRESENTATINE(S), THE GENERAL CONTRACTOR, DESCONTED	4. INSECT AD MANTAN CONTROL MEASURES THROUGHOUT THE CONSTRUCTION PERIOD. INSPECTIONS SHALL BE CONDUCTED ATTRE BACH RANSTORM AND DURING MADOR STORM EVENTS TO DETEMAINE IF ALL CONTROL MEASURES ARE ADEQUATELY IN PLACE AND EFFECTIVE, AS REQUIRED BY THE OBJERAL PENAT.
SUB-CONTRACTORS AND THE PERSON, OR PERSONS, RESPONSIBLE FOR THE IMPLEMENTION, OPERATION, AND NUMERANCE OF THE ERSON AND SEDMENTATION MEDISIRES. THE CONSTRUCTION PROCEDURES FOR THE ENTIRE PROJECT SHALL BE REVENED AT THIS METENIC.	 EXCANTED SOIL THAT CANNOT BE REUSED (MANLY IN AREAS OF THE DUCT BANK AND VAULT INSTALATION) WILL BE LARE-LOADED INTO TRI-AKEIS AND TRANSPORTED TO A LICENSED, THEO-PARTY LOCATION FOR TESTING AND DISPOSAL.
 CONSTRUCTION STAVING. CONSTRUCTION STAVING. CONSTRUCTION OF EXEMPTIATION CONTROL, MESSINES. THE INSTALLINTON OF EROSION AND SEDMENTATION CONTROL. INSTALLINTON OF EROSION AND SEDMENTATION CONTROL. 	6. IN ACCREMANCE WITH THE PROJECT SPECTROATION, PERMANENT STREILZATION OF OPEN SOLL SIRPACES WILL BE INPLDATED WITHIN SEEN (1) DIARS HERE DEBADIE OF ORDIGATION ACTIVITIES HAVE THREE TRADEMENTS' CESSED, INVESS WELTHER PROHEITS SEED GRAINATION, IN WINCH CASE TRADEMENT SPECTRATING WELE ARE INVESTIGATED AND HERE WECHTER PROHEITS
WESHERS MLL, INCLUDE BUT ARE NOT LIMITED TO SLIT FENCE, FILTER SCOCS, IN EFT PROTECTION, CONSTRUCTION ENTRANCES, ETC. • REPEARTION OF STAGING AND LATIONINA JAEGIS. • CLEARINA AND GOBBING, WHERE REQUIRED.	7. WHERE NECESSARY, IN ACCORPANCE WITH THE PROLECT SPECIFICATIONS, SUTHALE TOPSOLL, SEEDAED PREPARATION, AND WATER SHALL BE PROVIDED FOR EFFECTIVE ESTABLISHMENT OF VEGETATIVE COVER.
 SWI CUT PAREMENT. MARK OUT ALL UTUTIES WITHIN THE PROJECT CORRUDOR. 	8. THE CONSTRUCTION CONTRACTOR SHALL KEEP ALL PARED ROADWAYS CLEAN OF POSSIBLE CONSTRUCTION DEBRIS.
• ПЕКИЗНИК АНД БЕХАМЛОК, МОЛЦОИК ТЕЛИРОВАРТ SHORING. • SPICE/PULL THROUGH "VALIT INSTALLATION, BACK FILL AND FLOWABLE FILL FLACEMENT, AND ТЕМРОВАРТ РАКЕМЕЛТ/LANDSSAPE БЕТСТАРАТИИ	 INSECT AND MANTAN TEMPORARE REGISTION AND SEDMENTATION CONTROLS UNTL RESIDENTION HAS BEEN DETEMINED TO BE EFFECTIVE AS EFFED RE OVERCONDENTION TO THE CIDEPT GENERAL PERMIT FOR THE DISCHARGE OF STORMANER AND DETAMINED NO SETEMITENS ASSOCIATED MILL FORSTRUCTION ACTIVITIES.
 COMMONGANCE VALIT INSTALATION, BICK FILL AND FLOWBELE FILL PLACENENT, AND TEMPONART PANEMENT/JANDSCAPE RESTORATION. COLTE MAN INSTALATION, FLOWBLE FILL PLACENENT, AND TEMPONART PAREMENT RESTORATION. CHELE MERICH DIG (SEE SEGURI 1.2). FINUL OF CHERCH DIG (SEE SEGURI 1.2). 	
 HNML PARABATIN RESIDEATION FRAMORE ALL ERGOSION AND SEDIMENTATION CONTROLS AND CLEAN UP ONCE CONSTRUCTION AREAS HAVE BEEN DEEMED PERMANENTLY STREPLICED. FILE "NOTCE OF TERMANENT FORM". 	
12 NORWALK RIVER HDD SUGGESTED SUB-CONSTRUCTION SEQUENCE	
THE FOLLOWING SUCRESTED SEQUENCE OF HORIZONFLU DRECTIONAL DRELING (HOD) AND TRANSIASSION LINE INSTIMUTATION ACTIVITIES IS PROJECTED BASED LIPON PROMEETING JUGGENERT AND BEST MANAGAMEN PACTICIES. THE CONTRACTOR MAY ELECT TO ALTER THE SEQUENCING TO BEST MEET THE CONSTRUCTION SCHEDULL, THE DUSTING SITE ACTIVITIES, WEATHER CONDITIONS, AND UNFORESEEN CONDITIONS.	
 CONDUCT A FRE-CONSTRUCTION METHING TO RECOGNING AND RECOMMENDIAL CONTROL MASINESS. THE METHIC AS INCLUS AND THE PERSION, AND SEDMENTION CONTROL MASINESS. THE METHIC AS INCLUS AND THE PERSION, AND SEDMENTION CONTROL MESSINESS. THE OWNERD AT THIS EVERNMENT AND CONTROL RESPONDING SEDMENT OF THE DIREG PRESION. AND SEDMENTION CONTROL RESPONDING SEDMENT OF THE DIREG PRESION. AND SEDMENTION CONTROL RESPONDING SEDMENT OF THE DIREG PRESION. AND SEDMENTION CONTROL MESSINES. THE ANTERNA STATISTICATION RESPERSION AND SEDMENTION CONTROL RESPONDING SEDMENT OF THE DIREG PRESION. AND SEDMENTION MESSINES. THE CONTRESS PRESION AND SEDMENTION RESPERSION. EVERNME STATISTICATION MESSINES. FOR THE PRESION. AND SEDMENTION REQUERS THE DIREG PROJECT SHULE RECOVERS POLY DIAL TITLIES WITHIN THE FROMES. THE CONTRESS PRESIDE AND CONTROL MESSINES. FREZIME STATISTICATION MESSINES. AND CONTROL MANAL CLARING AND CRUBBING TO NET ALL THE RECOVERS PRESIDES. AND CONTROL MESSINES. AND CONSTRUCTION NETWORK. EVERT AND SEDMENTION CONTROL MESSINES. AND CONSTRUCTION STAWANG. ITTLE: HE TREPORTARY RESEMENT TO CONDUCT FISING, STAGNIC AND REPRISE STATISTICATION STAWANG. EVERT AND SEDMENTION CONTROL MESSINES. AND CONSTRUCTION STAWANG. ITTLE: HE TREPORTARY RESEMENT TO CONDUCT FISING, STAGNIC AND REPRISE STATISTICATION STAWANG. EVERT AND STATISTICATION STATISTICATION STAWANG. EVERT AND STATIS	

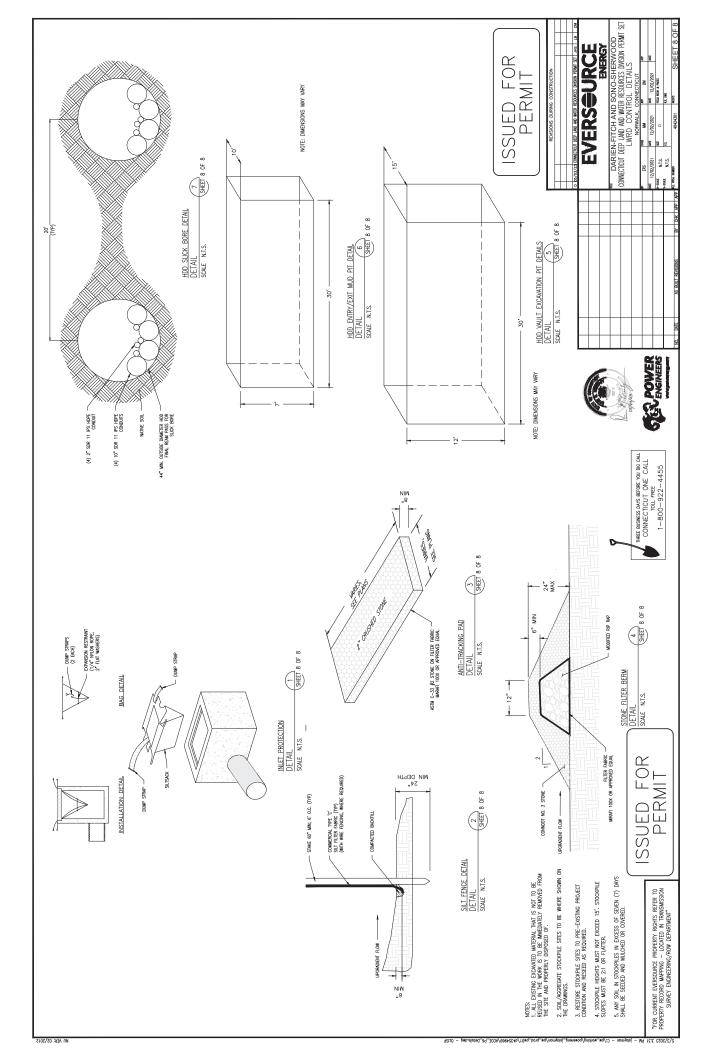














portal.ct.gov/DEEP

Affirmative Action/Equal Opportunity Employer

LWRD Work Commencement Form

To: <u>DEEP.LWRDRegulatory@ct.gov</u> or Regulatory Section Department of Energy and Environmental Protection Land & Water Resources Division 79 Elm Street Hartford, CT 06106-5127

Licensee Name:	The Connecticut Light and Power Company d/b/a Eversource Energ	
Municipality in which	1 the project is occurring:	Norwalk
DEEP License No(s):	202304621-SDFTW	

CONTRACTOR(s):

# 1 Name:		
Address:		
Telephone:		
E-mail:		
# 2 Name:		
Address:		
-		
E-mail:		
# 3 Name:		
Address:		
-		
E-mail:		
	(s) received a copy d approved plans:	
EXPECTED DA	TE OF COMMENCEMENT OF WORK:	
EXPECTED DA	ATE OF COMPLETION OF WORK:	
LICENSEE:		
	(Signature)	(Date)



portal.ct.gov/DEEP

Affirmative Action/Equal Opportunity Employer

Compliance Certification Form

The following certification must be signed by the licensee working in consultation with a Connecticut-licensed design professional and must be submitted to the address indicated at the end of this form within ninety (90) days of completion of the authorized work.

1. Licensee Name: The Connecticut Light and Power Company d/b/a Eversource Energy	r			
DEEP License Number(s): 202304621-SDFTW				
Municipality in which project is occurring: Norwalk				
2. Check one:				
(a) I certify that the final site conditions and / or structures are in general conformance with the approve site plans". Identify and describe any deviations and attach to this form.	d			
(b) The final site conditions and / or structures are not in general conformance with the approved site plans. The enclosed "as-built" plans note the modifications".				
3. "I understand that any false statement in this certification is punishable as a criminal offence under section 53a- 157b of the General Statutes and under any other applicable law."				
137b of the General Statutes and under any other applicable law.				
Signature of Licensee Date				
Name of Licensee (print or type)				
Signature of CT-Licensed Design Professional Date				
Name of CT-Licensed Design Professional (print or type)				
Professional License Number (if applicable) Affix Stamp Here				
 As-built plans shall include: elevations or tidal datums, as applicable, and structures, including any proposed elevation views and cross sections included in the approved license plans. Such as-built plans shall be the original ones and be signed and sealed by an engineer, surveyor or architect, as applicable, who is licensed in the State of Connecticut. 				
• The Licensee will be notified by staff of the Land and Water Resources Division (LWRD) if further compliance revie is necessary. Lack of response by LWRD staff does not imply compliance.	W			
Submit this completed form to :				
DEEP.LWRDRegulatory@ct.gov or Regulatory Section				
Department of Energy and Environmental Protection				
Land & Water Resources Division 79 Elm Street				
Hartford, CT 06106-5127				