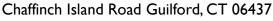
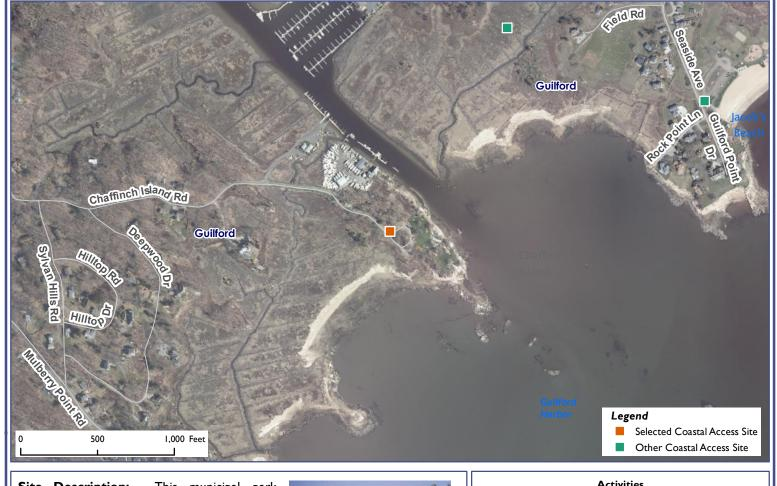
Connecticut Coastal Access Guide

Chaffinch Island Park





Site Description: This municipal park suitable for passive recreational use with few facilities. Site offers views of the mouth of the West River, Long Island Sound and Faulkner's Island.







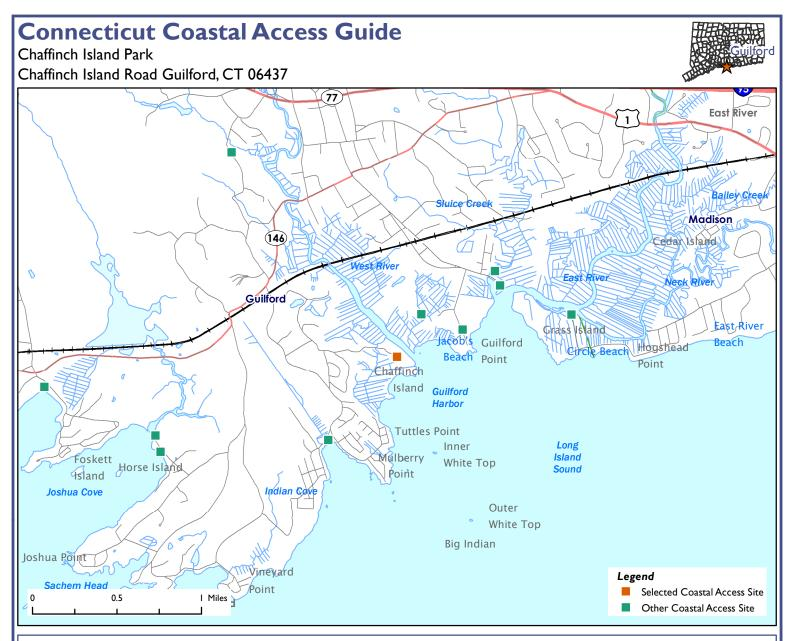
Activities				
🚹 Bird & Wildli	fe YES	à.	Supervised Swimming	NO
À Crabbing	YES	36	Unsupervised Swimming	NO
对 Fishing	YES		SCUBA Diving	NO
Shellfishing	NO	耕	Historic/Cultural Interest	NO
🐕 Trails	NO	¥	Waterfowl Hunting	NO
🔥 Walkways	NO			
Facilities				
ttt. Access Pier	NO	Ġ.	Handicapped Access	YES
🏊 Boat Launch	Ramp NO	¥	Nature Center/Museum	NO
🚓 Car-top Boat	Access NO	吾	Picnic Area	YES
🔥 Camping	NO	æ	RV Camping	NO
Food Conces	sion NO	ŧŧ	Sanitary Facilities (Seasonal)	YES
Environmental Setting				
Bluff, Escarpn	nent NO		On Long Island Sound	YES
🔒 Harbor Setti	ng YES	<u></u>	Rocky Shore	NO
🧦 Intertidal Flat	YES	2	Sandy Beach	YES
🔬 Island	NO	Ľ	Tidal River	YES
业 Tidal Wetland	YES	L	Lighthouse	NO
Parking: Parking Lot F			e: NO	



CONNECTICUT DEPARTMENT OF ENERGY & ENVIRONMENTAL PROTECTION 79 ELM STREET HARTFORD, CT 06106-5127

EXPLORE CONNECTICUT'S SHORE





Latitude: 41.265685 Longitude: -72.676598

Directions:

From the East: Take I-95 South to exit 58. Turn left off the exit onto Route 77 South (Church Street). Travel south on Route 77 for approximately 0.8 miles to the center of Guilford. Turn right onto Broad Street and then take a quick left onto Whitfield Street driving around the Guilford Town Green. Continue south on Whitfield Street for approximately 0.2 miles. Turn right onto Route I46 (Water Street) and travel approximately I mile. Turn a slight left onto Mulberry Point Road. Travel on Mulberry Point Road for approximately 0.5 miles. Turn left onto Chaffinch Island Road. Travel approximately 0.7 miles to the end of Chaffinch Island Road where Chaffinch Island Park is located.

From the West: Take I-95 North to exit 58. Travel for approximately 0.3 miles and turn right off the exit onto Route 77 South (Church Street). Travel south on Route 77 for approximately 0.8 mile to the center of Guilford. Turn right onto Broad Street and then take a quick left onto Whitfield Street driving around the Guilford Town Green. Continue south on Whitfield Street for approximately 0.2 miles. Turn right onto Route 146 (Water Street) and travel approximately 1 mile. Turn a slight left onto Mulberry Point Road. Travel on Mulberry Point Road for approximately 0.5 miles. Turn left onto Chaffinch Island Road. Travel approximately 0.7 miles to the end of Chaffinch Island Road where Chaffinch Island Park is located.



Additional Site Information: Town of Guilford 32 Church Street Guilford, CT 06437 http://www.ci.guilford.ct.us/

General Questions or Comments: Land and Water Resources Division Phone: (860) 424-3019 Email: coastal.access@ct.gov www.ct.gov/deep



CONNECTICUT DEPARTMENT OF ENERGY & ENVIRONMENTAL PROTECTION 79 ELM STREET HARTFORD, CT 06106-5127

EXPLORE CONNECTICUT'S SHORE



Updated: May 2022