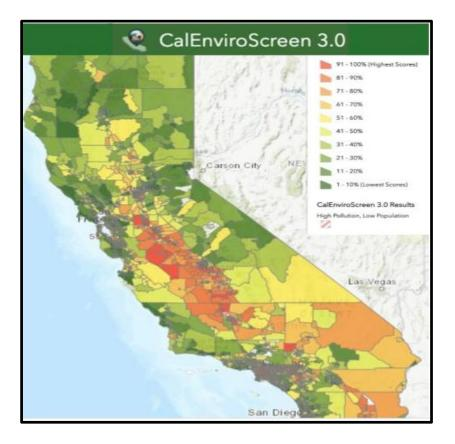
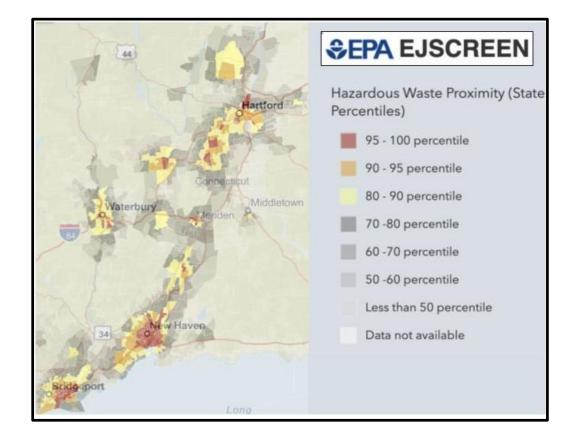
EJ Mapping Tool Subcommittee Equity & EJ Working Group

Subcommittee Members Marianne Engelman Lado Mark Mitchell Brenda Geer Orlando Velazco

EJ Mapping Tools

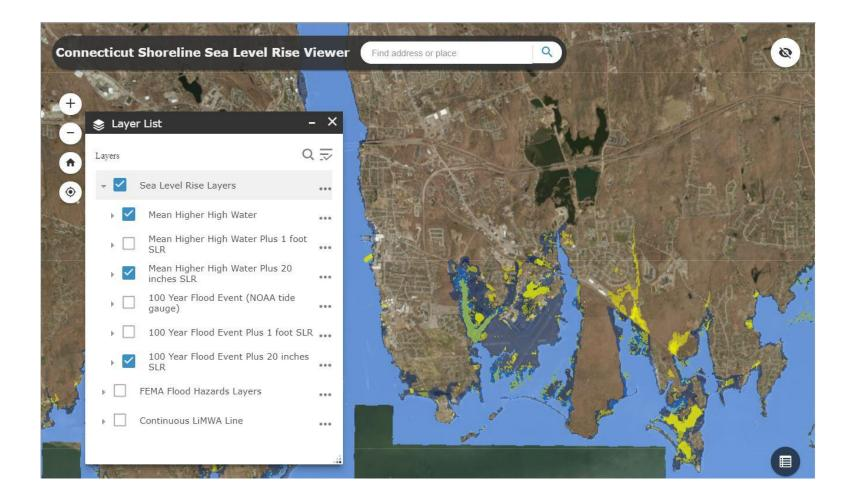




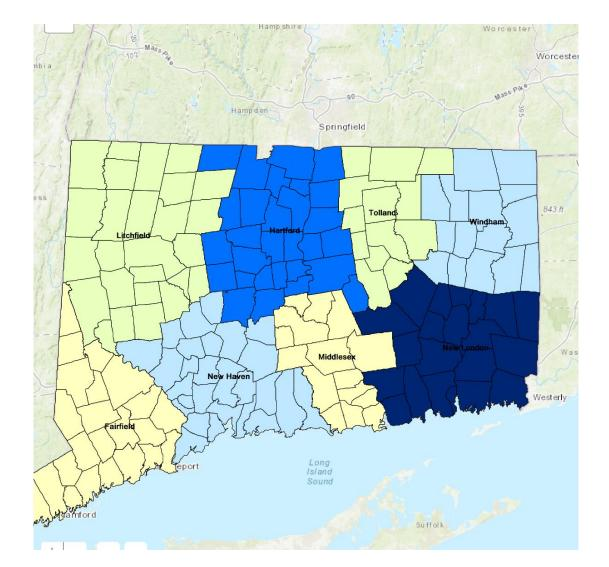
Purposes

- Assess vulnerabilities of communities to climate change
- Visually represent relative vulnerabilities
- Use in planning & decision-making
 - Assess cumulative impacts
 - Resource allocation
- Use in implementation

Pre-existing Mapping Tools Available Now



CT Public Health Data Explorer



Subcommittee Goals

- Ensure use of tools by GC3 Working Groups to integrate equity consideration into development of recommendations
- Develop recommendation for the creation of a robust tool to represent vulnerabilities of the state's communities for use in future planning at state and local levels and for the implementation of GC3 recommendations

Status of Subcommittee Work

Workplan:

- Assess & coordinate use of tool by GC3 workgroups
 - Assess availability of data and tools now to assess vulnerability
 - Ensure use
- Webinar/public presentation on mapping tool
 - Fundraising potential
- Developing recommendation for GC3
 - Analyze gaps w/current tools
 - Recommendation for robust, integrated tool