State Historic Preservation Office



### **CULTURAL RESOURCES INVENTORY - LANDSCAPES \* OLMSTED PROJECT COVER SHEET**

Please submit completed form to: Architectural Survey Coordinator
State Historic Preservation Office, Connecticut Department of Economic and Community Development
450 Columbus Boulevard, Suite 5, Hartford, CT 06103

I	PROPERTY NAME (Current/Historic)						
D E	Hartford Road						
N	COUNTY	TOWN/CITY	VILLAGE				
T I	Hartford	Manchester					
F	JOB NUMBER						
C	Primary: 02248 Related Job Numbers: 00196						
A T	Landscape Type						
ı	☑ Park, Parkway, Recreation Area. Scenic Reservation						
O N	☐ City/Regional Plan, Improvement Project						
	□ Subdivision, Suburban Community						
	□ College/School Campus						
	☐ Grounds of Residential Institution						
	☐ Grounds of Public Building						
□ Private Estate / Homestead □ Cemetery / Burial Lot / Memorial / Monument							
	☐ Country Club / Resort, Hotel, Club						
	☐ Grounds of Church						
	☐ Arboretum, Garden						
	□ Exhibition, Fair						
	☐ Miscellaneous						
	DATE OF ORIGINAL PROJECT: 1898-189	99					
	SUBSEQUENT PROJECTS:						

State Historic Preservation Office



## CULTURAL RESOURCES INVENTORY - LANDSCAPES \* OLMSTED PROJECT COVER SHEET

Please submit completed form to: Architectural Survey Coordinator
State Historic Preservation Office, Connecticut Department of Economic and Community Development
450 Columbus Boulevard, Suite 5, Hartford, CT 06103

	DESIGNER(S) (primary)	
	□ Frederick Law Olmsted, Sr.	
	□ John Charles Olmsted	
	□ Frederick Law Olmsted, Jr.	
	☐ Other firm member(s):	
	☑ Other notes: Olmsted Brothers Landscape Architects	
	Other Designers (prior to or following Olmsted project):	
	Repositories consulted with source materials	
	⊠ Frederick Law Olmsted National Historic Site, Olmsted Archives (online albums)	
	☑ Library of Congress	
	☑ Olmsted Online (OlmstedOnline.org)	
	□ National Archives and Record Administration	
	□ Connecticut State Library	
	☐ Hartford History Center	
	☑ Other: Olmsted Legacy Trail Connecticut	
l		

#### Observations regarding features characteristic of Olmsted firm design

In 1898, Howell Cheney and John Davenport Cheney, members of the family operating the Cheney Brothers silk manufacturing company, the first of its kind in America, commissioned the Olmsted Brothers Landscape Architects to design road improvements for a section of the Hartford Road that included the area where several family members owned homes. The firm prepared designs in plan, profile, and cross-section that indicated improvements to the layout, alignment, and aesthetics of the road as it passed their homestead tract known as Great Lawn. The Olmsted Brothers proposed the roadway be reconfigured and surfaced with trap rock, fine screenings, and binding gravel. The surfacing type was a modern improvement that allowed for the use of natural turf slopes rather than curbs along the edge of the road, but very expensive. The plans prepared by the firm straightened the section of road from a crooked alignment to one with smooth curves edged by sloped turf edges protecting a pedestrian sidewalk. Grading plans were a key element of the plans, along with recommendations for removal of some trees and planting of others. The firm was later asked for conceptual drawings for a stone bridge.

State Historic Preservation Office



### **CULTURAL RESOURCES INVENTORY - LANDSCAPES \* OLMSTED PROJECT COVER SHEET**

Please submit completed form to: Architectural Survey Coordinator
State Historic Preservation Office, Connecticut Department of Economic and Community Development
450 Columbus Boulevard, Suite 5, Hartford, CT 06103

Today, the road extends through the Cheney Brothers National Historic District. It remains consistent in terms of layout as it passes the complex and extends toward South Main Street. The road has been resurfaced with asphalt and pedestrian circulation altered, but the short segment of road possesses sufficient integrity to the Olmsted design to convey its historic associations.

State Historic Preservation Office



### **CULTURAL RESOURCES INVENTORY - LANDSCAPES**

Please submit completed form to: Architectural Survey Coordinator
State Historic Preservation Office, Connecticut Department of Economic and Community Development
450 Columbus Boulevard, Suite 5, Hartford, CT 06103

ا ر	PROPERTY NAME (Current/Historic) Hartford Road (Job #02248)								
D E	COUNTY	TOWN/CITY	VILLAGE						
N	Hartford	Manchester	VILLAGE						
T	STREET AND NUMBER (and/or location)								
ı	Hartford Road – Between West Center Stre	et and South Main Street							
F	OWNER(S) □ PRIVATE ⋈ MUNICIPAL □ STATE □ FEDERAL □ TRIBAL □ EASEMENT								
I	The road is owned and maintained by the state								
С	LAT/LONG COORDINATES ⊠ Center Point □ Polygon								
A T	41.764393, -72.525499								
<u>'</u>	PARCEL INFORMATION Acres: PID(s): N/A MBLU(s): N/A								
0	USE (Present)	(Historic)							
N	Public road	Public road							
	SURVEY TYPE								
		Intensive-Level							
D	LANDSCAPE TYPE (Check all that apply)  ☑ Designed ☐ Vernacular ☐ Cultural/Ethnographic ☐ Agricultural ☒ Linear ☒ System/Multi-Site								
E S	☐ Residential ☐ Commercial ☐ Industria								
C	☐ Park- Active Recreation ☐ Park-Pass	ive Recreation or Commemora	tive						
R	☐ Other – specify:								
ı	<b>DATE OR PERIOD</b> (Include source of date 1898-1899 (Olmsted Research Guide Onlin								
Р	,	•	II						
T	<b>DESIGNERS</b> (Entities that created, designed Olmsted Brothers Landscape Architects	ed, constructed, or snaped the	landscape)						
0									
N	DESIGN SCOPE (For designed landscapes	s, explain what work was comm	nissioned.)						
	Plans for the redesign of a ¼-mile section of	of Hartford Road, including desi	gns for a stone bridge						
	LOCATION OF DRAWINGS/IMAGES/SOU Frederick Law Olmsted National Historic Si								
	VISUAL ASSESSMENT SUMMARY (Chec		to key features of this landscape. If						
	attaching descriptive narrative, consider the		e key leatures of this failuscape. If						
		,							
	□ Layout & Spatial Relationships (road,     □ Circulation (road and well) elignments)	•							
	<ul><li>☑ Circulation (road and walk alignments)</li><li>☑ Topography (grading for road and to see</li></ul>		age (stormwater management) ngs/Structures/Objects (bridge)						
	<ul><li>☑ Plantings/Vegetation (tree plantings)</li></ul>		ational Space						
	☐ Views & Vistas	☐ Other:							
	☐ Boundaries The two-lane, two-way, asphalt-naved road	☐ Desig							
	The two-lane, two-way, asphalt-paved road winds through a mixed use area that includes Great Lawn, a property that contains several historic homes associated with the Cheney family. The section designed by the								
	Olmsted firm extends from a stone bridge to the intersection with South Main Street.								

State Historic Preservation Office



### **CULTURAL RESOURCES INVENTORY - LANDSCAPES**

Please submit completed form to: Architectural Survey Coordinator
State Historic Preservation Office, Connecticut Department of Economic and Community Development
450 Columbus Boulevard, Suite 5, Hartford, CT 06103

C	EXISTING CONDITION    Decognizable       Not Extent/Not Decognizable								
0	☐ Recognizable ☐ Not Extant/Not Recognizable  Changes: The road has been repayed and associated pedestrian circulation altered.								
N	Changes: The road has been repaved and associated pedestrian circulation altered								
D									
ı	POTENTIAL THREATS								
Т	☐ None Known ☐ ☐ Infrastructure Imp				Adjacent Development				
ı	□ Vandalism □ Overuse ☑ Deferred Maintenance □ Invasive Vegetation								
0	□ Environmental – specify: □ Other – specify:								
N									
Е	SETTING (One sentence description)								
N	The road passes through a mixed-use area of the town of Manchester								
V	VEGETATION								
ı	☐ Maintained Open Land ☐ Natural Open Land ☐ Woodland/Forest ☐ Wetland ☐ Specimen Plants								
R	☐ Other – specify:								
0	SLOPE								
N	<ul> <li>☑ Level/Nearly Level ☐ Moderate Slope ☐ Steep Slope ☐ Elevation (ASML): 130'</li> <li>CONNECTICUT PHYSIOGRAPHIC PROVINCE (Eco-Region)</li> </ul>								
M									
E	□ Northwest Highlands □ Western Uplands □ Western Coastal Slope ☒ Central Valley								
N	□ Eastern Coastal Slope □ Eastern Uplands								
Т	Soil Description: Varied, largely urban,	soil types.							
Н	SUMMARY (Provide a brief overview in	n this space.	More detailed narrative of	can t	pe attached.)				
ı	Olmsted Brothers Landscape Architects prepared plans for Howell and John Davenport Cheney in								
S	1898-1899 to improve a short section of								
Т	prepared plans, profiles, and cross-sec								
0	curves and grading to establish commo								
R	Tree plantings and clearing of vegetation similar to the designed layout today, also								
Υ	NATIONAL REGISTER RECOMMEND		Entered by: Liz						
	☐ Recommended Eligible (Criterion ☐				•				
	Explanation: Manchester Historic Distr								
	NR Listed: ⊠ District-Contributing □ [								
R		ODCANIZA	TION		DATE				
	NAME	ORGANIZA	NI ION						
Е	NAME Liz Sargent and Maeve Corcoran	Red Bridge			December 2021				
E P	Liz Sargent and Maeve Corcoran				December 2021				
	Liz Sargent and Maeve Corcoran  ADDRESS	Red Bridge	Group		December 2021				
Р	Liz Sargent and Maeve Corcoran	Red Bridge	Group		December 2021				
Р О	Liz Sargent and Maeve Corcoran  ADDRESS 2100 Green Street, San Francisco, Ca  PHOTOGRAPHER	Red Bridge	Group  3  DATE		Permission to use				
P O R T E	Liz Sargent and Maeve Corcoran  ADDRESS 2100 Green Street, San Francisco, Ca	Red Bridge	Group 3						
P O R T E D	Liz Sargent and Maeve Corcoran  ADDRESS 2100 Green Street, San Francisco, Ca  PHOTOGRAPHER Liz Sargent	Red Bridge	Group  3  DATE		Permission to use				
P O R T E D B	Liz Sargent and Maeve Corcoran  ADDRESS 2100 Green Street, San Francisco, Ca  PHOTOGRAPHER Liz Sargent  SURVEY METHOD	Red Bridge	Group  3  DATE November 15, 2021	⊠ ph	Permission to use otographs (public domain)				
P O R T E D	Liz Sargent and Maeve Corcoran  ADDRESS 2100 Green Street, San Francisco, Ca  PHOTOGRAPHER Liz Sargent	Red Bridge	Group  3  DATE November 15, 2021	⊠ ph	Permission to use otographs (public domain)				
P O R T E D B Y	Liz Sargent and Maeve Corcoran  ADDRESS 2100 Green Street, San Francisco, Ca  PHOTOGRAPHER Liz Sargent  SURVEY METHOD	Red Bridge lifornia 94123	Group  3  DATE  November 15, 2021  Windshield □ Digital Re	⊠ ph	Permission to use otographs (public domain)				

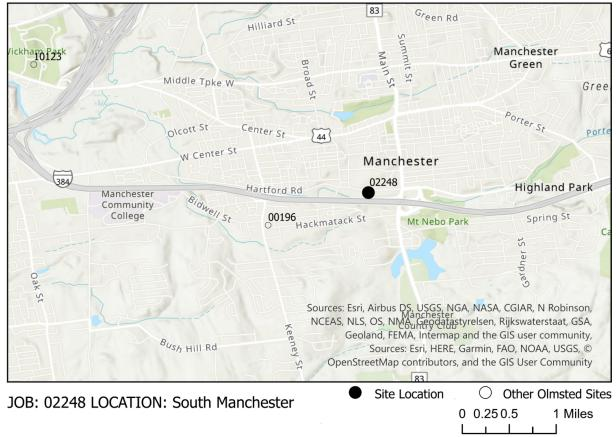
☐ Historical Narrative of Property

☐ References

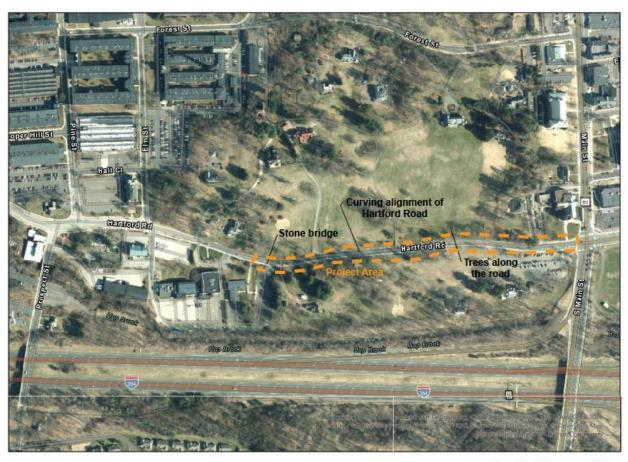
☐ Narrative Description of Property

CONTINUATION SHEET Hartford Road (#02248) / Hartford Road between West Center and South Main **Streets** 

#### **GRAPHICS**

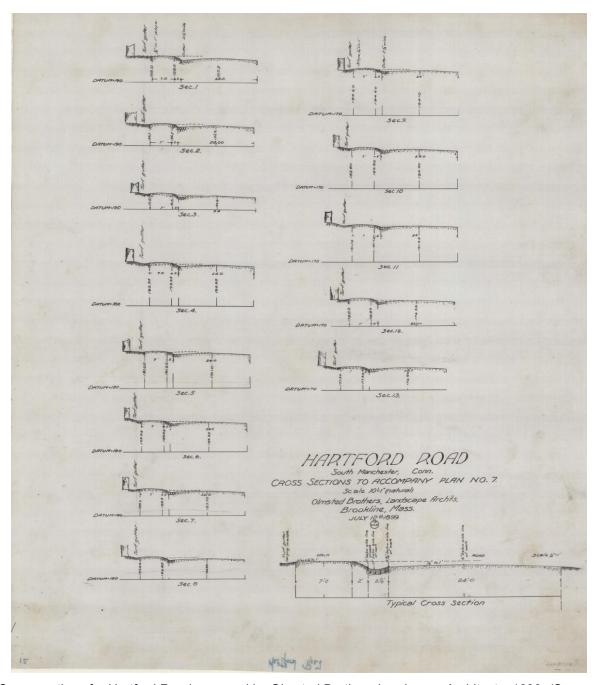


CONTINUATION SHEET Hartford Road (#02248) / Hartford Road between West Center and South Main Streets



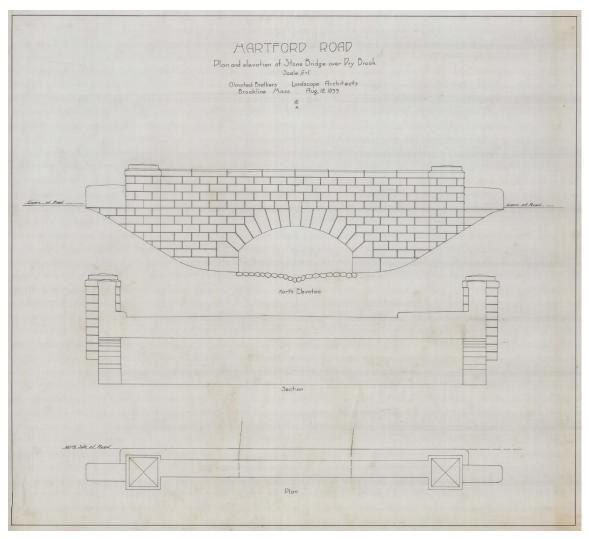
JOB: 02248 LOCATION: Manchester PROJECT: Hartford Road

CONTINUATION SHEET Hartford Road (#02248) / Hartford Road between West Center and South Main Streets



Cross sections for Hartford Road prepared by Olmsted Brothers Landscape Architects, 1899. (Source: courtesy of Frederick Law Olmsted National Historic Site)

CONTINUATION SHEET Hartford Road (#02248) / Hartford Road between West Center and South Main Streets



Conceptual design for a bridge crossing of a dry creek along Hartford Road prepared by Olmsted Brothers Landscape Architects, 1899. (Source: courtesy of Frederick Law Olmsted National Historic Site)

CONTINUATION SHEET Hartford Road (#02248) / Hartford Road between West Center and South Main Streets



View west along Hartford Road as it spans the stone bridge conceptualized by Olmsted Brothers Landscape Architects. (All photographs taken by authors in 2021 unless otherwise noted)



View north of the stone bridge conceptualized by Olmsted Brothers Landscape Architects.

CONTINUATION SHEET Hartford Road (#02248) / Hartford Road between West Center and South Main Streets



View west along Hartford Road as it follows the curvilinear alignment and grades proposed by Olmsted Brothers Landscape Architects.



View west along Hartford Road as it passes the Cheney Brothers National Historic Landmark District.