## Department of Economic and Community Development



State Historic Preservation Office

## CULTURAL RESOURCES INVENTORY – LANDSCAPES \* OLMSTED PROJECT COVER SHEET

Please submit completed form to: Architectural Survey Coordinator State Historic Preservation Office, Connecticut Department of Economic and Community Development 450 Columbus Boulevard, Suite 5, Hartford, CT 06103

Ι	PROPERTY NAME (Current/Historic)							
D E	State Capitol Grounds							
N T I	COUNTY	TOWN/CITY	VILLAGE					
	Hartford	Hartford						
F	JOB NUMBER							
I C	Primary: 00613 Related Job Numbers: 00801							
A T	Landscape Type							
·	Park, Parkway, Recreation Area. Scenic Reservation							
O N	City/Regional Plan, Improvement Project							
N								
College/School Campus								
<ul> <li>□ Grounds of Residential Institution</li> <li>⊠ Grounds of Public Building</li> </ul>								
								Private Estate / Homestead
	<ul> <li>Cemetery / Burial Lot / Memorial / Monument</li> <li>Grounds of Commercial / Industrial Building</li> <li>Country Club / Resort, Hotel, Club</li> <li>Grounds of Church</li> <li>Arboretum, Garden</li> </ul>							
	□ Exhibition, Fair							
	DATE OF ORIGINAL PROJECT: 1870s							
	SUBSEQUENT PROJECTS: 1895							

## Department of Economic and Community Development



State Historic Preservation Office

## CULTURAL RESOURCES INVENTORY – LANDSCAPES \* OLMSTED PROJECT COVER SHEET

Please submit completed form to: Architectural Survey Coordinator State Historic Preservation Office, Connecticut Department of Economic and Community Development 450 Columbus Boulevard, Suite 5, Hartford, CT 06103

	DESIGNER(S) (primary)					
	Frederick Law Olmsted, Sr.					
	John Charles Olmsted					
	□ Frederick Law Olmsted, Jr.					
<ul> <li>Other firm member(s):</li> <li>Other notes:</li> <li>Other Designers (prior to or following Olmsted project):</li> </ul>						
				Repositories consulted with source materials		
					☑ Frederick Law Olmsted National Historic Site, Olmsted Archives (online albums)	
	⊠ Library of Congress					
	⊠ Olmsted Online (OlmstedOnline.org)					
	National Archives and Record Administration					
	Connecticut State Library					
	Hartford History Center					
	□ Other:					

#### Observations regarding features characteristic of Olmsted firm design

The Olmsted firm was hired in the 1870s to develop plans for the Connecticut State Capitol Grounds as the site overlooking Bushnell Park was developed based on the relocation of Trinity College. The firm prepared drawings for siting the building, grading, and providing circulation features to access the building.

The property today retains the primary layout as proposed by the Olmsted firm, although parking has been added along the main road leading around the north, west, and south of the building. The oval turnaround south of the building has been removed, while pedestrian paths east of the building have been partially modified. The grades continue to reflect the work completed by the Olmsted firm. Tree plantings may also still survive from the original design.

## Department of Economic and Community Development

State Historic Preservation Office

## Connecticut

## CULTURAL RESOURCES INVENTORY – LANDSCAPES

Please submit completed form to: Architectural Survey Coordinator State Historic Preservation Office, Connecticut Department of Economic and Community Development 450 Columbus Boulevard, Suite 5, Hartford, CT 06103

Ι	PROPERTY NAME (Current/Historic)							
D	Connecticut State Capitol Grounds (Job #00613)							
Е	COUNTY	TOWN/CITY	VILLAGE					
Ν	Hartford	Hartford						
Т	STREET AND NUMBER (and/or location)							
I	Trinity Street and Capitol Avenue							
F	OWNER(S)							
I								
С	LAT/LONG COORDINATES I Center Point Polygon							
A	41.764358, -72.682262							
Т	PARCEL INFORMATION           Acres: 16.04         PID(s):         MBLU(s): 418001003, 418001002, 418001004							
			501002, 410001004					
O N	USE (Present)(Historic)Government administrationGovernment administration							
	SURVEY TYPE							
	⊠ Reconnaissance-Level □ Intensive-Level							
D	LANDSCAPE TYPE (Check all that apply)							
Е	🛛 Designed 🗆 Vernacular 🗆 Cultural/Et							
S	Residential     Commercial     Industria							
С	Park- Active Recreation      Park-Passive Recreation or Commemorative							
R	Other – specify: Institutional DATE OR PERIOD (Include source of date							
Ι	1870s; 1895-1896 (Olmsted Research Guid	/						
P	<b>DESIGNERS</b> (Entities that created, designed, constructed, or shaped the landscape)							
Т	F.L. Olmsted firm	su, constructed, or snaped the	lanuscape)					
і О								
N	DESIGN SCOPE (For designed landscapes	s, explain what work was comn	nissioned.)					
	Site plan for the State Capitol grounds that included circulation, grading, and plantings							
	LOCATION OF DRAWINGS/IMAGES/SOU							
	Frederick Law Olmsted National Historic Site; Library of Congress, Hartford History Center							
		VISUAL ASSESSMENT SUMMARY (Check boxes for the qualities that are key features of this landscape. If						
	attaching descriptive narrative, consider these categories.)							
	☐ Layout & Spatial Relationships (siting of building, circulation) ☐ Water Features							
	☑ Circulation (access drive and walks)							
	<b>Topography</b> (grading to establish plinth	for building)	lings/Structures/Objects					
	☑ Plantings/Vegetation (tree plantings)		eational Space					
	☑ Views & Vistas (commanding view to ar ☐ Boundaries							
	□ Boundaries		gn Style: Picturesque					

Forms containing sensitive Information may be withheld from public disclosure (CGS 1-210)

State Historic Preservation Office

# Connecticut

## CULTURAL RESOURCES INVENTORY – LANDSCAPES

Please submit completed form to: Architectural Survey Coordinator State Historic Preservation Office, Connecticut Department of Economic and Community Development 450 Columbus Boulevard, Suite 5, Hartford, CT 06103

C O N	EXISTING CONDITION Recognizable Not Extant/Not Recognizable Changes: Parking has been added, and an oval turnaround south of the building has been removed							
D I T I O N	POTENTIAL THREATS         □ None Known       □ Infrastructure Improvements       ⊠ Onsite Development       ⊠ Adjacent Development         □ Vandalism       □ Overuse       □ Deferred Maintenance       □ Invasive Vegetation         □ Environmental – specify:       □ Other – specify:							
E N	SETTING (One sentence description) The State Capitol is set within downtown Hartford							
V I R	VEGETATION         ⊠ Maintained Open Land       □ Natural Open Land       □ Woodland/Forest       □ Wetland       ⊠ Specimen Plants         □ Other – specify:							
O N	SLOPE □ Level/Nearly Level ⊠ Moderate Slope □ Steep Slope Elevation (ASML): 83'							
M E N T	M       CONNECTICUT PHYSIOGRAPHIC PROVINCE (Eco-Region)         E       □ Northwest Highlands       □ Western Uplands       □ Western Coastal Slope       □ Central Valley         N       □ Eastern Coastal Slope       □ Eastern Uplands							
H I S T O R	<b>SUMMARY</b> (Provide a brief overview in this space. More detailed narrative can be attached.) The State Capitol was sited at the edge of Hartford's Bushnell Park, for which the Olmsted firm consulted on site plans prepared by Jacob Weidenmann, as well as the grounds of the building. The park is the oldest publicly-funded park in the United States. The Olmsted firm devised site plans for the State Capitol Grounds, which replaced the original site of Trinity College, that addressed grading, circulation, layout, and plantings between the late 1870s and mid-1890s.							
Y	NATIONAL REGISTER RECOMMENDATION       Entered by:         □ Recommended Eligible (Criterion □ A □ B □ C □ D)       □ Not Eligible       □ Not Evaluated         Explanation: Connecticut State Capitol National Historic Landmark; landscape contributes       □ NR Listed: ☑ District-Contributing □ District-Non-Contributing □ Individual □ Insufficient Documentation							
R E P O R T E	NAME Liz Sargent and Maeve Corcoran	ORGANIZA Red Bridge	-	DATE December 2021				
	ADDRESS 2100 Green Street, San Francisco, California 94123							
	PHOTOGRAPHER Liz Sargent		<b>DATE</b> September 16, 2021	☑ Permission to use photographs (public domain)				
D B Y	SURVEY METHOD							

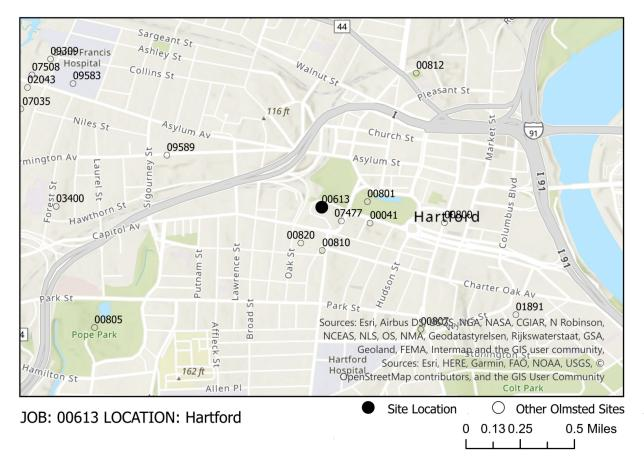
## ATTACHMENTS (Include the following items in the PDF)

 $\boxtimes$  Location Map  $\boxtimes$  Site Map  $\boxtimes$  Photographs with captions  $\boxtimes$  Historic Images (if applicable)  $\square$  Narrative Description of Property  $\square$  Historical Narrative of Property  $\square$  References

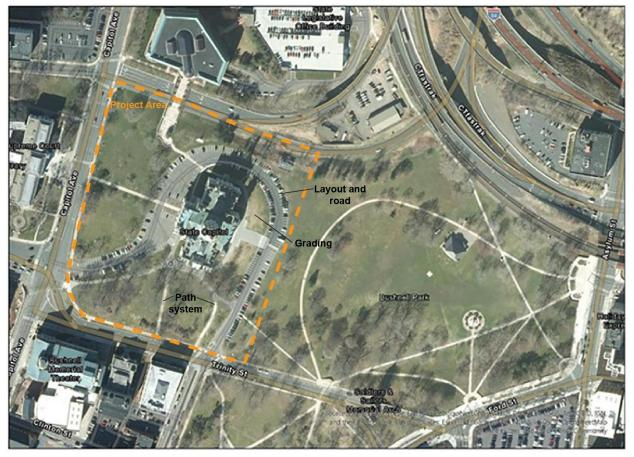
Forms containing sensitive Information may be withheld from public disclosure (CGS 1-210)

CONTINUATION SHEET State Capitol Grounds (#00613) / Trinity Street and Capitol Avenue, Hartford

## GRAPHICS



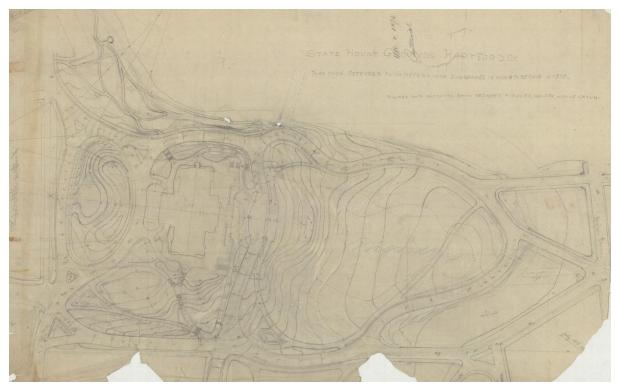
CONTINUATION SHEET State Capitol Grounds (#00613) / Trinity Street and Capitol Avenue, Hartford



JOB: 00613 LOCATION: Hartford PROJECT: State House Grounds

0 75 150 300 US Feet

CONTINUATION SHEET State Capitol Grounds (#00613) / Trinity Street and Capitol Avenue, Hartford

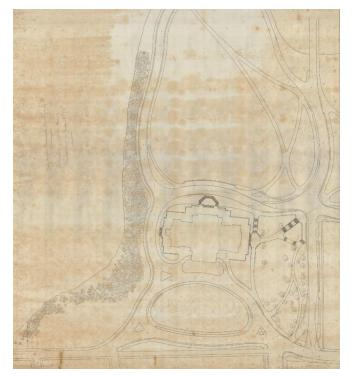


Plans for the State Capitol Grounds to be referred to in determining subgrades in work to be done in 1878. (Source: courtesy Frederick Law Olmsted National Historic Site)

Plan BUSHNELL PARK

Plans for the State Capitol Grounds adjacent to Bushnell Park, prepared by LW Burt Civil Engineer, 1896. (Source: courtesy Frederick Law Olmsted National Historic Site)

CONTINUATION SHEET State Capitol Grounds (#00613) / Trinity Street and Capitol Avenue, Hartford



Plans for the State Capitol Grounds adjacent to Bushnell Park, showing the Little River to the south and the park to the north and east, prepared by the Olmsted firm. (Source: courtesy Frederick Law Olmsted National Historic Site)



View west toward the State Capitol building from Bushnell Park. (All photographs taken by authors in 2021 unless otherwise noted)

CONTINUATION SHEET State Capitol Grounds (#00613) / Trinity Street and Capitol Avenue, Hartford



View from the State Capitol building to Bushnell Park