1. <u>149 Prospect Street</u>	Bridgeport
2. <u>11 Shuttle Road</u>	Farmington
3. Mystic/Oral School	Groton/Mystic
4. 18 Thames Street	Groton
5. 165 Capitol Avenue	Hartford
6. 410-474 Capitol Avenue Complex	Hartford
7. 450 Columbus Boulevard	Hartford
8. 79 Elm Street	Hartford
9. 50-55 Farmington Avenue	Hartford
10. 92 Farmington Avenue	Hartford
11. 505 Hudson Street	Hartford
12. 129 Lafayette Street	Hartford
13. <u>155 Morgan Street</u>	Hartford
14. 990 Prospect Avenue	Hartford
15. <u>25 Sigourney Street</u>	Hartford
16. 286 Sheldon Street	Hartford
17. <u>110 Sherman Street</u>	Hartford
18. <u>18-20 Trinity Street</u>	Hartford
19. <u>30 Trinity Street</u>	Hartford
20. 39 Woodland Street	Hartford
21. 49 Woodland Street	Hartford
22. 61 Woodland Street	Hartford
23. Altobello Campus	Meriden
24. <u>278 & 294 Colony Street</u>	Meriden
25. 1111 Country Club Road	Middletown
26. <u>10 Franklin Square</u>	New Britain
27. Cedarcrest Campus	Newington
28. <u>Uncas on the Thames Campus</u>	Norwich
29. 300 Corporate Place	Rocky Hill
30. <u>395 West Street</u>	Rocky Hill
31. 55 West Main Street	Waterbury
32. 395 West Main Street	Waterbury
33. 60 State Street	Wethersfield
34. 170 Ridge Road	Wethersfield
35. 24 Wolcott Hill Road	Wethersfield
36. 38 Wolcott Hill Road	Wethersfield
37. 9 Windsor Avenue	Windsor
38. Eastern States Expo (CT Building)	Springfield, MA

149 Prospect Street, Bridgeport

The 149 Prospect Street Property is occupied by Department of Emergency Services & Public Protection, Troop G and State Department of Transportation. The property consists of the one building. The West Haven Toll Booth is also part of Troop G and is located off I-95 in West Haven totaling approximately 26,600 sq. ft.



BUILDING INFORMATION

Current Owner of Property: State of Connecticut

Year Constructed: 1970's

Number of Building(s): One

Property Type: Office Building

AGENCY OCCUPANCY

Tenant Agency(s): Department of Emergency Services & Public Protection

(DESPP) Troop G

Parking Type & Number of Spaces: The parking lot complex is open-space lot consisting of

11 Shuttle Road, Farmington

The 11 Shuttle Road Property is a three story building occupied by the Office of the Chief Medical Examiner. The property is approximately 30,000 sq. ft. on 2.1 acres.

The building was constructed in 1986 by the Connecticut Department of Public Works to replace the older "Jamesway Hut" style buildings previously located on John Dempsey Drive. The location of the building provides easy access for employees and visitors due to its location within the U-Conn Health Campus. Access is nearby for both I-84 and State Route 9.



BUILDING INFORMATION

Current Owner of Property: State of Connecticut

Year Constructed: 1986

Number of Building(s): One

Property Type: Office / Laboratory

AGENCY OCCUPANCY

Tenant Agency(s): Office of Chief Medical Examiner (OCME)

Parking Type & Number of Spaces: The parking lot is an open-space lot consisting of 65

410-474 Capitol Avenue Complex, Hartford

The 410 & 474 Capitol Avenue Property is uniquely significant in the industrial and economic history of Hartford and Connecticut. Since the 1850's, the site has been occupied by the Sharps Rifle Manufacturing Company, the Weed Sewing Machine Company, the Pope Manufacturing Company (manufacturer of Columbia Bicycles), the Pratt and Whitney Machine Tool Company, Pratt and Whitney Aircraft, Aetna Insurance Company, and the State of Connecticut.

In the early 1980's Aetna Insurance Company purchased the 410-474 Capitol Avenue Complex, and completed major renovations to each building. In 1995 the State of Connecticut purchased the multibuilding complex which consists of approximately 408,000 square feet of building space with 23 acres of parking and grounds. 340 Capitol Avenue, Laurel Street, Lot B, Cap & Oak Street, and Forest Street in Harford. These parking lots facilities are managed along with the 410-474 Capitol Avenue Property.



410 Capitol Building



450 & 460 Capitol Building



470 Capitol Building



474 Capitol Building

BUILDING INFORMATION

Current Owner of Property: State of Connecticut

Year Constructed: 410 Bldg.- 1971

450 Bldg.- 1895 (North), 1912 (South) Major Renovation 1981 **460 Bldg.-** 1880's / Aetna Renovated for Business Use

470 Bldg.- 1880's / Central Southern, West Part 1981

474 Bldg.- 1880's

Number of Buildings: Five

Property Type: Office, Mechanical, Dining and Conference Center

Parking Type & Number of Spaces: The parking complex is an open site-open lot, consisting of 530

spaces with 477 usable.

340 Capitol Ave. - 230 spaces

Capitol & Oak Parking Lot- 104 spaces

Lot C (Forest Street) - 269 allocated to DAS and 181

allocated to Hartford High School.

AGENCY OCCUPANCY

Tenant Agency(s): 410 Building

Department of Mental Health & Addiction Services

(DMHAS)

Department of Public Health (DPH)

450 Building

Department of Public Health (DPH) Office of Healthcare Advocate (OHA) Office of Policy Management (OPM)

460 Building


Department of Developmental Services (DDS)

470 Building

Board of Educational Services for the Blind-Café (BESB)

450 Columbus Boulevard, Hartford

The 450 Columbus Boulevard Property is an office building complex located on a 1.70 acre rectangular block of land. The facilities on the Property consist of North and South tower over the top of a five story parking garage. Both North and South tower buildings have the combined space is approximately 558,000 sq. ft.



BUILDING INFORMATION

Current Owner of Property: State of Connecticut

Year Constructed: 1980's / Renovation Project 2015

Number of Building(s): Two

Property Type: Office Building

AGENCY OCCUPANCY

Tenant Agency(s): Department of Administrative Services (DAS)

Auditors of Public Accounts Department of Agriculture Department of Education

Department of Consumer Protection (DCP)

Parking Type & Number of Spaces: Parking Garage consists of 750 parking spaces.

79 Elm Street, Hartford

The 79 Elm Street Property is a six story brick and terra-cotta building designed in the Italian Renaissance style. In 1920 the building was completed for the Phoenix Mutual Life Insurance Company. The building was renovated in 1990 and an addition was constructed and is connected to the building by an atrium.

This historic modernized facility is office space to the Department of Environmental Protection. The building consists of approximately 249,000 sq. ft. with a 2 level parking garage connected to the building.



BUILDING INFORMATION

Current Owner of Property: State of Connecticut

Year Constructed: 1920 / 1990 Building Renovation

Number of Building(s): One

Property Type: Office

AGENCY OCCUPANCY

Tenant Agency: Department of Environmental Protection (DEEP)

Parking Type & Number of Spaces: The parking garage upper level consists of 40 parking spaces

The lower level consists of 38 parking spaces.

There are 6 surface spaces with 2 EV (Electric Vehicles)

Charging Stations.

50-55 Farmington Avenue, Hartford

The 55 Farmington Avenue was constructed in 1990 by The Hartford Insurance Company. After being purchased by the State of Connecticut in 2013 and undergoing renovations, the building accepted tenants in 2014. The location of the building provides easy access for tenants and visitors due to its location to the Business District and the Capitol, and its' close proximity to both major highways.

The building consists of twelve stories, on top of a four story parking garage. Across Farmington Avenue (#50) is parking structure at grade with one tier above grade and five stories of parking below grade and additional parking for the building is at the Flower Street Lot. The building is approximately 287,000 sq. ft.



BUILDING INFORMATION

Current Owner of Property: State of Connecticut

Year Constructed: 1990

Number of Buildings: One

Property Type: Office Building

AGENCY OCCUPANCY

Tenant Agency(s): State Department on Aging (AGING)

Bureau of Enterprise Systems and Technology (BEST)

CORE - CT

Criminal Justice Information System (CJIS)
Department of Rehabilitation Services (DORS)

Department of Social Services (DSS)

Parking Type & Number of Spaces: The 55 Farmington parking garage is 4 levels under office

building with a parking capacity of approximately 293

spaces.

Parking Type & Number of Spaces: The Flower Street Parking Lot located on Flower Street, is

listed with the 55 Farmington Building operations and

has a parking capacity of 56 spaces.

The 50 Farmington is a free-standing parking structure at grade with one tier above grade and five levels of parking

below grade with a parking capacity of 525 spaces.

92 Farmington Avenue, Hartford

The 92 Farmington Avenue is an office building and used for file storage on an approximate 0.41 acre block of land in Hartford, CT that was constructed in 1943. The building consists of 6 floors and a basement level, a vehicular ramp from Farmington Avenue leads directly into the basement level for shipping/receiving. The gross square footage of office/file storage is approximately 103,000 sq. ft. and the tenant usable area is approximately 85,000 sq. ft.



BUILDING INFORMATION

Current Owner of Property: State of Connecticut

Year Constructed: 1943

Number of Buildings: One

Property Type: Storage

Parking Type & Number of Spaces: No on-site parking is available, 12 remote spaces are

provided at Asylum Street Parking Lot

AGENCY OCCUPANCY

Tenant Agency(s): Department of Revenue Services (DRS)

505 Hudson Street, Hartford

The 505 Hudson Street Property is a ten story office building consisting of approximately 155,264 sq. ft. on top of a two level parking garage, lot parking and grounds and resides on 2.73 acres. This Property is also serviced by and additional parking lot located on the corner of Park and Cedar Streets.



BUILDING INFORMATION

Current Owner of Property: State of Connecticut

Year Constructed: 1987

Number of Building(s): One

Property Type: Office Building

AGENCY OCCUPANCY

Tenant Agency: Department of Children & Families (DCF)

Department of Economic & Community Development (DECD)

Department of Housing (DOH) Judicial Review Council (JRC)

Psychiatric Security Review Board (PRSB)

Office of Victim Advocate (OVA)

Parking Type & Number of Spaces:

Parking Garage consists of 76 spaces.

Parking lot adjacent to building is an open-space consisting of

333 spaces.

Cedar Street Parking Lot is located at the corner of 240 Park and Cedar Street a secured consisting of 83 spaces. This lot is designated exclusively to State of CT Employees and Designees

155 Morgan Street, Hartford

The 155 Morgan Street Property is a Parking Garage consisting of 8 levels of parking and is approximately 678,420 sq. ft., this total includes Parking, Office and Retail space. The building borders Market Street and Columbus Boulevard and is easy access to Route I-84 and Route 2.



BUILDING INFORMATION

Current Owner of Property: State of Connecticut

Year Constructed: 2001

Number of Building(s): One

Property Type: Parking Garage

AGENCY OCCUPANCY

Tenant Agency(s): Board of Regents (BOR)

Hartford Parking Authority City of Hartford

DAS Fleet Operations

United States Military Recruiting Services

Parking Type & Number of Spaces: Parking Garage consisting of 2,290 parking spaces.

25 Sigourney Street Hartford

The 25 Sigourney Street Property is an office building occupied by multiple State Agencies. The building is approximately 467,000 sq. ft., and has 15 stories of office space and 6 stories of an attached parking garage and 2 parking lots on 2.39 acres.



BUILDING INFORMATION

Current Owner of Property: State of Connecticut

Year Constructed: 1984

Number of Building(s): One

Property Type: Office Building

AGENCY OCCUPANCY

Tenant Agency(s):


Parking Type & Number of Spaces: Parking Garage – 47 Spaces

Woodbine Lot – open space-lot 645 parking spaces

Lot A – open space-lot 300 parking spaces

286 Sheldon Street, Hartford

The 286 Sheldon Street Property is solely occupied by Department of Corrections. The building is approximately 23,000 sq. ft. on 0.411 acres.



BUILDING INFORMATION

Current Owner of Property: State of Connecticut

Year Constructed: 1912 Number of Building(s): One

Property Type: Office Building

AGENCY OCCUPANCY

Tenant Agency(s): Department of Corrections (DOC)

Parking Type & Number of Spaces: Small staff parking lot (East Side), approximately 6-9 spaces and

staff parking lot on (West Side).

110 Sherman Street, Hartford

The 110 Sherman Street Property constructed in the early 1800's, and was part of the Hartford Seminary. It is a five story structure with Gothic architectural styling. The property is approximately 32,170 sq. ft. on 19.66 acres.

The building along with four others was sold to the State of Connecticut approximately twenty years ago. It was rehabilitated in 1985 to suit the needs of its present users. The building now is solely occupied by the Office of the Attorney General.



BUILDING INFORMATION

Current Owner of Property: State of Connecticut

Year Constructed: 1800's / 1985 Renovation

Number of Building(s): One

Property Type: Office Building

AGENCY OCCUPANCY

Tenant Agency(s): Office of Attorney General

Parking Type & Number of Spaces: The parking lot complex is open-space lot consisting of

18/20 Trinity Street, Hartford

The 18/20 Trinity Street Property is part of the State's Historic Capitol District. It was formerly the Orient Insurance Company Building, constructed in 1905 designed by Davis & Brooks in grand Beaux-Arts style. It is just around the corner from Elm Street, which by the 1920's became known as Insurance Row, after four more companies built offices near the Capitol.

The State of Connecticut purchased this building in 1977 and it is office space to multiple state agencies. The 18/20 Trinity building has multiple floors is approximately 84,637 sq. ft. of combined space.





BUILDING INFORMATION

Current Owner of Property: State of Connecticut

Year Constructed: 1905

Number of Building(s): One

Property Type: Office Building(s)

AGENCY OCCUPANCY

Tenant Agency(s): Commission on Equality and Opportunity

Auditors of Public Accounts (APA)

Commission on Women, Children and Seniors (COWCS)

Office of Governmental Accountability (OGA)

State Ethics Commission Freedom of Information (FOI)

Elections Enforcement Commission (SEEC)
Board of Firearms Permit Examiners (BOFPE)

Judicial Selection Commission (JSC)

Department of Administrative Services Print Shop (DAS)

Parking Type & Number of Spaces: The parking lot complex is open-space lot consisting of

43 parking spaces.

30 Trinity Street, Hartford

The 30 Trinity Street Property was acquired by Orient Insurance Company in 1919, and was owned by Aetna Casualty & Insurance Company for a number of years. The State of Connecticut acquired in 1962 and currently is office space to multiple State Agencies. The building is 4 floors and approximately 76,665 sq. ft.



BUILDING INFORMATION

Current Owner of Property: State of Connecticut

Year Constructed: 1900's

Number of Building(s): One

Property Type: Office Building

AGENCY OCCUPANCY

Tenant Agency(s): Office Chief Public Defender (OCPD)

Secretary of State (SOS)

Parking Type & Number of Spaces: The parking lot complex is open-space lot consisting of

24 parking spaces.

39 Woodland Street, Hartford

The 39 Woodland Street Property was The Melancthon W. Jacobus Mansion and was constructed in 1907 as a private residence for the family. The Jacobus family resided there until 1939 when the house was sold to the Hartford College of Insurance.

The University of Connecticut became the next owner and the annex was constructed in 1952. The Building was converted in 1995 to offices for the Connecticut State University System, it is approximately 245,000 sq. ft. on 10.19 acres.



BUILDING INFORMATION

Current Owner of Property: State of Connecticut

Year Constructed: 1907-1908 Mansion /1958 Annex / 1994-1995 occupied 1996

Number of Building: One

Property Type: Office Building

AGENCY OCCUPANCY

Tenant Agency(s): Soldiers Sailors Marine Fund (SSFM)
Technical High School Organization

Parking Type & Number of Spaces: The parking lot complex is open-space lot consisting

of 123 spaces.

61 Woodland Street, Hartford

The 61 Woodland Street Property was built in 1950 for The Phoenix Insurance Company and renovated in 1974 for use as the Greater Hartford Community College. The building has six floors and is occupied by multiple State Agencies. The property is approximately 245,000 sq. ft. on 70 acres.



BUILDING INFORMATION

Current Owner of Property: State of Connecticut

Year Constructed: 1950

Number of Building(s): One

Property Type: Office Building

AGENCY OCCUPANCY

Tenant Agency(s): Connecticut State University Board of Regents (BOR)

Department of Developmental Services (DDS)

Department of Higher Education (DHE)

Judicial

Parking Type & Number of Spaces: The parking lot complex is open-space lot consisting of

278 & 294 Colony Road, Meriden

The 278 Colony Street Property is occupied by the Connecticut State Police Forensic Laboratory. The facility is approximately 62,775 sq. ft. and contains laboratories, general office space and teaching classrooms.

The 294 Colony Street Property is occupied by the Connecticut Department of Emergency Services & Public Protection. The campus type consisting of several buildings made up of offices, storage areas, and a small gymnasium.



BUILDING INFORMATION

Current Owner of Property: State of Connecticut

Year Constructed: 278 Bldg. - 1994

294 Bldg. - 1930's

Number of Building(s): 278 Bldg. - One

294 Bldg. - Seven

Property Type: Office / Laboratory

AGENCY OCCUPANCY

Tenant Agency(s): 278 & 294 Building

Department of Emergency Services and Forensic

Laboratory

Parking Type & Number of Spaces: The parking lot complex is open-space lot consisting of

1111 Country Club Road, Middletown

The 1111 Country Club Road Property is solely occupied by Department of Emergency Services & Public Protection. The building was constructed in 1985, consisting of one building with three stories, and is approximately 108,000 sq. ft.

The State of Connecticut purchased the building and moved into it in 1994. The location of the building provides easy access for tenants and visitors due to its location off Route 91, midway between Hartford and New Haven.



BUILDING INFORMATION

Current Owner of Property: State of Connecticut

Year Constructed: 1985

Number of Building(s): One

Property Type: Office Building

AGENCY OCCUPANCY

Tenant Agency(s): Department of Emergency Services & Public Safety (DESSP)

Parking Type & Number of Spaces: The parking lot complex is open-space lot consisting of

10 Franklin Square, New Britain, CT

The 10 Franklin Square Property is a two story office building consisting of approximately 60,648 sq. ft. of building space with limited grounds. Parking for this location is serviced by a City owned parking garage which is adjacent to the building.



BUILDING INFORMATION

Current Owner of Property: State of Connecticut

Year Constructed: 1994

Number of Buildings: One

Property Type: Office Building

AGENCY OCCUPANCY

Tenant Agency: Department of Consumer Counsel (DCC)

Department of Energy & Environmental Protection (DEEP)

Parking Type & Number of Spaces: Tenants lease parking spaces from the City of New Britain

in an adjacent parking garage (220 spaces).

401 West Thames Street, Uncas Campus Norwich

The 401 West Thames Street Property known as The Uncas on Thames Campus offers many amenities, as well as a seasonal farmers market and beautiful recreational walking. The complex consists of 20 buildings of approximately 299,807 sq. ft. of office and residential space on 123 acres of parking and grounds.



BUILDING INFORMATION

Current Owner of Property: State of Connecticut

Year Constructed: 1900's

Number of Buildings: Twenty

Property Type: Office / Residential

AGENCY OCCUPANCY

Tenant Agency(s):

Department of Consumer Protection (DCP) Department of Social Services (DSS)

Department of Revenue Services (DRS)

Integrated Behavioral Health (IBH)

Forensic Court Evaluations Law Enforcement Council

Martin House Reliance House

Southeastern Mental Health Authority (SMHA)

Thames Valley Council for Community Action (TVCCA)

Parking Type & Number of Spaces: The parking is open-site lots, near each building

approximately totaling 650 parking spaces.

300 Corporate Place, Rocky Hill

The 300 Corporate Place Property is an office building occupied by Division of Criminal Justice and Office of the Chief State's Attorney. The building consists approximately 51,967 sq. ft. on 4.35 acres.



BUILDING INFORMATION

Current Owner of Property: State of Connecticut

Year Constructed: 1995 renovated to current configuration

Number of Building(s): One

Property Type: Office Building

AGENCY OCCUPANCY

Tenant Agency(s): Office of the Chief States Attorney (CSAO)


Division of Criminal Justice (DCJ)

Parking Type & Number of Spaces: The parking lot complex is open-space lot consisting of

395 West Street, Rocky Hill

The 395 West Street Property is occupied by The Department of Public Health, it was first activated in 1904, and has supported communities within Connecticut by providing environmental and clinical analytical services. Since then, services offered have evolved with the ever-changing clinical, microbial, and environmental demands.

The property consists of one building that is dedicated providing clinical and environmental testing of public health significance. The property is of approximately 110,000 sq. ft., on 21.94 acres.



BUILDING INFORMATION

Current Owner of Property: State of Connecticut

Year Constructed: 2012

Number of Building(s): One

Property Type: Laboratory / Office Space

AGENCY OCCUPANCY

Tenant Agency: Department of Public Health (DPH)

Parking Type & Number of Spaces: The parking lot complex is an open-space lot consisting of

196 parking spaces in the front lot of building.

In the rear lot are 7 designated spaces.

55 West Main Street, Rowland Center, Waterbury

The 55 West Main Street Property was constructed in 2000 by O&G Industries. The building name, "Rowland Center" was given by previous Governor John G. Rowland, and is a tribute to his family's "two centuries of community service". The location of the Building provides easy access for tenants and visitors due to its location within the City's Central Business District, and due to its close proximity to both major highways, I-84 & Rte.8.

The Building is approximately 100,000 sq. ft. of space. It consists of five floors above ground and one floor below ground which is used as a tenant parking garage. Additional parking is available for tenants and visitors at the Buckingham Garage, located at the corner of Bank Street and Grand Street.



BUILDING INFORMATION

Current Owner of Property: State of Connecticut

Year Constructed: 1999

Number of Buildings: One

Property Type: Office Building

Parking Type & Number of Spaces: Underground Parking Garage consisting of 56 parking

AGENCY OCCUPANCY

Tenant Agency(s): Attorney General (AG)

Board of Pardon and Parole (BOPP)

Commission on Human Rights & Opportunities (CHRO)

Department of Developmental Services (DDS)

Department of Emergency Services & Public Protection

(DESPP)

Department of Mental Health & Addiction Services

(DMHAS)

Department Of Revenue Services (DRS)
Department of Veteran's Affairs (DVA)
Judicial / Public Defenders Office (OCPD)
Soldier's, Sailor's & Marine Fund (SSMF)
Worker's Compensation Commission (WCC)

24 Wolcott Hill Road, Wethersfield

The 24 Wolcott Hill Road Property is solely occupied by Department of Corrections. The building is approximately 115,000 sq. ft. on 16.91 acres.



BUILDING INFORMATION

Current Owner of Property: State of Connecticut

Year Constructed: 1956 -1958

Number of Building(s): One

Property Type: Office Building

AGENCY OCCUPANCY

Tenant Agency(s): Department of Corrections (DOC)

Parking Type & Number of Spaces: The parking lot complex is open-space lot consisting of

38 Wolcott Hill Road, Wethersfield

The 38 Wolcott Hill Road Property is an office building is occupied by multiple divisions of The Department of Labor. The building is approximately 36,000 sq. ft. on 16.91 acres.



BUILDING INFORMATION

Current Owner of Property: State of Connecticut

Year Constructed: 1956 - 1958

Number of Building(s): One

Property Type: Office Building

AGENCY OCCUPANCY

Tenant Agency(s): Department of Labor (DOL)

Parking Type & Number of Spaces: The parking lot complex is open-space lot consisting of

469 spaces combination with 24 Wolcott Building. EV (Electric Vehicles) Charging Stations – 1 pole with

2 connections.

9 Windsor Street, Windsor

The 9 Windsor Avenue Property was constructed in 1983 as a car dealership, and purchased by the State of Connecticut in 1992, and is occupied by Department of Consumer Protection and Department of Energy & Environmental Protection.

The location of the building provides easy access for tenants and visitors due to its location just outside Hartford, and due to its close proximity to both major highways. The property consists of laboratory and administrative offices of approximately 15,000 sq. ft. and a new addition with approximately 8,000 gross sq. footage, on 2 acres.



BUILDING INFORMATION

Current Owner of Property: State of Connecticut

Year Constructed: 1983 / Addition 2012

Number of Building(s): Two

Property Type: Laboratory / Office Space

AGENCY OCCUPANCY

Tenant Agency: Department of Consumer Protection (DCP-Weights & Measures)

Department of Energy & Environmental Protection (DEEP)

- Air Management

- Materials Management & Compliance Assurance

- Water Protection & Land Reuse

Parking Type & Number of Spaces: The parking lot complex is open-space lot

consisting of 100 parking spaces.