

Middletown-Norwalk Project

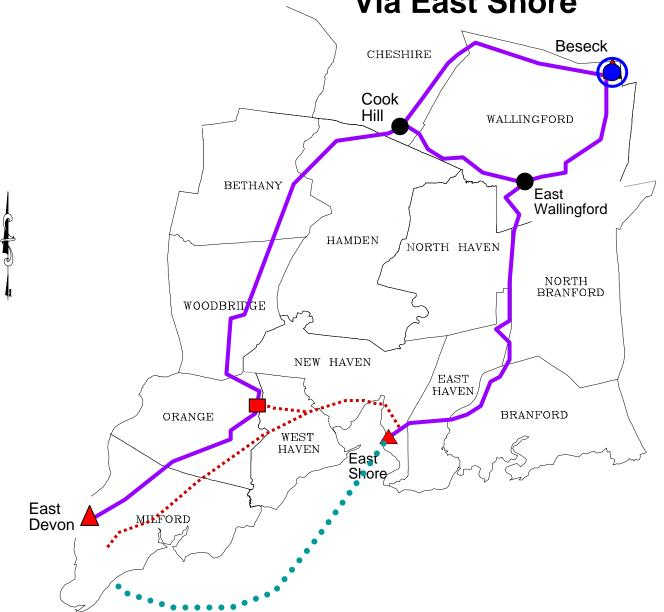
Route Analysis: Beseck to East Devon via East Shore Prepared for the Connecticut Siting Council

June 2, 2004

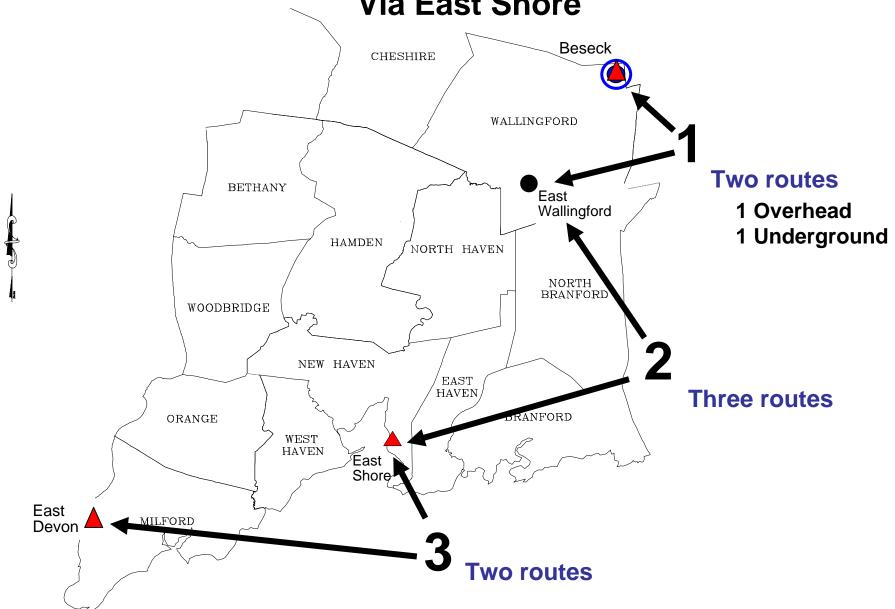




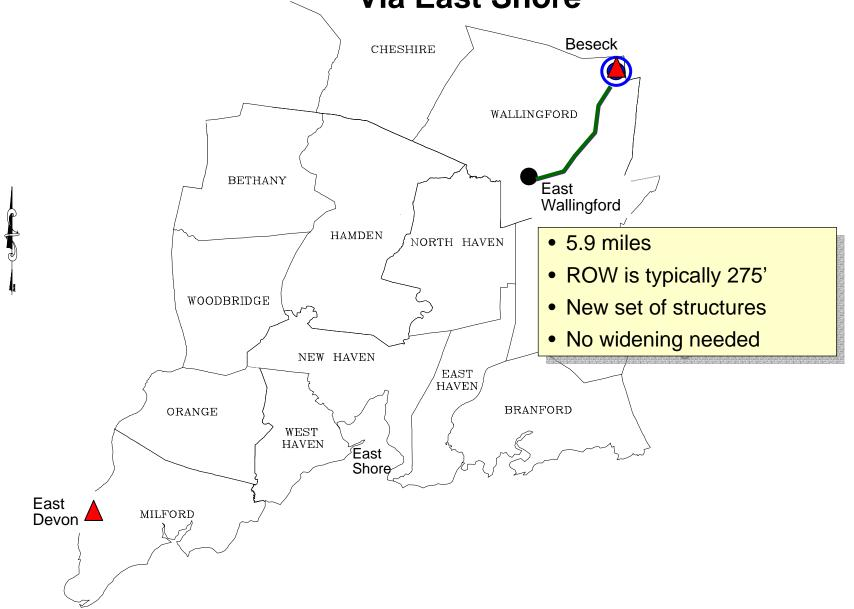














Beseck to E. Wallingford (1 of 3)



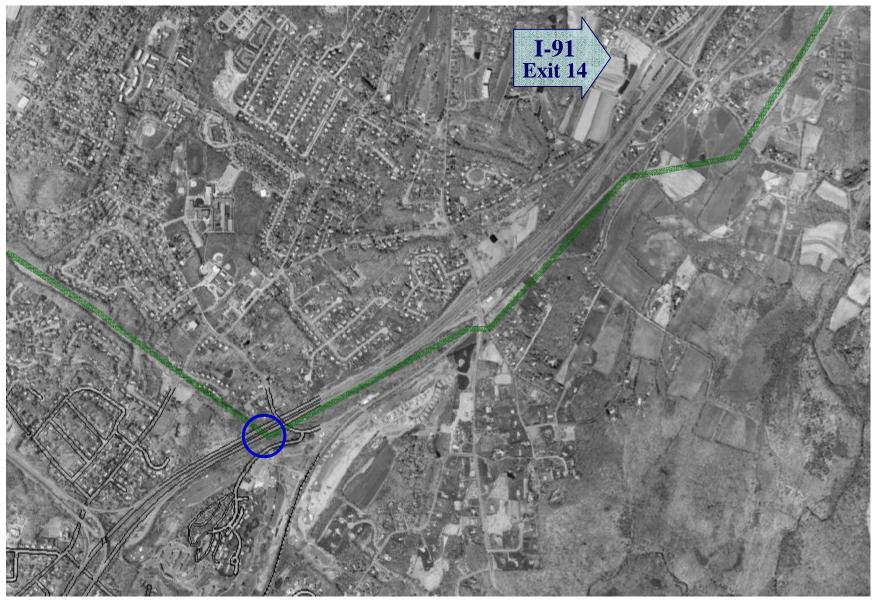


Beseck to E. Wallingford (2 of 3)

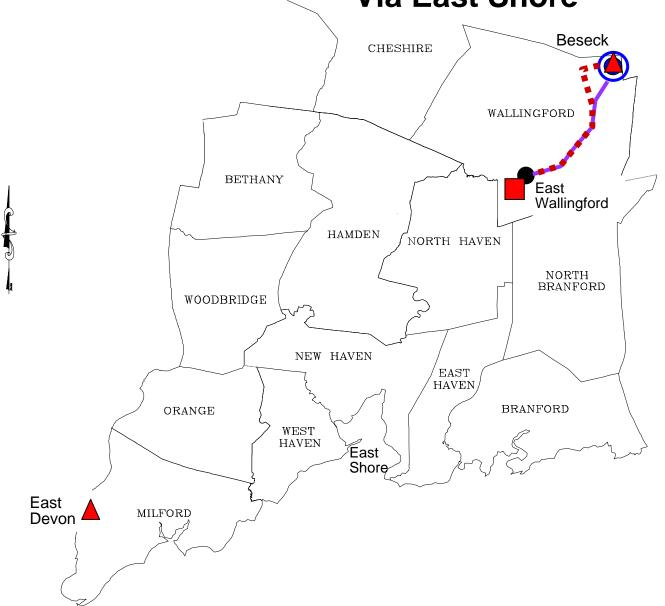




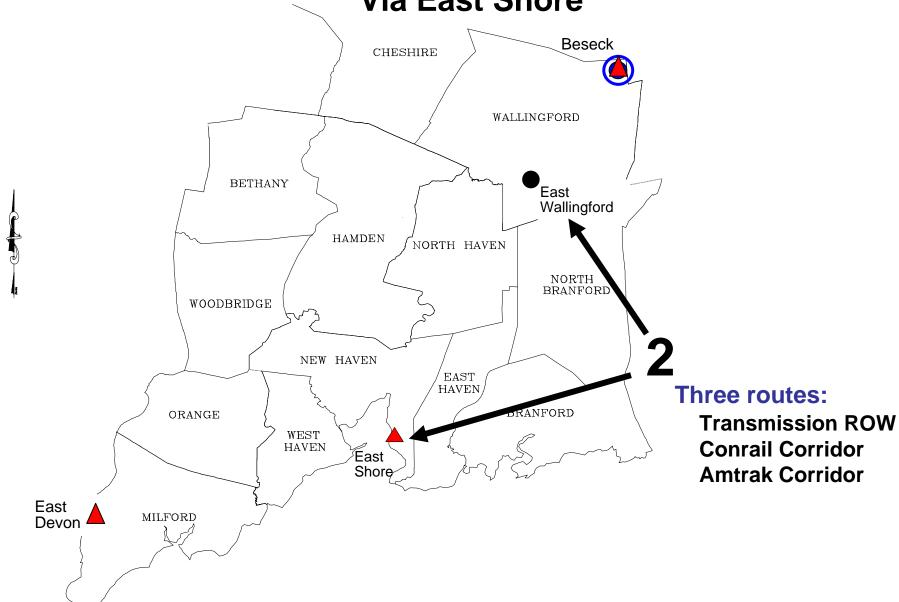
Beseck to E. Wallingford (3 of 3)





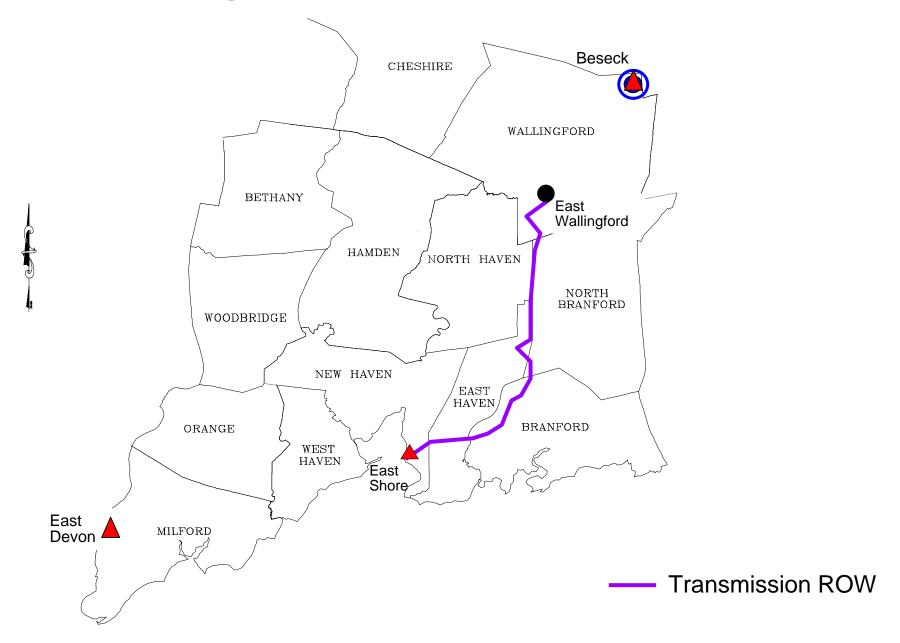






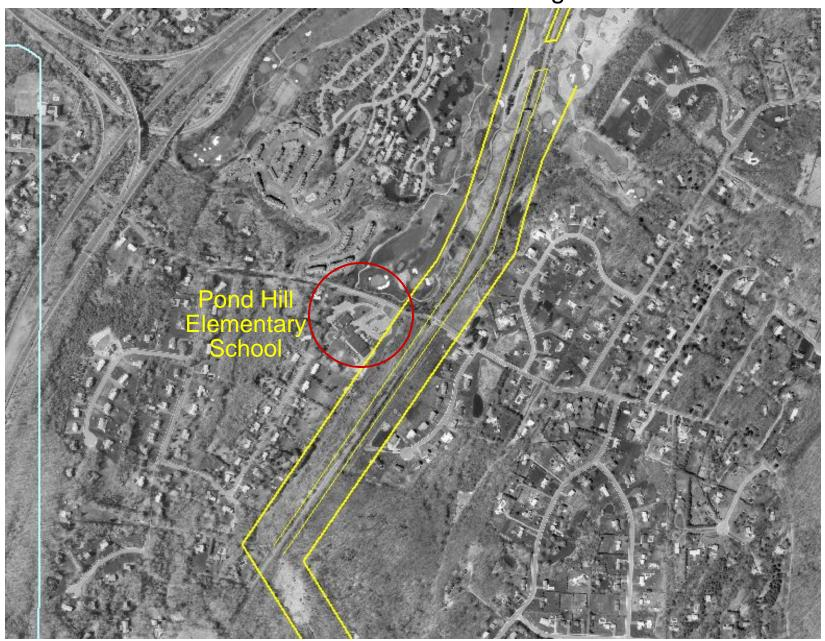


Segment 2: Beseck to East Devon





Beseck to E. Shore: Wallingford









Just beyond the 387 corridor is the "Airline" RR corridor



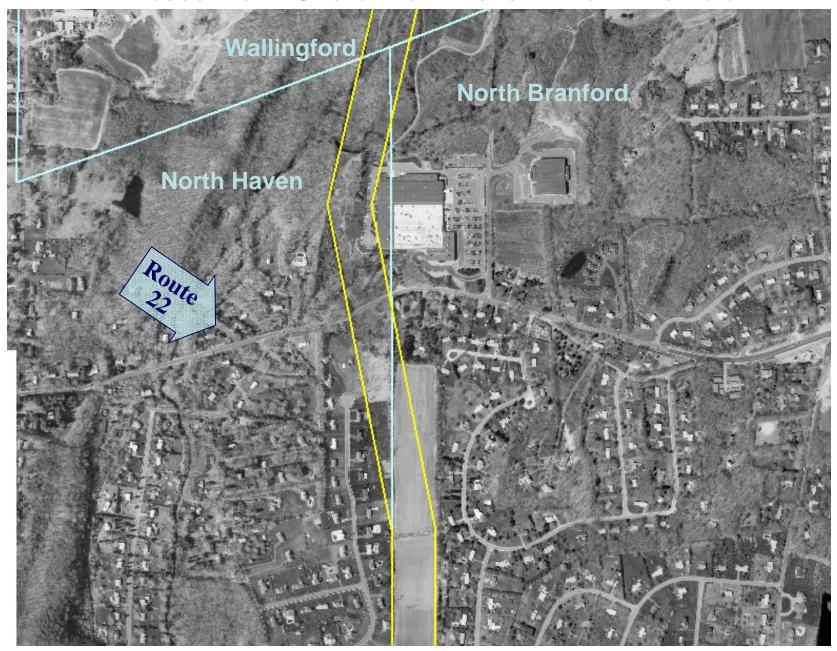
387 ROW Roxbury Lane



Between the house and the 387 line is also the Airline corridor



Beseck to E. Shore: North Haven – North Branford





387 ROW Hanson Farm Road – North Haven






387 ROW Colonial Heights – East Haven






387 ROW CT Sportsplex – East Haven




Beseck to E. Shore: Branford







387 ROW Lake Saltonstall Recreation Area - Branford



Beseck to E. Shore: East Haven



