

LOOKING WEST
OXBOW JCT. TO BESECK S/S
IN THE TOWNS OF
HADDAM, DURHAM, MIDDLEFIELD & WALLINGFORD
AND
THE CITY OF MIDDLETOWN

NOTE: SEE INDEX MAP FOR LOCATION OF CROSS SECTION



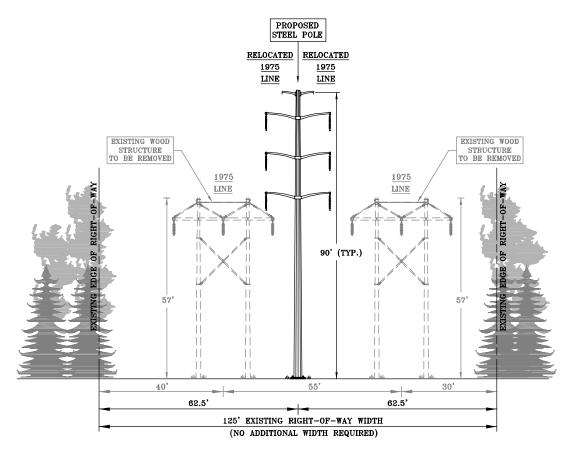


TITLE

The United Illuminating Company

TYPICAL CROSS SECTION
MIDDLETOWN - NORWALK
345-kV TRANSMISSION LINE

P.A. #		FIGU:	
SCALE N.T.S.	MICROFILM DATE	DWG. NO. XS-001	
DATE 09/2003	DATE	DATE	DATE
BY JMH - B&McD	CHKD	APP	APP



ROYAL OAK 115kV SPLIT PHASE

FROM EAST OF ROYAL OAK TO LITTLE LANE
IN THE TOWN OF DURHAM AND
THE CITY OF MIDDLETOWN

NOTE: SEE INDEX MAP FOR LOCATION OF CROSS SECTION

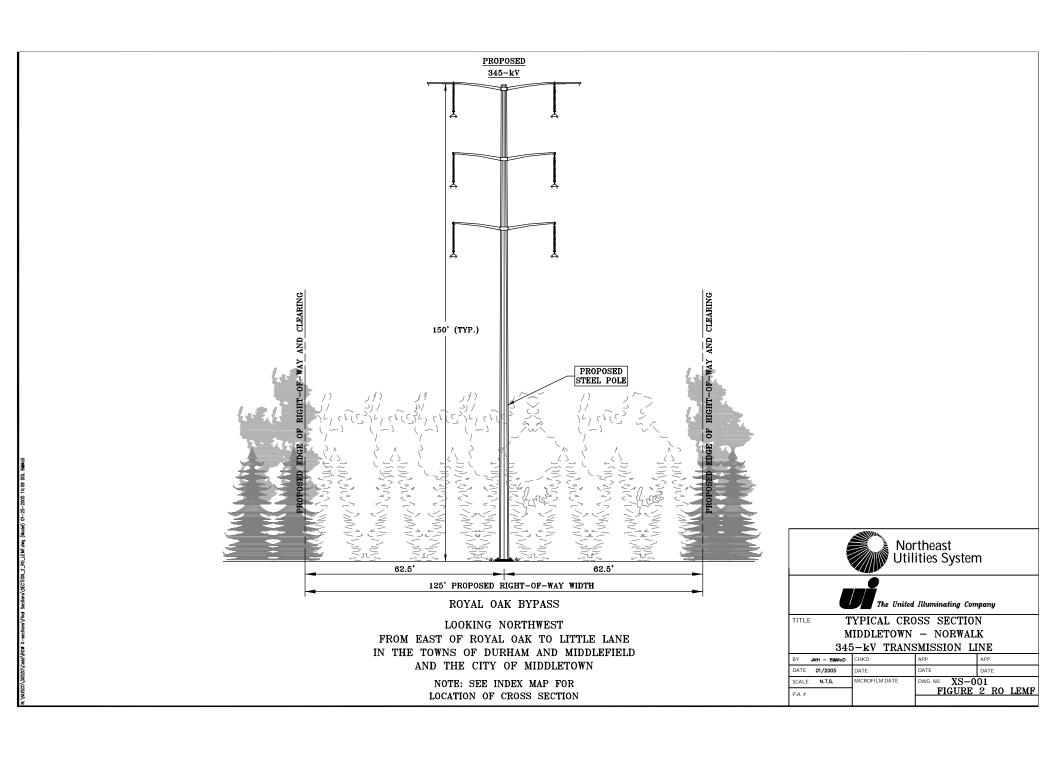


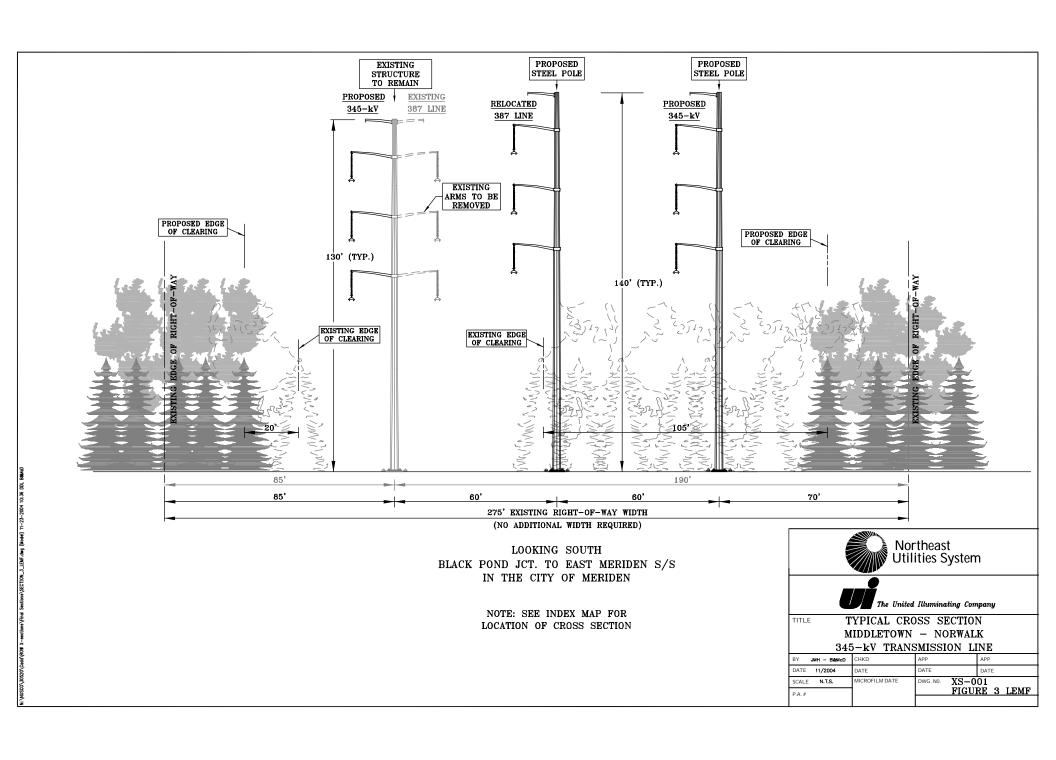


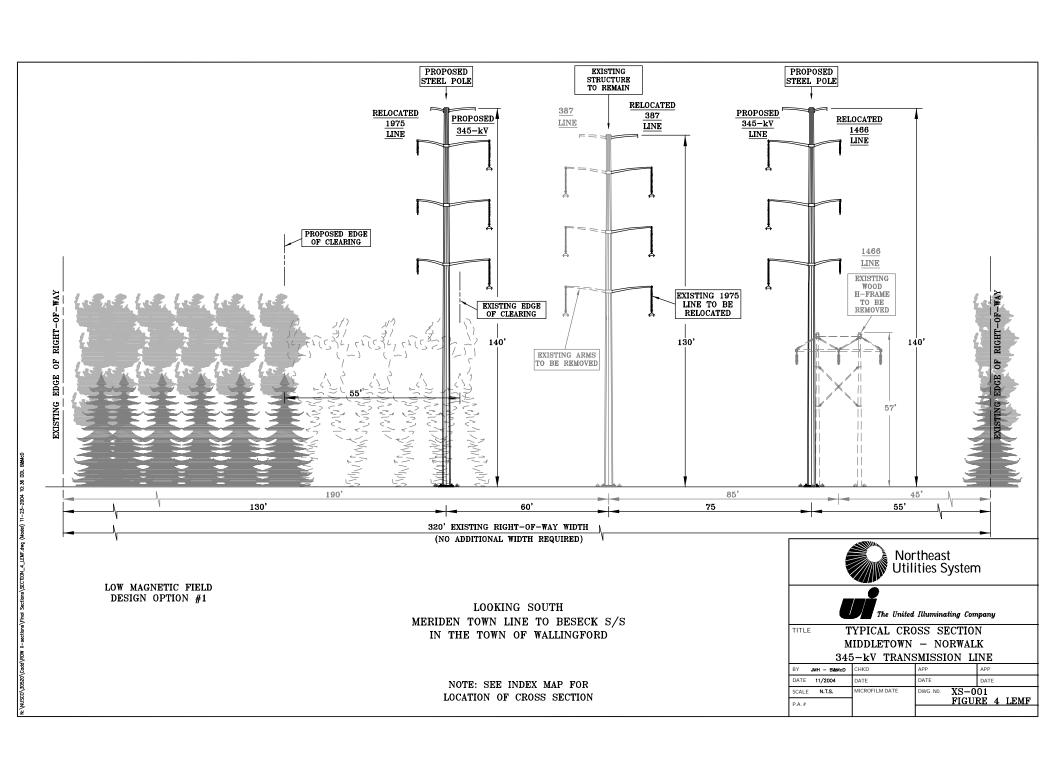
The United Illuminating Company

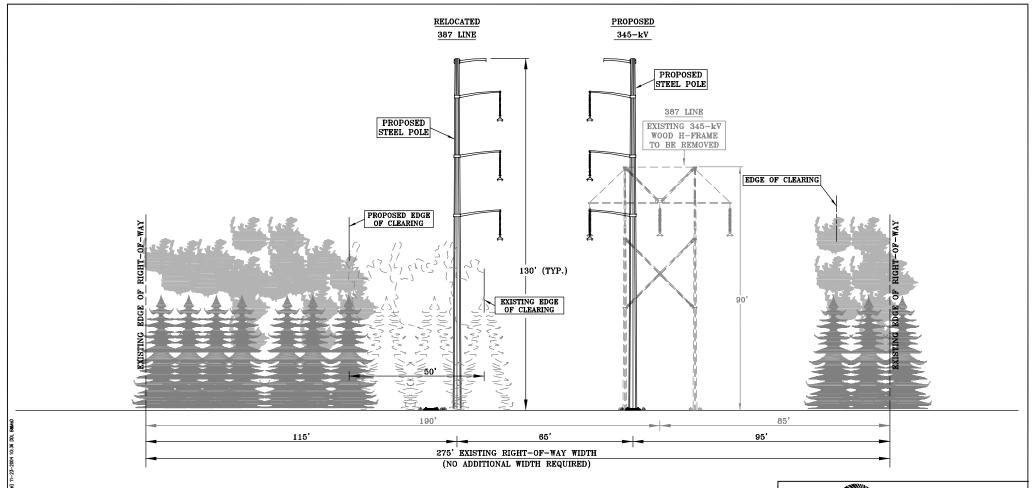
TYPICAL CROSS SECTION
MIDDLETOWN - NORWALK
345-kV TRANSMISSION LINE

BY JMH - B&McD	CHKD	APP	APP
DATE 01/2005	DATE	DATE	DATE
SCALE N.T.S.	MICROFILM DATE	DWG. NO. XS-001	
P.A.#		FIGURE	2 RO 115SP









LOW MAGNETIC FIELD DESIGN OPTION #6

LOOKING SOUTH
BESECK S/S TO EAST WALLINGFORD JCT.
IN THE TOWN OF WALLINGFORD

NOTE: SEE INDEX MAP FOR LOCATION OF CROSS SECTION





TITLE

The United Illuminating Company

TYPICAL CROSS SECTION
MIDDLETOWN - NORWALK
345-kV TRANSMISSION LINE

BY JMH - B&McD	CHKD	APP	APP	
DATE 11/2004	DATE	DATE	DATE	
SCALE N.T.S.	MICROFILM DATE		1001	
P.A. #		FIGUI	RE 5 LEMF	
ı				