

January 27, 2005

VIA HAND DELIVERY AND ELECTRONIC MAIL

Pamela B. Katz Chairman Connecticut Siting Council 10 Franklin Square New Britain, CT 06505

Re:

Docket No. 272

Dear Chairman Katz:

During the hearing held on January 20th, you asked the Companies to provide mapping for a route variation on the property of the Jewish Community Center in Woodbridge, as well as magnetic field calculations associated with the use of low magnetic field designs along this route variation. In response to this request, enclosed are an original and twenty copies of the following:

- Two aerial maps, each depicting a different option (referred to as "Option A" and "Option B") for the route variation. Calculated magnetic fields are shown on each map at the corner of the Jewish Community Center building, the deck of the swimming pool, and the pitcher's mound of baseball diamond based upon the "15 GW Case." In addition, each of these maps shows an area within 300 feet of the outermost conductor on each side of the relocated ROW;
- Cross section drawings for the typical in-line structures that lead up to the relocated ROW and for the angle structures necessary for Options A and B.





Hard copies of these documents are being provided to counsel for the Jewish Community Center. An electronic version of these documents is being provided to the service list.

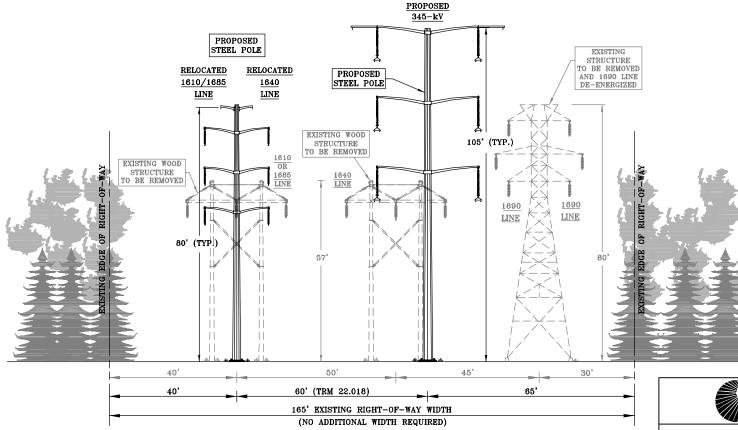
Sincerely,

Anne Bartosewicz

Project Director Northeast Utilities Service Company John J. Prete Project Director

The United Illuminating Company

cc: Service List




NOTE: TRM 22.018 ALLOWS FOR THE PLACEMENT OF ADJACENT STRUCTURES CLOSER TOGETHER BUT LIMITS THE AMOUNT OF STAGGER THAT CAN OCCUR.

LOOKING SOUTH
HAMDEN TOWN LINE TO EAST DEVON S/S
IN THE TOWNS OF HAMDEN,
BETHANY, WOODBRIDGE AND ORANGE
AND

THE CITIES OF WEST HAVEN AND MILFORD

NOTE: SEE INDEX MAP FOR LOCATION OF CROSS SECTION



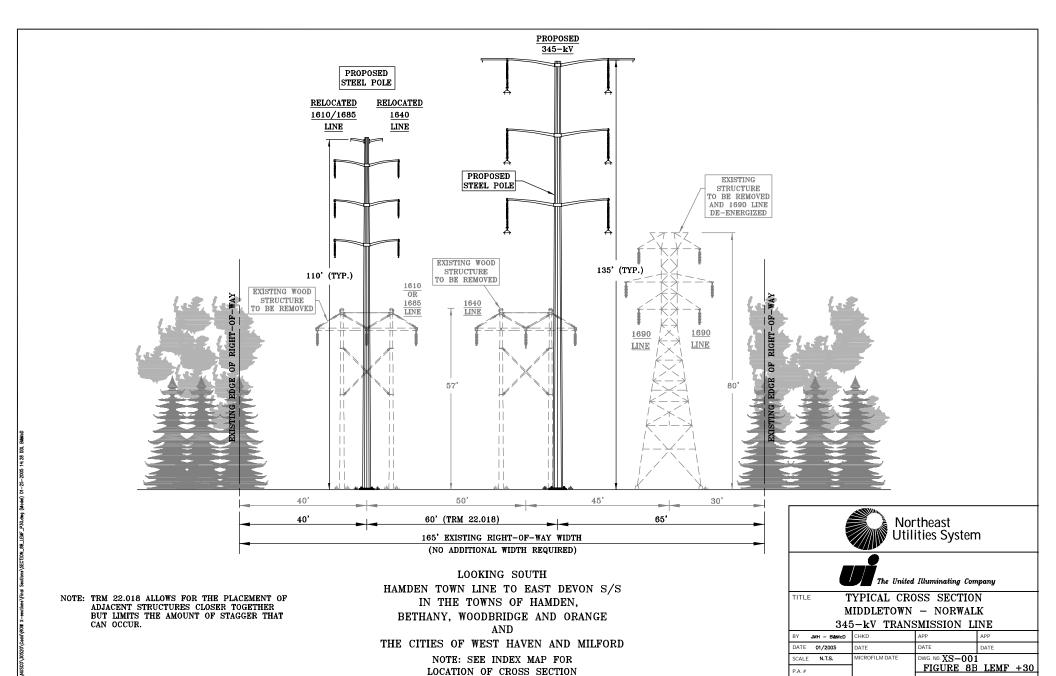


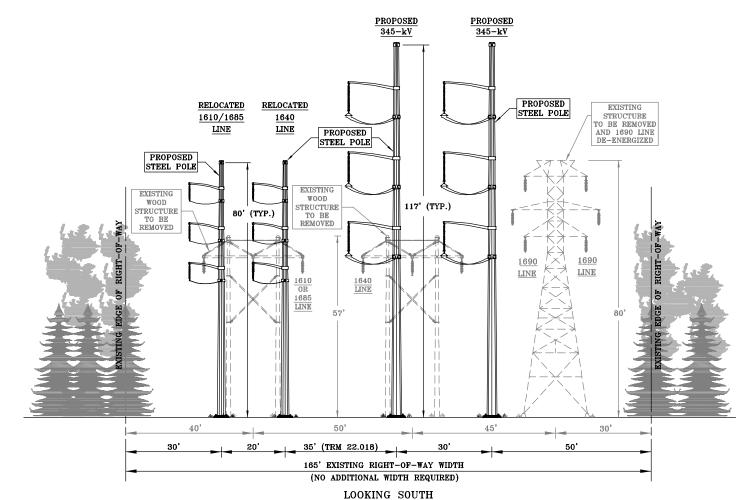
TITLE

The United Illuminating Company

TYPICAL CROSS SECTION
MIDDLETOWN - NORWALK
345-kV TRANSMISSION LINE

BY JMH - B&McD	CHKD	APP	APP
DATE 01/2005	DATE	DATE	DATE
SCALE N.T.S.	MICROFILM DATE	DWG. NO. XS-001	
P.A. #		FIGURE	8B LEMF





Northeast Utilities System



TITLE

The United Illuminating Company

TYPICAL CROSS SECTION MIDDLETOWN - NORWALK 345-kV TRANSMISSION LINE

BY JMH - B&McD	CHKD	APP	APP
DATE 01/2005	DATE	DATE	DATE
SCALE N.T.S.	MICROFILM DATE	DWG. NO. XS-001	
P.A. #		FIGURE 8JC	C LEMF HA

NOTE: TRM 22.018 ALLOWS FOR THE PLACEMENT OF ADJACENT STRUCTURES CLOSER TOGETHER BUT LIMITS THE AMOUNT OF STAGGER THAT

CAN OCCUR.

JEWISH COMMUNITY CENTER OF GREATER NEW HAVEN IN THE TOWN OF WOODBRIDGE NOTE: SEE INDEX MAP FOR LOCATION OF CROSS SECTION

