

Photo 1 East Site Southwest Fence Corner Looking South





Photo 2 East Site Looking South From South Mid Fence Line





Photo 3 East Site Southeast Fence Corner Looking South





Photo 4 East Site Southeast Fence Corner Looking West





Photo 5 East Site Southeast Fence Corner Looking East





Photo 6 East Site Looking West From Behind Fairway Court Cul-De-Sac






Photo 7 East Site Southeast Interior Fence Corner Looking South






Photo 8 East Site Southeast Fence Corner Looking South






Photo 9 East Site East Interior Fence Corner Looking East






Photo 10 East Site East Fence Corner Looking North





Photo 11 East Site East Site Access Road Looking West





Photo 12 East Site East Site Equipment Pads Looking North






Photo 13 East Site Northeast Fence Corner Looking South





Photo 14 East Site Northeast Fence Corner Looking North






Photo 15 East Site Looking North Along Underground Electric Service






Photo 16 East Site North Fence Angle Point Looking North






Photo 17 East Site Point of Interconnection at Elmridge Road Looking North





Photo 18 East Site Looking North at Elmridge Road From North Fence Line






Photo 19 East Site Northwest Fence Corner Looking South












Photo 21 East Site East Site Stormwater Basin Outlet Looking North






Photo 22 East Site Wooded Area Southwest Looking South






Photo 23 East Site Wooded Area West Looking North

