

---- Approx. wetland boundary



Photo 1 West Site West Site Stormwater Basin Outlet Looking South






Photo 2 West Site West Site Stormwater Basin Looking East






Photo 3 West Site West Fence Line Angle Point Looking Southwest





Photo 4 West Site Northwest Fence Corner Looking Northeast






Photo 5 West Site Intermittent Watercourse Looking South






Photo 6 West Site North Fence Line Angle Point Looking North





Photo 7 West Site Northeast Fence Corner Looking Northeast






Photo 8 West Site West Site Entrance Looking West






Photo 9 West Site Southeast Fence Corner Looking North





Photo 10 West Site West Site Access Road Looking West






Photo 11 West Site Point of Interconnection at North Anguilla Road Looking Southwest





Photo 12 West Site Existing Irrigation Pump





Photo 13 West Site Wetland Resource Area Southwest Looking North

