

QC Development
PO Box 916
Storrs, CT 06268
860-670-9068
Mark.Roberts@QCDevelopment.net

July 19, 2019

Melanie A. Bachman Executive Director Connecticut Siting Council 10 Franklin Square New Britain, CT 06051

Notice of Exempt Modification – New Cingular Wireless PCS, LLC (AT&T) Durham Fairgrounds, Durham, CT N 41-28-12.5 W 72-40-54

Dear Ms. Bachman:

AT&T intends to install a temporary cellular communications facility for service during the 2018 Durham Agricultural Fair. Please accept this letter as notification pursuant to Regulations of Connecticut State Agencies § 16-50j-73, of construction that constitutes an exempt modification under R.C.S.A. § 16-50j-72(d). In accordance with R.C.S.A. § 16-50j-73, a copy of this letter is being sent to The Honorable Laura L. Francis, First Selectman of the Town of Durham, as elected official to the Durham Building Inspector and to the Durham Agricultural Fair Association, which owns the property.

AT&T operates under licenses issued by the Federal Communications Commission (FCC) to provide cellular and PCS mobile telephone service in Middlesex County, which includes the area to be served by AT&T's proposed temporary installation. The proposed temporary facility would be installed on property owned by the Durham Agricultural Fair Association.

Proposed Temporary Facility

The proposed temporary cell site meets the criteria set forth in R.C.S.A § 16-50j-72(d) for temporary cellular service for events of statewide significance. The site is necessary to provide additional system capacity to accommodate increased communication needs during the Fair.

The Durham Agricultural Fair will be held at the Durham Fairgrounds off CT Route 17 on September 26th – 29th, 2019.

The temporary cell site will be located off Town House Road in Durham on property owned by the Durham Agricultural Fair Association. An e-mail from the President of the Agricultural Fair Association authorizing AT&T's use of the property for this purpose is attached. Electric power will be provided by the Agricultural Fair Association.

AT&T's equipment will be deployed to the Fairgrounds on or around August 19th. The site will begin on-air operations on or around September 6th and be removed on or around October 4th.

AT&T's temporary cell site will consist of radio equipment installed in a trailer-mounted unit referred to as a "Cell on Light Truck" (COLT). The COLT is 33 feet long, 8 feet wide and 12 ½ feet high. The COLT carries three integrated pneumatic masts, two of which can be extended to a height of 38 ft above ground level, while the third can be extended to a height of 59 ft above ground level. Guy lines will stabilize and support the antenna masts when extended. The proposed temporary cell site will not increase noise levels by six decibels or more.

The two shorter masts will be fitted with two (2) Kathrein antennas, one (1) CCI antenna and one (1) Matsing antenna, at a centerline height of 38 feet above ground level. Three (3) Kathrein panel antennas will be mounted to the taller mast at a centerline height of 50 feet, and one (1) Galtronics omni antenna will be mounted on the roof of the COLT at 20 feet.

Power Density Calculations

AT&T's temporary cell site will not result in a total radio frequency electromagnetic radiation power density, measured at six feet above ground level at the COLT location, at or above State or Federal standards. The following table shows the worst-case power density calculations with 10dB reduction at the temporary COLT site.

Transmissions	# of Channels	ERP/Ch (W)	Antenna Centerline Height (ft)	Power Density (mW/cm^2)	Freq. Band (MHz**)	Limit S (mW /cm^2)	%МРЕ
AT&T LTE	2	500	50	0.1858	700	0.4667	3.98%
AT&T LTE	5	500	38	0.8780	700	0.4667	18.81%
AT&T LTE	10	500	38	1.7560	1900	1.0000	17.56%
AT&T LTE	6	500	38	1.0536	2300	1.0000	10.54%
AT&T 5G	1	500	20	0.9174	850	0.5667	16.19%
Site Total	MARKET BELLEVI			K. A. S.			67.08%

^{**} Please note that the standard power density equation provided by the Council in its memo of January 22, 2001 incorporates a ground reflection factor of 2.56 as described in FCC OFT Bulletin No. 65

This power density calculation shows that AT&T's temporary transmissions for the COLT installation will result in a power density corresponding to approximately 67% of the ANSI/IEEE

standard for uncontrolled environments. Therefore, total worst-case power density levels adjacent to the COLT would be within applicable standard limits.

Conclusion

For the foregoing reasons, AT&T respectfully requests that the Council acknowledge AT&T's Notice of Exempt Modification for the temporary cell site to be operated during the 2019 Durham Agricultural Fair pursuant to R.C.S.A. § 16-50j-72(d).

Please feel free to call me at (860) 670-9068 with any questions regarding this Notice. Thank you for your consideration in this matter.

Sincerely,

Mark Roberts

QC Development

Consultant for AT&T

Attachments

cc: The Honorable Laura L. Francis – Elected Official

Dick McManus - Building Inspector

Durham Agricultural Fair Association - Property Owner

Durham, CT: Commercial Property Record Card

Parcel ID Card Routing No Location State Class Zoning Acres D0079000 48 02+58 13 24 TOWN HOUSE RD 30.510 4 MR/FR 950 - n/a

Living Units

1

Owner Information

Durham Agricultural Fair Assoc

Deed Information

Book/Page: 69/431

Deed Date: 1965/12/09

Building Information

Building No: 2

Year Built: 1930

No of Units:

Structure Type: Food Stand

Grade: D **Identical Units:** 1

Valuation

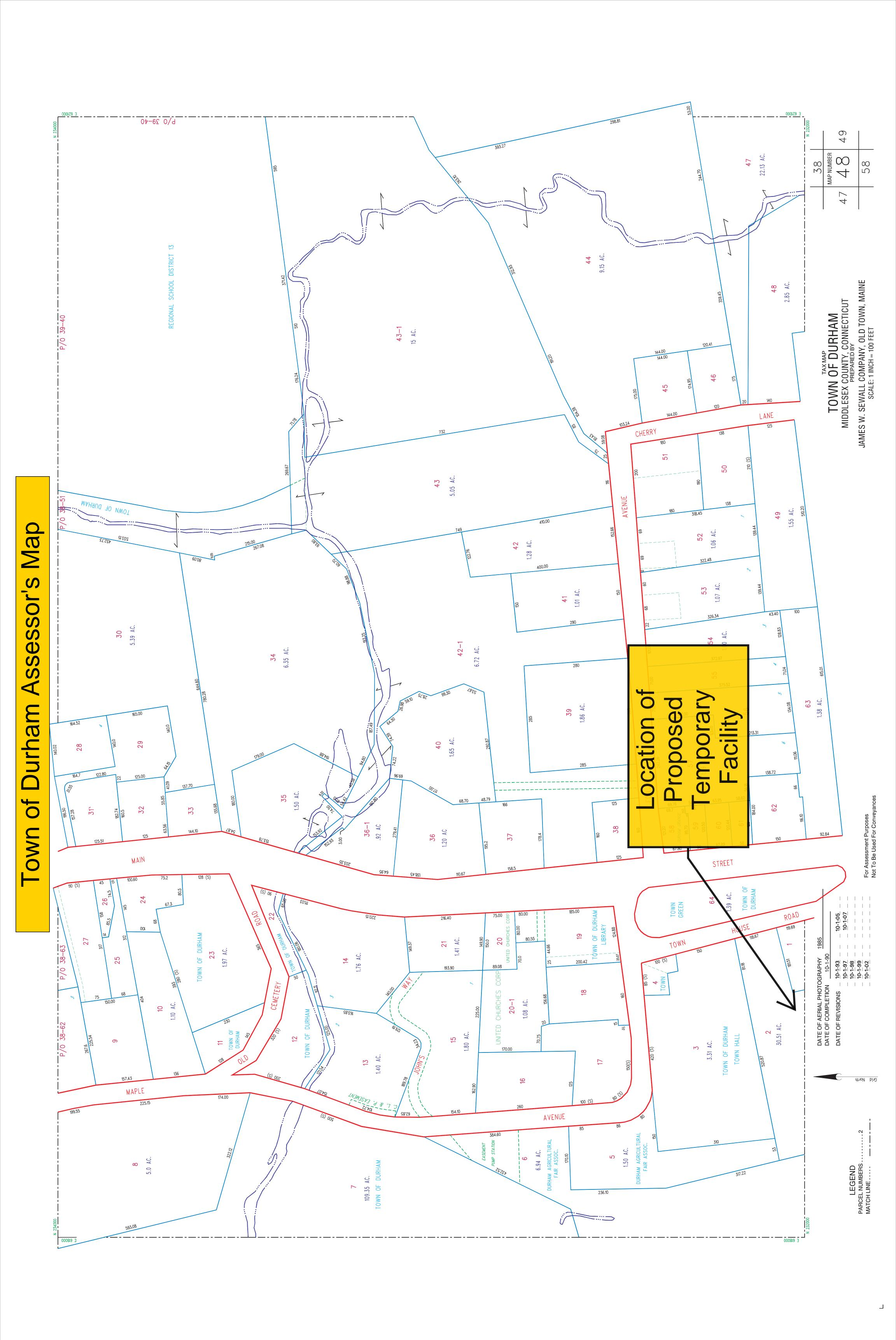
Land: \$1,918,000 Building: \$2,460,600 Total: \$4,378,600 Net Assessment: \$3,065,020

Sales History

Price Book/Page Date Type Validity **Out Building Information** Structure Code Width Lgth/SqFt Year **RCNLD** 12 1990 **Utility Frame** 6 \$490 **Utility Frame** 10 12 1930 \$820 **Utility Frame** 12 13 1930 \$1,060 **Utility Frame** 10 12 2002 \$990

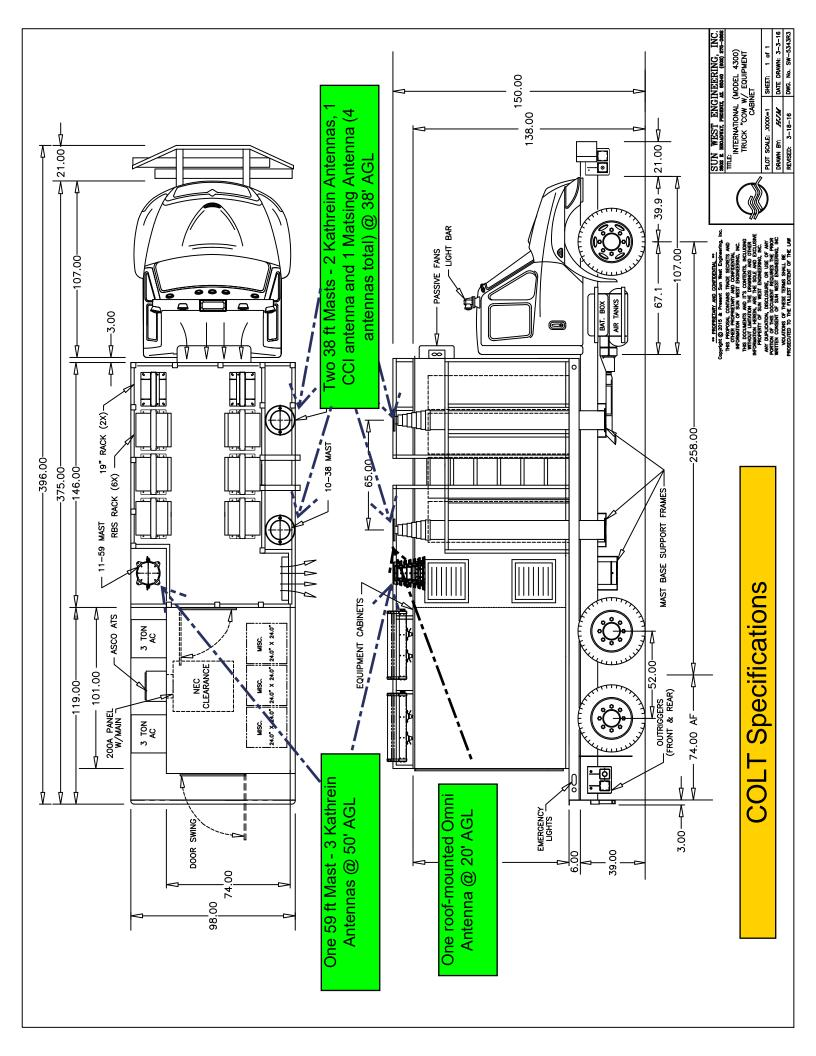
Property Picture











From: Daniel Miramant [mailto:dmiramant@aol.com]

To: Frank Kelley


Subject: CT2301 – 2019 - DURHAM FAIR COW - OWNER LOA

Sent: Thursday, July 11, 2019 9:41 AM

To: Frank Kelley

"This email authorizes AT&T Wireless and/or its authorized agent to file for all necessary federal, state or local permits and approvals for the proposed temporary wireless telecommunications facility located at The Durham Fairgrounds 24 Townhouse Road, Durham, CT"

Daniel Miramant
President
Durham Agricultural Fair Association
860-559-2421





Cut on dotted line.

Instructions

- 1. Each Click-N-Ship® label is unique. Labels are to be used as printed and used only once. DO NOT PHOTO **COPY OR ALTER LABEL.**
- 2. Place your label so it does not wrap around the edge of the package.
- 3. Adhere your label to the package. A self-adhesive label is recommended. If tape or glue is used, DO NOT TAPE OVER BARCODE. Be sure all edges are secure.
- 4. To mail your package with PC Postage®, you may schedule a Package Pickup online, hand to your letter carrier, take to a Post Office™, or drop in a USPS collection box.
- 5. Mail your package on the "Ship Date" you selected when creating this label.

Click-N-Ship® Label Record

USPS TRACKING #: 9405 5036 9930 0063 7757 39

468625509 07/20/2019 Trans. #: Print Date: Ship Date: 07/20/2019 07/22/2019 Delivery Date:

Priority Mail® Postage: \$7.35 Total

From: MARK J ROBERTS


> QC DEVELOPMENT PO BOX 916

STORRS CT 06268-0916

LAURA L FRANCIS

TOWN OF DURHAM 30 TOWN HOUSE RD CC: DICK MCMANUS DURHAM CT 06422-2118

* Retail Pricing Priority Mail rates apply. There is no fee for USPS Tracking® service on Priority Mail service with use of this electronic rate shipping label. Refunds for unused postage paid labels can be requested online 30 days from the print date.





Cut on dotted line.

Instructions

- 1. Each Click-N-Ship® label is unique. Labels are to be used as printed and used only once. DO NOT PHOTO **COPY OR ALTER LABEL.**
- 2. Place your label so it does not wrap around the edge of the package.
- 3. Adhere your label to the package. A self-adhesive label is recommended. If tape or glue is used, DO NOT TAPE OVER BARCODE. Be sure all edges are secure.
- 4. To mail your package with PC Postage®, you may schedule a Package Pickup online, hand to your letter carrier, take to a Post Office™, or drop in a USPS collection box.
- 5. Mail your package on the "Ship Date" you selected when creating this label.

Click-N-Ship® Label Record

USPS TRACKING #: 9405 5036 9930 0063 7757 46

468625509 07/20/2019 Trans. #: Print Date: Ship Date: 07/20/2019 07/22/2019 Delivery Date:

Priority Mail® Postage: Total

From: MARK J ROBERTS

QC ENTERPRISES LLC 340 HANKS HILL RD STORRS CT 06268-2355

MR. DANIEL MIRAMANT

DURHAM AGRICULTURAL FAIR ASSOCIATION

PO BOX 225

DURHAM CT 06422-0225

Retail Pricing Priority Mail rates apply. There is no fee for USPS Tracking® service on Priority Mail service with use of this electronic rate shipping label. Refunds for unused postage paid labels can be requested online 30 days from the print date.

UNITED STATES
POSTAL SERVICE ®

Thank you for shipping with the United States Postal Service! Check the status of your shipment on the USPS Tracking® page at usps.com

⊕

DATE

CHECK NO.

AMOUNT

June 28, 2019

67641 \$******625.00

PAY TO THE ORDER OF Connecticut Siting Council

10 Franklin Sq

New Britain, CT 06051

Con z. Will

"O67641" CO11400495C 000089877441"

CONNO3 Connoctiont	Siting Council	SAI SITE ACQUISITION, LLC		67641	
CONNO3 Connecticut DATE INVOICE NO.	DESCRIPTION	1	INVOICE AMOUNT	DEDUCTION	BALANCE
6-28-19CR062819	Durham Fair (625.00		625.00
CHECK 6-28-19	CHECK 67641	TOTALS	625.00		625.00