### STATE OF CONNECTICUT CONNECTICUT SITING COUNCIL

#### IN RE:

APPLICATION OF HOMELAND TOWERS, LLC AND NEW CINGULAR WIRELESS PCS, LLC d/b/a AT&T FOR A CERTIFICATE OF ENVIRONMENTAL COMPATIBILITY AND PUBLIC NEED FOR THE CONSTRUCTION, MAINTENANCE, AND OPERATION OF A TELECOMMUNICATIONS FACILITY AT 183 SOUNDVIEW LANE, TOWN OF NEW CANAAN, CONNECTICUT

DOCKET NO. 487

July 20, 2020

# HOMELAND TOWERS, LLC AND NEW CINGULAR WIRELESS PCS, LLC d/b/a AT&T LATE-FILED EXHIBITS

Homeland Towers, LLC and AT&T (the "Applicants") respectfully submit the following late-filed exhibits and information in response to the Connecticut Siting Council's request at the July 9, 2020 evidentiary hearing for the above-referenced proceeding:

- a) Provide a copy of the Site Location Map behind Tab 4 of the Application with the Wiley, Sweeney and Sosnick properties labeled.
  - Please see the Site Location Map in Attachment 1 with the Wiley, Sweeney and Sosnick properties labeled.
- b) Provide a copy of the Site Location Map behind Tab 4 of the Application with the projected tower visibility areas identified for the Wiley, Sweeney and Sosnick properties, as applicable.
  - Please see the Site Location Map in Attachment 2 which includes projected tower visibility for the Wiley, Sweeney and Sosnick properties.
- c) Provide the ground elevation of the Wiley residence as compared to the ground elevation of the proposed tower.
  - The ground elevation of the Wiley residence is  $465\pm$  AMSL and the ground elevation of the proposed tower is  $502.3\pm$  AMSL. Please see the topographic map included in Attachment 3.
- d) Provide a copy of the survey of Town of New Canaan residents regarding wireless towers.
  - A copy of the "Town of New Canaan Cell Phone Survey" is included in Attachment 4.
- e) Provide a copy of the agreement between Homeland Towers LLC and the Town of New Canaan regarding the responsibility for costs related to possible pipe damage in or around the proposed access drive.
  - Please see the Homeland Letter to the Town of New Canaan included in Attachment 5.

#### **CERTIFICATE OF SERVICE**

I hereby certify that on this day the foregoing was sent electronically to the Connecticut Siting Council and the service list below with one hard copy sent to the Connecticut Siting Council, in accordance with Connecticut Siting Council directives.

July 20, 2020

Lucia Chiocchio Cuddy & Feder LLP 445 Hamilton Ave,14<sup>th</sup> Floor White Plains, NY 10601 (914)-761-1300 Attorneys for the Applicants

Lucia Chrocchio

#### **Soundview Neighbors Group**

Hugh C. Wiley Judith R. Wiley 173 Soundview Lane New Canaan, CT 06840 (203) 984-5156 wileyhugh@gmail.com

Joseph E. Sweeney Kathleen A. Sweeney 155 Soundview Lane New Canaan, CT 06840 (203) 858-3148 JoeNewCanaan@gmail.com

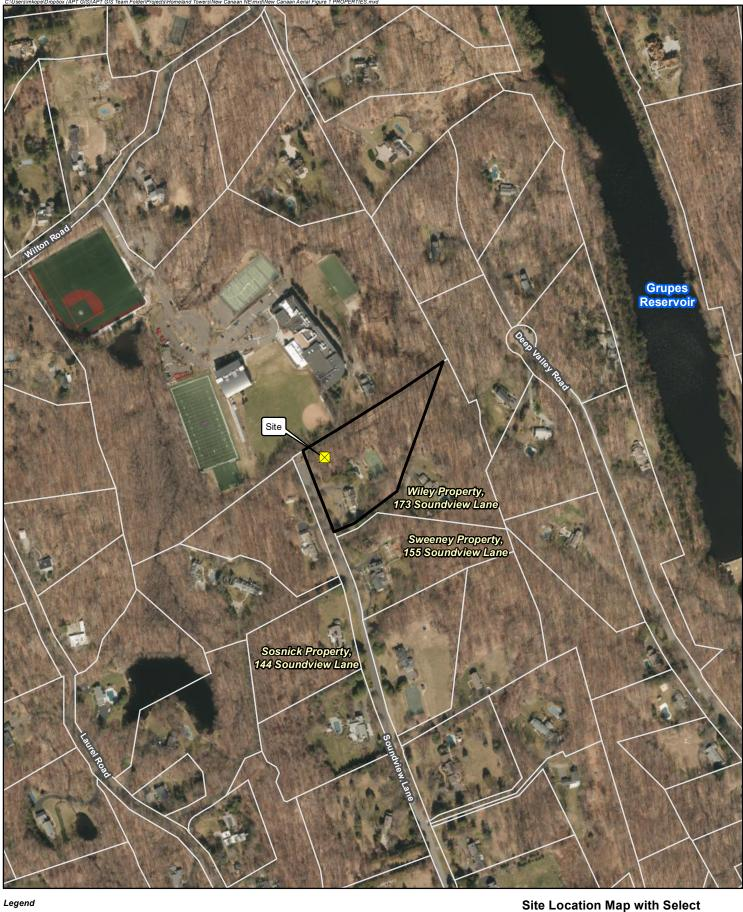
Steven Sosnick Miriam H. Sosnick 144 Soundview Lane New Canaan, CT 06840 (203) 972-6993 mssosnick@att.net John W. Cannavino, Esq. Cummings & Lockwood LLC 6 Landmark Square Stamford, CT 06901 (203) 351-4447 jcannavino@cl-law.com

#### St. Luke's School/St. Luke's Foundation, Inc.

Christopher Rosow, Member, St. Luke's Board of Trustees Julia Gabriele, Associate Head of School and Chief Financial Officer St. Luke's School/St. Luke's Foundation, Inc. 377 North Wilton Road New Canaan, CT 06820 gabrielej@stlukesct.org Christopher.rosow@gmail.com

cc: Raymond Vergati; Manuel Vicente; Harry Carey; Brian Leyden

### **ATTACHMENT 1**





Subject Property

Approximate Parcel Boundary (CTDEEP GIS)

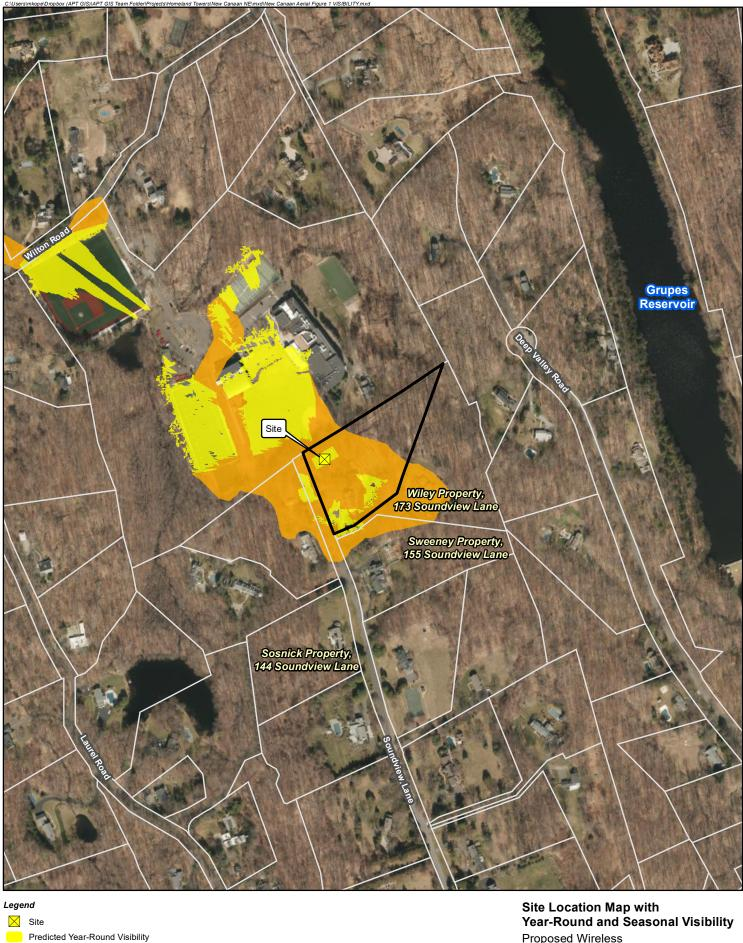


# Site Location Map with Select Adjacent Properties Identified

Proposed Wireless Telecommunications Facility CT027-New Canaan Northeast 183 Soundview Lane New Canaan, Connecticut



### **ATTACHMENT 2**



Areas of Potential Seasonal Visibility

Subject Property

Approximate Parcel Boundary (CTDEEP GIS)

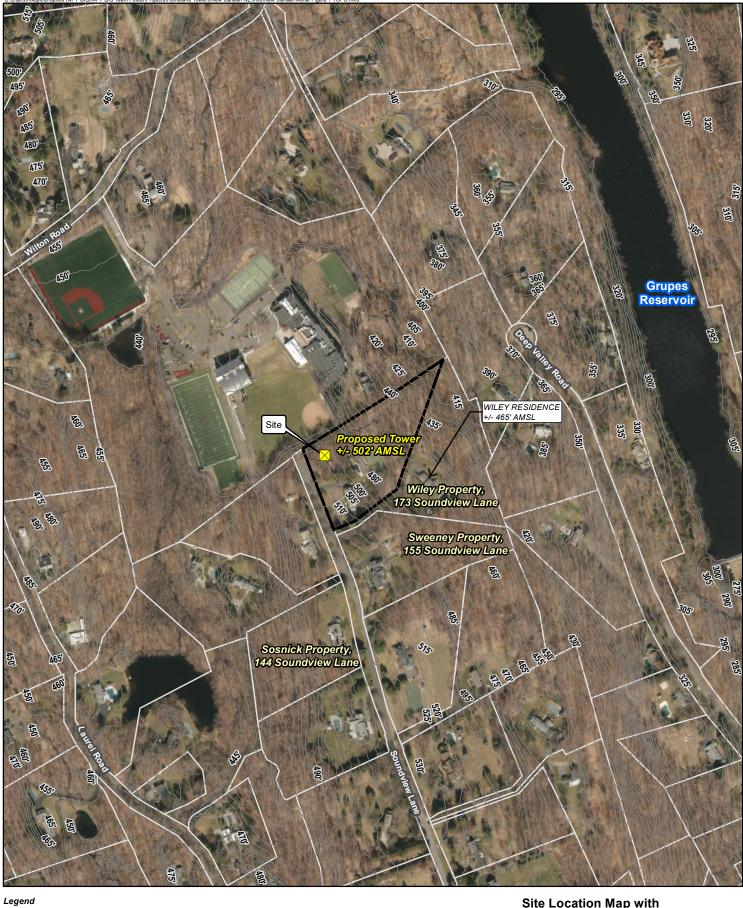
<u>Map Notes:</u>
Base Map Source: 2016 CT ECO Imagery
Map Scale:1 inch = 400 feet
Map Date: July 2020



Proposed Wireless Telecommunications Facility CT027-New Canaan Northeast 183 Soundview Lane New Canaan, Connecticut



# **ATTACHMENT 3**



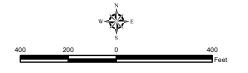


5-foot Contour Line



Approximate Parcel Boundary (CTDEEP GIS)

Map Notes: Base Map Source: 2016 CT ECO Imagery; 2016 CT ECO LIDAR 5' Contours Map Scale:1 inch = 400 feet Map Date: July 2020



# Site Location Map with Topographic Contours

Proposed Wireless Telecommunications Facility CT027-New Canaan Northeast 183 Soundview Lane New Canaan, Connecticut



## **ATTACHMENT 4**

# New Canaan Cell Phone Survey

Results Through October 25, 2012

# Do you use cell phones within New Canaan on a regular basis?

Yes 95%

No 5%

# What Street Do You Live On?

Residents from 175 streets responded to the survey.

There are about 340 streets in New Canaan.

# How Many Cell Phones Does Your Family Use Within New Canaan?

Respondents reported an average of three cell phones per family.

# Please Indicate Which Wireless Service(s) You Use

AT&T 275 Verizon 234 T-Mobile 49 Sprint 29 Others 14

459 Respondents

Totals to more than 459 because of multiple responses from respondents

# Where in New Canaan Does Your Cell Phone Work Best?

Downtown 401
South 116
East 23
North 13
West 9

423 Respondents

Totals to more than 423 because of multiple responses from respondents

# Where in New Canaan Does Your Cell Phone Get Poor or No Service?

North 287
East 186
West 176
South 79
Downtown 7

399 Respondents

Totals to more than 399 because of multiple responses from respondents

# Have You Ever Made a Call in New Canaan Which Was Not Completed or Dropped?

Yes 94% No 6%

# Have You Ever Made a Call in New Canaan in an Emergency Situation (Police, Fire, Ambulance) Which Was Not Completed or Dropped?

Yes 12% No 88%

If You Have Ever Made a Call in New Canaan in an Emergency Situation (Police, Fire, Ambulance) Which Was Not Completed or Dropped......

# What Was The Emergency?

Power Lines/Trees Down
Accident
Fire
Medical
Other
436 Respondents

# Do You Support Building More Cell Towers in New Canaan?

Yes 91% No 9%

# Do You Support Building More Cell Towers in New Canaan?

# Comments:

Within Reason, Considering Location and Aesthetics
Absolutely, More the Better, Vital
Time to Join the 21st Century
Emergency Service Concerns
Not in My Back Yard
In My Back Yard
Towers are Awful or Ugly

# Do You Think Cell Phone Service in New Canaan Is Acceptable the Way It Is and No Further Service Improvements or Towers Are Necessary?

No 90% Yes 10%

# Do You Think Cell Phone Service in New Canaan is Acceptable the Way It Is and No Further Service Improvements of Towers Are Necessary?

## Comments:

Service is a disaster, lousy, a joke, totally unacceptable.

Need to provide coverage to entire town for emergency services.

Real estate values are affected by poor service.

We're in the 21<sup>st</sup> century, not the Dark Ages...total coverage is expected today.

Worst service in Fairfield County; third-world countries have better service.

I support a tower on public land in northern New Canaan.

# **ATTACHMENT 5**



June 30, 2020

VIA Certified Mail
Kevin Moynihan, First Selectman
Town of New Canaan Connecticut
77 Main St., 1st Floor
New Canaan, CT 06840

Re: <u>20' Wide Drainage Easement Located at 183 Soundview Lane, New Canaan, CT 06840</u> (the "Property")

Dear First Selectman Moynihan:

Reference is made to that certain Option and Ground Lease Agreement dated as of December 13, 2017, as amended by that certain First Amendment to Option and Ground Lease Agreement dated as of April 15, 2019 (collectively, the "Lease") by and between HOMELAND TOWERS, LLC, a New York limited liability company, as lessee ("Lessee") and KEITH S. RICHEY and MARINA O. RICHEY, as lessor, ("Lessor"). Pursuant to the Lease, Lessor leases to Lessee a portion of the above-referenced Property described as the "Lease and Compound Area" and depicted on the Site Plan attached hereto as Exhibit A (the "Site Plan"). A portion of the Property is also encumbered by a nonexclusive 20' wide drainage easement granted to the Town of New Canaan (the "Town") and evidenced by that certain Right of Way in favor of the Town recorded December 31, 1969 in Book 203, Page 267 of the Fairfield County Records (the "Drainage Easement").

Pursuant to the Drainage Easement, the Town operates and maintains a 15" reinforced concrete pipe with an estimated bottom of pipe located approximately 8-9' below grade (the "<u>Drainage Pipe</u>") within the boundaries of the Drainage Easement as depicted on the Site Plan. As a precondition to granting approval for Lessee's construction and operation of a telecommunications facility on the Property under the Lease, the Town requires that Lessee agree to repair any damage to the Drainage Pipe which is directly located below Lessee's 12' wide gravel access drive (as depicted on the Site Plan, the "<u>Access Drive</u>") and directly caused by Lessee's construction and operation of such facility. Lessee has agreed to repair such damage subject to the terms and conditions stated in this letter. Lessee shall not be responsible for any damage to sections of the Drainage Pipe that are not located below the Access Drive.

The Town and Lessee (hereinafter the "<u>Parties</u>") agree that the current structural condition of the Drainage Pipe is satisfactory and detailed in that certain ONEVAC, LLC Inspection Report dated January 30, 2020, a copy of which is attached hereto as <u>Exhibit B</u>. The Parties further agree that Lessee shall be responsible for the repair of any damage done to the Drainage Pipe which is directly located below the Access Drive and that is directly caused by the negligence or willful misconduct of Lessee or its agents, licensee, invitees or contractors in the construction, maintenance or operation of the telecommunications facilities.



The terms and conditions in this letter shall be binding upon the successors and assigns of Lessee under the Lease.

Sincerely,

Manuel J. Vicente President



Exhibit A Site Plan

See attached



S SADDLEBROOK DRIVE KILLINGWORTH, CT 06419 WWW.ALLPOINTSTECH.COM PHONE: (860)-663-1697 FAX: (860)-663-0935

#### **APT FILING NUMBER: CT283450**

LE-1

**SCALE: AS NOTED** DRAWN BY: CSH **CHECKED BY: RCB** 

**DATE: 08/16/17** 

HOMELAND TOWERS 9 HARMONY STREET 2ND FLOOR

DANBURY, CT 06810

**HOMELAND TOWERS: NEW CANAAN NORTHEAST: CT027** 

**NEW CANAAN NORTHEAST: CT027 183 SOUNDVIEW LANE NEW CANAAN, CT 06840** 

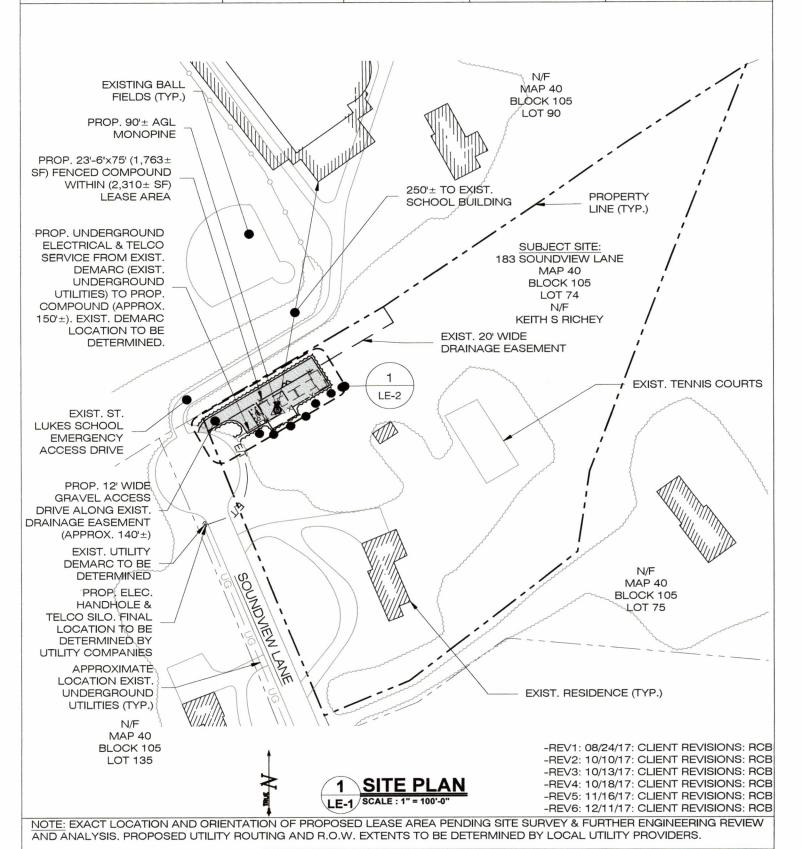




Exhibit B Inspection Report

See attached



### **Inspection Report**

Date: 1/30/2020	Job # :	Weather:	Operator : David Wilburn	Section #:	Section name :
Present :	Vehicle :	Camera :	Preset :	Cleaned : no	Rate :

Street 1: Street 2:

Soundview La

Map # 1: Map # 2:

From MH: To MH:

Cb 1 Culvert

City:

**New Canaan** 

VCR#: Media #: Section length: Joint length:

202.10 ft

Insp. method:

Reason of inspection:

gen. condition control

Pipe shape : Pipe size:

round

Section type:

storm water

Pipe material :

15 inch RCP

Area:

Lining:

Remarks:

	1:518	Position	Observation	MPEG	Photo	Rate
	(Cb 1)					
		3.00	inspection begins at upstream manhole / Cb 1	00:00:01	1_1_1_30012020_1 1044_A.JPG	2
	Θ	20.60	service connection, at 12 o'clock / 20' Out Fr Cb 1 Dp 6' 7"	00:02:17	1_1_2_30012020_1 1406_A.JPG	2
	Θ	45.85	service connection, at 12 o'clock / 45' Out Fr Cb 1 Dp 8' 1"	00:03:13	1_1_3_30012020_1 1544_A.JPG	2
<b>\$</b>	<b>©</b>	70.30	service connection, at 12 o'clock / 70' Out Fr Cb 1 Dp 7' 10"	00:04:05	1_1_4_30012020_1 1729_A.JPG	2
	Θ	90.75	service connection, at 12 o'clock / 90' Out Fr Cb 1 Dp 7' 4"	00:04:46	1_1_5_30012020_1 1906_A.JPG	2
	0	110.85	service connection, at 12 o'clock / 110 ' Out Fr Cb 1 Dp 7' 9"	00:05:25	1_1_6_30012020_1 2038_A.JPG	2
	0	130.70	service connection, at 12 o'clock / 130 ' Out Fr Cb 1 Dp 7' 3"	00:06:07	1_1_7_30012020_1 2202_A.JPG	2
	Θ	<u>151.30</u>	service connection, at 12 o'clock / 150' Out Fr Cb 1 Dp 6' 5"	00:06:48	1_1_8_30012020_1 2329_A.JPG	2
	0	171.70	service connection, at 12 o'clock / 170 ' Out Fr Cb 1 Dp 5'	00:07:27	1_1_9_30012020_1 2507_A.JPG	2
	Culvert	202.10	inspection ends at downstream manhole / 200' Out Fr Cb 1 End Of Inspection Culvert	00:08:24	1_1_10_30012020_ 22704_A.JPG	1

### **Inspection Pictures**

City:	Street :	Date :	Section #:	Section name :
New Canaan	Soundview La	1/30/2020	1	

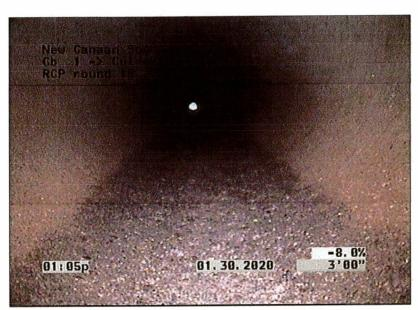


Photo: 1\_1\_1\_30012020\_121044\_A.JPG, 00:00:01 inspection begins at upstream manhole / Cb  $\,$  1

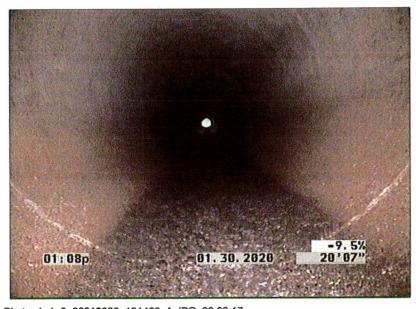


Photo: 1\_1\_2\_30012020\_121406\_A.JPG, 00:02:17 service connection, at 12 o'clock / 20' Out Fr Cb 1 Dp 6' 7"



**Inspection Pictures** 

City:	Street :	Date :	Section #:	Section name :
New Canaan	Soundview La	1/30/2020	1	




Photo: 1\_1\_3\_30012020\_121544\_A.JPG, 00:03:13 service connection, at 12 o'clock / 45' Out Fr Cb 1 Dp 8' 1"




Photo: 1\_1\_4\_30012020\_121729\_A.JPG, 00:04:05 service connection, at 12 o'clock / 70' Out Fr Cb 1 Dp 7' 10"

**Inspection Pictures** 

City: Street: Date: Section #: Section name:

New Canaan Soundview La 1/30/2020 1




Photo: 1\_1\_5\_30012020\_121906\_A.JPG, 00:04:46 service connection, at 12 o'clock / 90' Out Fr Cb 1 Dp 7' 4"

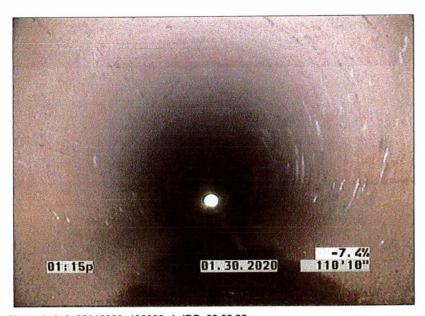


Photo:  $1_1_6_30012020_122038_A$ JPG, 00:05:25 service connection, at 12 o´clock / 110 ' Out Fr Cb 1 Dp 7' 9"

### **Inspection Pictures**

г	014	Street :	Date:	Section #:	Section name :
1	City:	Sueet.	Date.	0000000	
1	Name Canana	Soundview La	1/30/2020	1	i e

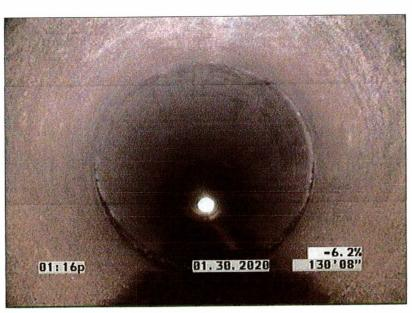


Photo: 1\_1\_7\_30012020\_122202\_A.JPG, 00:06:07 service connection, at 12 o'clock / 130 ' Out Fr Cb 1 Dp 7' 3"




Photo: 1\_1\_8\_30012020\_122329\_A.JPG, 00:06:48 service connection, at 12 o'clock / 150' Out Fr Cb 1 Dp 6' 5"



Inspection Pictures

City: Street: Date: Section #: Section name:

New Canaan Soundview La 1/30/2020 1




Photo: 1\_1\_9\_30012020\_122507\_A.JPG, 00:07:27 service connection, at 12 o'clock / 170 ' Out Fr Cb 1 Dp 5'




Photo:  $1_1_{0.30012020_122704\_A.JPG, 00:08:24$  inspection ends at downstream manhole / 200' Out Fr Cb 1 End Of Inspection Culvert