

WOODROW DRIVE NORTHEAST +/- 0.90 MILE








рното	LOCATION	ORIENTATION	DISTANCE TO SITE	VISIBILITY
28	WOODROW DRIVE	NORTHEAST	+/- 0.83 MILE	SEASONAL








		0		1
29	LOVERS LANE	NORTH	+/- 0.48 MILE	





SEASONAL



 LOCATION	ONENTATION	DISTANCE TO SITE
LOVERS LANE	NORTH	+/- 0.48 MILE

29





SEASONAL




ALL-POINTS TECHNOLOGY CORPORATION











рното	LOCATION	ORIENTATION	DISTANCE TO SITE	VISIBILITY
31	LOVERS LANE	NORTHWEST	+/- 0.34 MILE	YEAR ROUND







РНОТО	LOCATION	ORIENTATION	DISTANCE TO SITE	VISIBILITY
31	LOVERS LANE	NORTHWEST	+/- 0.34 MILE	YEAR ROUND







РНОТО	LOCATION	ORIENTATION	DISTANCE TO SITE	VISIBILITY
32	MAPLEWOOD DRIVE	NORTHWEST	+/- 0.32 MILE	YEAR ROUND







32	MAPLEWOOD DRIVE	NORTHWEST	+/- 0.32 MILE	YEAR ROUND
рното	LOCATION	ORIENTATION	DISTANCE TO SITE	VISIBILITY







рното	LOCATION	ORIENTATION	DISTANCE TO SITE	VISIBILITY
33	MACKINNON PLACE AT MORRIS LANE	WEST	+/- 0.36 MILE	YEAR ROUND







РНОТО	LOCATION	ORIENTATION	DISTANCE TO SITE	VISIBILITY
33	MACKINNON PLACE AT MORRIS LANE	WEST	+/- 0.36 MILE	YEAR ROUND



