



noto simulations are for discussion purposes only. Equipment and materials subject to availability. Final design may change pending client, public, and regulatory review

GREENWICH SUBSTATION AND LINE PROJECT


AIS SUBSTATION - 15' BRICK VENEER WALL

DATE: 3/1/16

TIME: 2:24 PM

LOOKING: SE







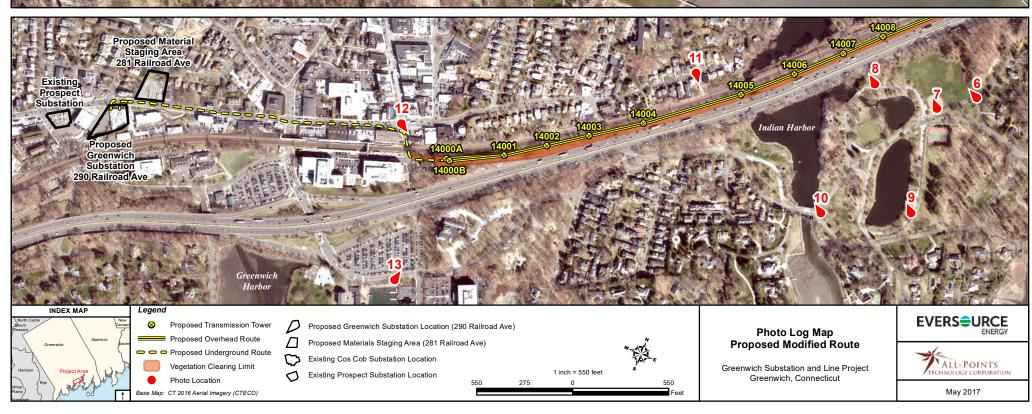




PHOTO LOCATION ORIENTATION

1 COS COB PARK WEST







PHOTO LOCATION ORIENTATION

1 COS COB PARK WEST








PHOTO LOCATION ORIENTATION

2 STATION DRIVE AT SACHEM ROAD SOUTHWEST







SOUTHWEST







SOUTHEAST













PHOTO LOCATION ORIENTATION
4 CIRCLE DRIVE SOUTHWEST



































































































PHOTO LOCATION ORIENTATION

12 INDIAN HARBOR DRIVE NORTH








PHOTO LOCATION ORIENTATION

12 INDIAN HARBOR DRIVE NORTH























PHOTO LOCATION ORIENTATION

14 MUSEUM DRIVE NORTHEAST







PHOTO LOCATION ORIENTATION

14 MUSEUM DRIVE NORTHEAST





