## ATTACHMENT 2

### Attachment 2

### Site Search Summary

AT&T develops "site search areas" to initiate a site selection process in areas where new wireless infrastructure is required to provide reliable wireless services to the public. A site search area is a general geographical location where the installation of a new wireless facility would address identified coverage and/or capacity constraints within wireless networks. Site search areas are also developed with an overall understanding of local terrain, tree canopies and other local morphologies and development patterns. Further consideration is given by wireless network operators on how any new wireless infrastructure will integrate into a wireless network based on the unique aspects of cellular design that include consumer mobility and the reuse of frequencies licensed by the FCC throughout the network's architecture.

In any site search area, AT&T seeks to avoid the unnecessary proliferation of towers in accordance with Connecticut Policy, while at the same time ensuring the quality of service provided by any proposed site to users of its network. Once a site search area is identified, real estate professionals will review the area with particular attention to any tall structures above the tree line which may exist in the site search area (e.g. water tanks, above ground transmission lines, church steeples). In the absence of any viable existing structures, parcels located within the site search area will be evaluated for the potential to construct and operate a new tower facility. In order to be viable, a tower site candidate must be capable of providing adequate coverage in wireless networks. In addition, all viable candidates must have a willing landowner with whom commercially reasonable lease terms may be negotiated.

As part of a site search process, real estate professionals will also typically review local zoning regulations to identify any community preferences articulated by regulation. They will also consider other municipal sources of information in

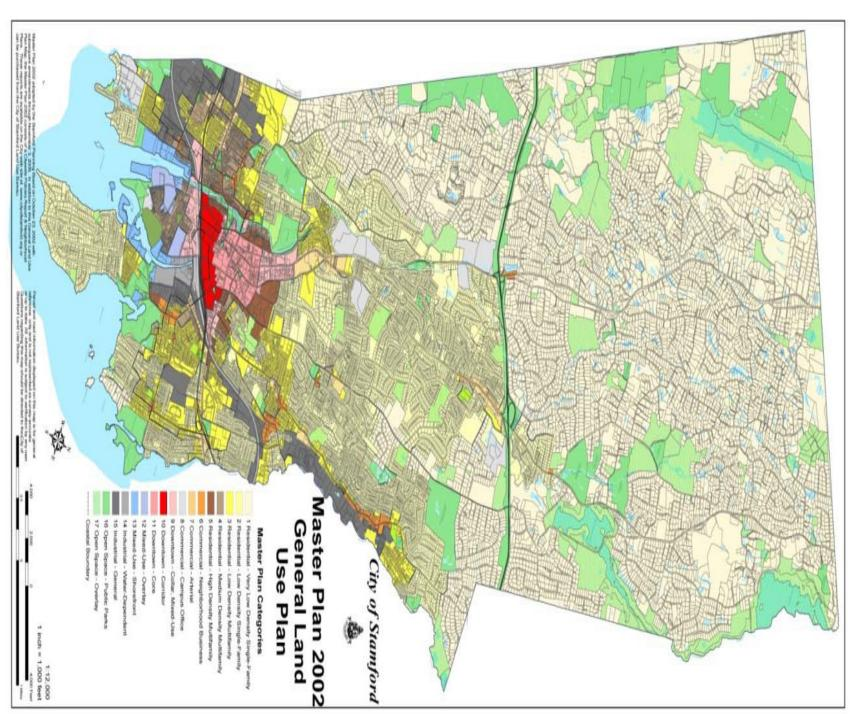
an effort to identify any other general community preferences related to tower facility siting. Overall, and based on the regulatory process set forth in state law that involves the Siting Council, AT&T evaluates tower site candidates and qualifies any candidates from the state's perspective, which is to balance the need for any new tower site and minimized environmental impacts where possible.

This particular search area in Stamford has been enlarged twice based on the lack of viable candidates. The search originally commenced around 2009 and was focused along Westover Road near Fort Stamford. It was later enlarged south into Greenwich to include the area near Mianus River Park and an Aquarion water treatment plant on Valley Road and then further enlarged east to include properties along West Hill Road in Stamford. The search by AT&T included review of protected open space, a prior request to the City to use Fort Stamford, requests to use the Roxbury Swim & Tennis Club, and AT&T engineering analysis and rejection of a site at the Turn of River Fire Station. AT&T also reviewed the Temple Beth-El Cemetery and Agudath Shalom Cemetery (deemed unbuildable based on wetlands in area where a site might be built). Other residential properties were considered and ultimately determined to be unavailable for tower siting.

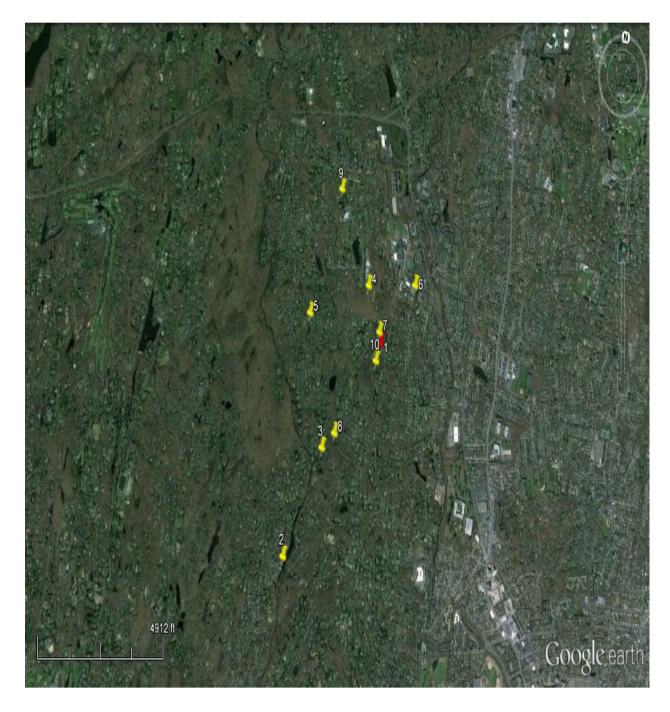
At this time, AT&T is proposing to provide coverage and improve the reliability of its network with a new tower facility at 560 West Hill Road in Stamford, Connecticut, a single family residential parcel of land at a higher elevation adjacent to Agudath Shalom Cemetery. A monopine structure has been proposed to address aesthetics in this otherwise residential area of the City and the tower compound carefully sited to account for environmental factors, including on-site wetlands. AT&T knows of no other alternatives that would better meet the State's tower siting criteria set forth in Section 16-50p of the Connecticut General Statutes.

188	7 Stamf	ord		Sites	Information
SITE #	Lat (North)	Long (West)	Address	Owner	NOTE
1	41.083889°	-73.567300°	560 West Hill Rd., Stamford	Deleo/Finn Property	AT&T Proposed Monopine
2	41.068125°	-73.579350°	455 Valley Rd., Greenwich	Aquarion Water Tank	CSC approved, Aquarion terminated lease after litigation was filed by residents and joined by Town of Greenwich. Not fully the same coverage and service area.
3	41.075795°	-73.574976°	611 Westover Rd., Stamford	Krieger Property	Unable to reach terms for a lease agreement.
4	41.087778°	-73.569722°	240 Roxbury Rd., Stamford	Roxbury Swim and Tennis Club	Board voted against moving forward with a tower proposal.
5	41.084903°	-73.578476°	Westover Rd & Canfield Dr., Stamford	Fort Stamford	City of Stamford property and historic site. City rejected proposal.
6	41.088583°	-73.562444°	62 Roxbury Rd., Stamford	Turn of River Fire Dept.	Rejected by RF. Coverage objective not met.
7	41.084640°	-73.567536°	559 West Hill Rd., Stamford	Karwosky Property	Landlord rejected due to concern over size of proposed facility in relation to size of property owned.
8	41.076950°	-73.573259°	121 Carriage Rd., Stamford	Galluzzo Property	Considerable wetlands and conservation land.
9	41.094514°	-73.575095°	Roxbury Rd., Stamford	Temple Beth-El Cemetery	Rejected by RF. Coverage objective not met.

10	41.082560°	-73.567775°	West Hill Rd.,	Agudath Shalom	Areas not dedicated to burial plots were
			Stamford	Cemetery	visually identified as wet and potentially
					undevelopable.



### Site Search Map





445 Hamilton Avenue, 14th Floor White Plains, New York 10601 Tel 914.761.1300 Fax 914.761.5372 www.cuddyfeder.com

July 8, 2009

### VIA EMAIL & FEDEX

Parks & Recreation Commission
c/o Laurie Albano, Superintendent Of Recreation
City of Stamford
Stamford Government Center
888 Washington Boulevard, 1st Floor
Stamford, Connecticut 06901
EMAIL: lalbano@ci.stamford.ct.us

Re: AT&T

Fort Stamford Westover Road

Flagpole Wireless Communications Facility

### Dear Commissioners:

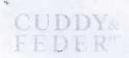
We are writing to you on behalf of our client New Cingular Wireless PCS, LLC ("AT&T") to discuss the potential siting of a "stealth" flagpole telecommunications facility at Fort Stamford Park. Our client has spoken with representatives of the Mayor's Office and the Planning & Zoning Department which have in turn referred us to your Commission. We understand the Parks & Recreation Commission has oversight of Fort Stamford Park and as such your input and advice on any such use of the park is being sought by AT&T and other City agencies.

At this time, we understand that this matter has been placed on your agenda for next Wednesday July 15<sup>th</sup> as a discussion item. AT&T representatives look forward to meeting with you at that time and we thought some additional information and background on AT&T's interest in Fort Stamford Park would be helpful in advance.

### Need for Wireless Service in the Area Around Fort Stamford Park

AT&T customers have poor or no service in the area around Westover and Valley Roads south of the Merritt Parkway and north of Palmers Hill Road. AT&T currently operates facilities on a number of surrounding sites in Greenwich and Stamford, yet none provide service to the area noted above where AT&T has a deficiency in its coverage. Enclosed is a map of AT&T's existing coverage with existing and proposed sites indicated including proposed site number S1887 which is the Fort Stamford Park location. As you can see from the map, this is an area of very poor coverage in AT&T's network (red color) where a new facility is required in order to provide reliable service to residents and visitors to the area. Further, that the facility needs to be located in the vicinity of the Westover and Valley Road intersection in order to effectively fill the gaps in service in this part of Stamford.





### Lack of Alternatives in the Westover/Valley Road Area of Stamford

As the Commission is no doubt aware, this area of Stamford consists almost entirely of single family residences. Fort Stamford Park is one of the only known non-residential uses in the immediate area of the Westover/Valley Road intersection. The only other similar parcel is nearby Mianus State Park where private towers (as opposed to State facilities) are not permitted under State law. As such, AT&T has first sought the City's permission to explore siting of a wireless facility in Fort Stamford Park prior to any discussions with others about possible use of residential properties in the area. Of note, a more controversial plan by another carrier to install a tower on a small residential property in North Mianus is well south of AT&T's area of need and completely unrelated to this proposal.

### Fort Stamford Park

We understand that Fort Stamford Park was a revolutionary war fortification with four square earthworks known as redoubts which are resources listed on the National Register of Historic Places. Further that in the early 1970s, the City acquired the property which had been part of the Goodbody estate in order to establish a "historic park". Later in the 1970s a plan was developed to build a museum and educational facility on the property to be called Fort Stamford Heritage Center which was ultimately opened in 1978. Apparently, in the mid 1980s, the museum and educational facility, which was run by Fort Stamford Restoration, Inc., ceased operations at the property for financial reasons and the building was turned over to the City of Stamford. In 1990, we understand that artifacts and other materials were relocated to the Stamford Historical Society Museum and the building no longer serves as a museum facility. We are advised that the property and building are currently maintained by the City's Parks and Recreation Commission.

### AT&T Project and Proposal

In light of the nature of Fort Stamford Park and the surrounding residential area, AT&T would propose a facility in which its antennas were completely enclosed within a flagpole structure no more than 80' in height. The facility would be secure, unmanned and remotely monitored 24 hours a day, 7 days a week. A technician in a light duty truck would generally visit the site only once a month. The facility would require no water or sewer infrastructure and would not generate any smoke, noise, gas or other environmental impacts.

An existing flagpole at the Park itself could be replaced and associated equipment either located in a shelter designed in keeping with the architecture of the area or in the existing on-site building originally built as a museum. AT&T's belief is that such a design would provide the public with needed service while remaining sensitive to the current and historic use of Fort Stamford and minimize any views from adjacent residential properties which are well buffered by vegetation. Pictures of similar facilities at parks and monuments are enclosed for your reference. We note that flagpole structures can also be viewed nearby in Greenwich across from Byram Park and in New Canaan at New Canaan Country Club.





AT&T's usage of a small area of the park would naturally have to be subject to a long term lease agreement with the City. As part of the proposal, AT&T would pay the City rent which would be a source of revenue with no corresponding expense to the City. AT&T would construct and build all necessary improvements, pay for utility usage and maintain, insure and operate the facility with no burden on City or Park personnel.

We appreciate the opportunity to meet with the Commission to explore this proposal further and look forward to meeting with you at your upcoming July 15, 2009 meeting. In the interim should you or City Staff have any further questions please do not hesitate to contact me. Thank you for your time and consideration in this matter.

Respectfully yours,

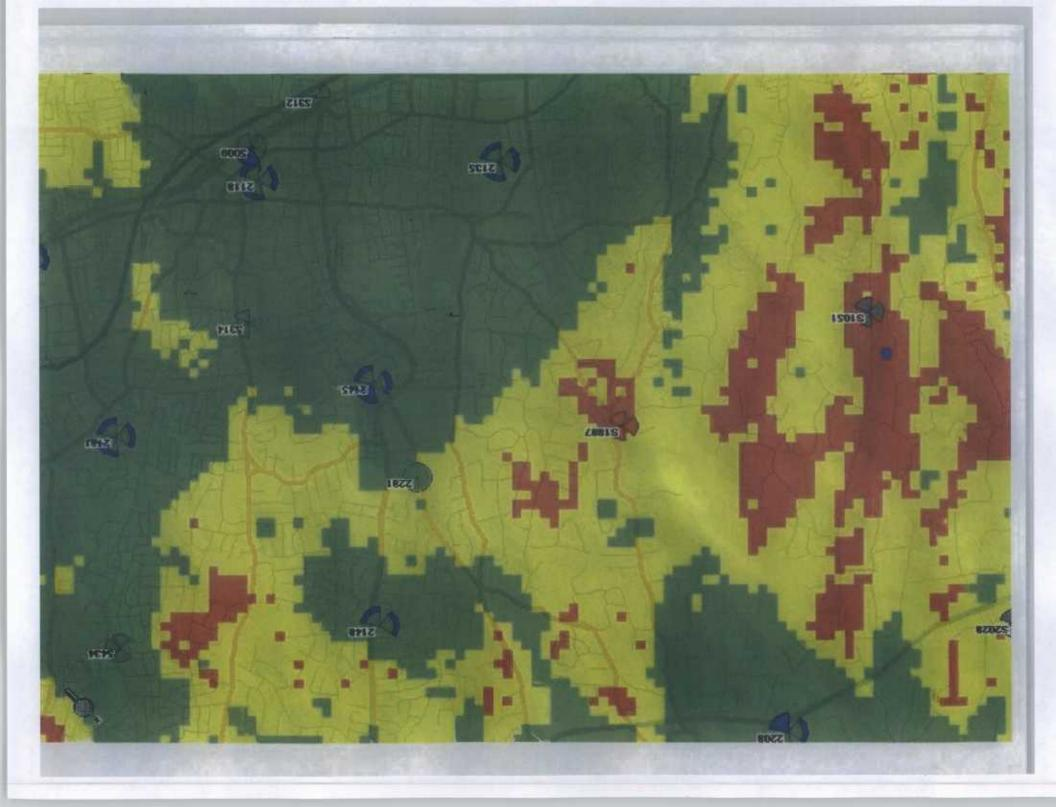
Christopher B. Fisher

Enclosures

cc: Mayor Danell Malloy, City of Stamford

Norman Cole, City of Stamford Principal Planner

Michele Briggs, AT&T Kevin Dey, SAI, Inc.











VEFORNEYS & COUNSELORS AT LAW

ROBERT L. RERCHEM MARSHA BELMAN MOSES MICHAEL P. DEVLIN STEPHEN W. STUDER\* RICHARD J. BUTURLA FLOYD J. DUGAS ROLAN JONI YOUNG SMITH JACOB P. BRYNICZKA IRA W. BLOOM JONATHAN D. BERCHEM® MICHELLE C. LAUBIN: MARIO F. COPPOLA WARREN L. HOLCOMB-MARK J. KOVACK BRYAN L. LeCLERCt BRIAN A. LEMA DOUGLAS E. LOMONTE BRIAN W. SMITH SHELBY L WILSON

OF COUNSEL LISA GRASSO EGAN JOHN W. HOGAN, JR. 75 Broad Street Milford, CT 06460 Telephone (203) 783-1200 FACSIMILE (203) 878-2235 1221 POST ROAD EAST WESTPORT, CT 06880 TELEPHONE (203) 227-9545 FACSIMILE (203) 226-1641 PLEASE REPLY TO WESTPORT OFFICE

WWW.BMDLAW.COM

MICHAEL P. BURDO;
RICHARD C. BUTURLA
JODIE L. DRISCOLL;~
RYAN P. DRISCOLL;~
CAROLYN MAZANEC DUGAS
ALISON R. EGELSON
GAIL I. KELLY;
MICHELLE DEVLIN LONG
JEFFREY P. MOGAN
CARLETHA P. TEXIDOR;
MEGAN A. SMITH
JUSTIN STANKO
JOSHUA A. WEINSHANK;

\*ALSO ADMITTED IN CA
\*ALSO ADMITTED IN MA
\*ALSO ADMITTED IN MN
\*ALSO ADMITTED IN NN
† ALSO ADMITTED IN NN
\* ALSO ADMITTED IN PA
\* ADMITTED IN NS
\* ADMITTED IN NS
\* ADMITTED IN NS
\* ADMITTED IN NS
\* ADMITTED IN NSW YORK ONLY

Writer's Direct Dial Telephone Number: (203) 571-1707 Writer's Email: mcoppola@bmdlaw.com

Respond To: Westport

September 12, 2013

Richard P. Colbert, Esq. Day Pitney LLP One Canterbury Green Stamford, CT 06901-2047

Re:

Kosinski v. Aquarion Water Company of Connecticut et al

Docket Number FST-CV-12-6013192-S

Dear Rich:

Enclosed please find an original executed copy of the General Release to Aquarion Water Company of Connecticut, AT&T, as well as a copy of the withdrawal of the underlying lawsuit (Kosinski et al. v. Aquarion Water Company of Connecticut et al.)

Thank you for your time and assistance with resolving this matter. Please let me know if I can provide you with any further information.

Sincerely yours,

Mario F. Coppola

Murio F. Coppela-

MFC/kaa

Enclosure

cc:

John Wetmore, Esq. (includes original executed Release)

Christopher B. Fisher, Esq. (includes original executed Release)

### GENERAL RELEASE

TO ALL PEOPLE TO WHOM THESE PRESENTS SHALL COME, GREETINGS:

KNOW YE, THAT RICHARD KOSINSKI, SUSAN KOSINSKI, LEE HIGGINS, KAORI HIGGINS, PETER JANIS, ELIZABETH JANIS and the TOWN OF GREENWICH, CONNECTICUT (collectively the "Releasors") are currently plaintiffs in a civil action, captioned Kosinski et, al. v. Aquarion Water Company of Connecticut, et. al., Docket Number FST-CV-12-6013192-S (Conn. Super. Ct. Stamford) (the "Action"), that was filed against AOUARION WATER COMPANY OF CONNECTICUT and NEW CINGULAR WIRELESS PCS, LLC, A/K/A AT&T (collectively the "Releasees"), which civil action challenges the rights of the Releasees to construct, erect and install a cellular facility on top of an existing water tank and facilities shed at ground level at property commonly known as 455 Valley Road, Greenwich, Connecticut (hereinafter the "Subject Property"). In consideration of the promises made by the Releasees that they will no longer use the Subject Property for purposes of constructing, erecting or installing any cellular facility on top of an existing water tank and facilities shed at ground level, as further set forth in the Settlement Agreement by and between the Releasees, dated July 18, 2013, which is attached hereto and incorporated herein as Exhibit 1. and for ten (\$10.00) dollars, and other valuable consideration the receipt and sufficiency of which are hereby mutually acknowledged, the Releasors hereby release and forever discharge. and by these presents do for their heirs, executors, administrators, successors and assigns, remise, release and discharge the Releasees, their agents, servants, attorneys, employees, officers, directors, insurers, affiliate and/or parent and/or subsidiary companies, and their respective heirs, administrators, successor and assigns (the "Released Parties"), of and from any and all manner of action and actions, cause and causes of action and/or claims, known or unknown, in law or in equity which the Releasors ever had, now have or which their heirs, executors, administrators successors and assigns may in the future have against the Released Parties arising out of and/or relating in any manner to the construction, erection and installation of a cellular facility and facilities shed at the Subject Property and/or the Action. Simultaneously with the execution of this General Release, the Releasors shall also file a withdrawal of the Action.

This release may not be changed orally.

Remainder of page intentionally left blank

		RICHA	RD KOSINSKI	/
		- <b>,</b> ·	Mucina.	hosisa
			Richard Kosinski	
STATE OF CONNECTICUT	) ss: Gree	nwich,	August <b>70</b> , 2013	
COUNTY OF FAIRFIELD	)			
On this, the day of Au Richard Kosinski, and executed the signing his name and acknowledge	ne foregoing ins	commi	or the purposes therein act and deed  Will Signature of the Superior	Court
		By:	Susan Kosinski	
			Onsan Kosmeki	
STATE OF CONNECTICUT	) ) ss: Gree	nwich,	August <u><b>3</b>0</u> , 2013	
COUNTY OF FAIRFIELD	)			
On this, the <b>10</b> day of Au Susan Kosinski, and executed the signing her name and acknowledg	foregoing inst	trument fo	or the purposes therein	nally appeared contained, by

Commissioner of the Superior Court
Notary Public

	LEE HIGGINS
	By: Lee Higgins
STATE OF CONNECTICUT	) ss: Greenwich, August <u>3</u> , 2013
COUNTY OF FAIRFIELD	)
On this, the Aday of Augu Higgins, and executed the foregoin his name and acknowledged the sar	st, 2013, before me, the undersigned, personally appeared Lee ag instrument for the purposes therein contained, by signing me to be his free act and deed.  Commissioner of the Superior Court Netary Public
	By: Auri Higgins
STATE OF CONNECTICUT	) ss: Greenwich, August 30, 2013
COUNTY OF FAIRFIELD	) ss: Greenwich, August <u>30</u> , 2013

On this, the  $\mathcal{Y}^{\mathcal{H}}$  day of August, 2013, before me, the undersigned, personally appeared Kaori Higgins, and executed the foregoing instrument for the purposes therein contained, by signing her name and acknowledged the same to be her free act and deed.

Commissioner of the Superior Court

Votary Public-

STATE OF CONNECTICUT

) ss: Greenwich, August 31, 2013

COUNTY OF FAIRFIELD

On this, the 1 day of August, 2013, before me, the undersigned, personally appeared Peter Janis, and executed the foregoing instrument for the purposes therein contained, by signing his name and acknowledged the same to be his free act and deed.

Commissioner of the Superior Court Notary Public

ELIZABETH JANIS

By: ELIZABETH JANIS

STATE OF CONNECTICUT

) ss: Greenwich, August 31, 2013

On this, the <u>W</u> day of August, 2013, before me, the undersigned, personally appeared Elizabeth Janis, and executed the foregoing instrument for the purposes therein contained, by signing her name and acknowledged the same to be her free act and deed.

Commissioner of the Superior Court

Notary Public

TOWN OF GREENWICH, CT

**COUNTY OF FAIRFIELD** 

Tesei, First Selectman

STATE OF CONNECTICUT

) ss: Greenwich,

COUNTY OF FAIRFIELD

September

On this, the Z day of August, 2013, before me, the undersigned, personally appeared Peter J. Tesei, who acknowledged himself to be the First Selectman of the Town of Greenwich, Connecticut, being authorized so to do, and executed the foregoing instrument for the purposes therein contained, by signing the name of Town of Greenwich, Connecticut by himself as First Selectman, and acknowledged the same to be his free act and deed and the free act and deed of the Town of Greenwich, Connecticut.

Notary Public

MY COMMISSION EXPIRES NOV. 30, 2014

# EXHIBIT 1

### SETTLEMENT AGREEMENT

THIS SETTLEMENT AGREEMENT ("Agreement"), effective as of the latter signature date below ("Effective Date"), between Aquarion Water Company of Connecticut, a Connecticut corporation having an office at 835 Main Street, Bridgeport, Connecticut 06604 ("Licensor") and New Cingular Wireless PCS, LLC, a Delaware limited liability company, with an office and principal place of business at 6100 Atlantic Boulevard, Norcross GA 30071 ("Licensee").

#### WITNESSETH:

WHEREAS, Licensor and Licensee entered into a certain License Agreement with respect to a portion of the Mianus Tank in Greenwich Connecticut made as of June 21, 2011 (the "License"); and

WHEREAS, Licensor has sought to terminate the License and Licensee has objected to any such termination as without cause;

WHEREAS, it being made clear by Licensor to Licensee that the premises at 455 Valley Road, Greenwich, Connecticut will no longer be made available to Licensee for purposes of any cellular facility, the parties have mutually agreed to enter into this Settlement Agreement;

NOW, THEREFORE, in consideration of the promises contained herein, and for Ten (\$10.00) Dollars and other valuable consideration the receipt and sufficiency of which are hereby mutually acknowledged, Licensor and Licensee agree as follows:

- 1. The recitals above are incorporated by this reference as if fully set forth in this Agreement. All words, terms or phrases used in this Agreement and defined in the License shall have the meanings ascribed to them in the License unless otherwise expressly specified to the contrary.
- 2. Licensee hereby grants and surrenders and by these presents does hereby unconditionally, irrevocably, and completely give, grant and surrender the Licensed Premises unto Licensor, its heirs, executors, administrators, successors and assigns, and all the estate, right and interest of Licensee therein, in connection with the License or otherwise, and Licensor hereby accepts the surrender of the Licensed Premises by Licensee.
- 3. The License is hereby terminated as of the Effective Date, as if said date were the expiration date of the Initial Term originally set forth in the License.
- 4. As of the Effective Date, Licensor and Licensee each hereby release and forever discharge the other and their respective heirs, executors, administrators, legal representatives, successors and assigns of and from all actions or causes of action, claims, suits, debts, dues, sums of money, acts, reckonings, bonds, bills, covenants, controversies, promises, variances, permits, trespasses, accounts, contracts, agreements, damages, judgments, extents, executions, claims, liabilities and demands whatsoever of every name and nature, in law or in equity which Licensor or Licensee can, will or may have or which their respective heirs, executors,

administrators, legal representatives, successors and assigns hereafter can, shall or may have for, upon or by reason of any matter, happening cause or thing whatsoever, directly or indirectly, whether known or unknown, arising out of or connected in any way with the License or arising out of or in any way connected with the use and occupancy of the Licensed Premises, except with respect to any obligations set forth herein.

- 5. Licensor and Licensee are currently parties to a litigation captioned Kosinski et al. v. Aquarion Water Company Of Connecticut, et al., Docket No. CV 12 6013192S (Conn. Super. Ct. Stamford) which litigation challenges the right of Licensee to install a wireless facility at the Licensed Premises and which litigation will be rendered moot by virtue of this Agreement and the termination of the License. Licensor undertakes to take all necessary measures to procure the dismissal of this litigation at its sole cost and expense, with the understanding that should Plaintiffs' refuse to immediately consent to withdrawal of the litigation as moot and the Court fail to enter such an order disposing of the litigation with no further terms or conditions, this Agreement, by Licensor and Licensee shall be void and of no force and effect whatsoever.
- 6. Each party represents and warrants to the other that it has the full right, power, and authority to enter into this Agreement and perform its obligations under this Agreement.
- 7. This Agreement shall be binding upon and shall inure to the benefit of the parties and their respective heirs, executors, administrators, successors and assigns.
- 8. This Agreement shall be governed by and construed in accordance with the laws of the State of Connecticut, without regard to conflict of laws principles.
- 9. All notices that may be required or otherwise provided for or contemplated under this Agreement shall be given pursuant to the Notices provision of the License.
- 10. If any provision of this Agreement or the application of any provision to any party or circumstance is determined by any court of competent jurisdiction to be invalid and unenforceable to any extent, the remainder of this Agreement or the application of such provision to such person or circumstance other than those to which it is so determined to be invalid and unenforceable shall not be affected thereby, and each other provision shall be validated and shall be enforced to the fullest extent permitted by law.

11. This Agreement may be signed in counterparts, each of which shall be an original, but all of which shall constitute but one and the same agreement. Signatures on this Agreement delivered by facsimile or other electronic means shall be deemed to be original signatures for all purposes.

IN WITNESS WHEREOF, the parties have executed this Agreement as of the Effective Date first above written.

Dated: July 18,2013

Aquarion Water Company of Connecticut

1

By: Name: Norvald T. Morrisoe

Title: Executive Vice President Chief Financial Oblice

New Cingular Wireless PCS, LLC

By: AT&T Mobility Corporation

Its: Manager

By: Name: Mo Katibeh

Title: VP, Construction & Engineering

### WITHDRAWAL

JD-CV-41 Rev. 6-12

# STATE OF CONNECTICUT SUPERIOR COURT www.jud.ct.gov

Return date
Apr-10-2012
Docket number
FST-CV-12-6013192-S

Fill Out All Sections Below

•	rst-named Plaintiff vs. First-named D RICHARD Et AI v. AQUARIO	•	Y OF C	ONNECTICUT Et Al		
1	— Housing	Geographical		of court (Number, street, town and	zip code)	
District	Session	Area number	123 H	OYT STREET STAMFORD	, CT 06905	
Section I	(check only one box) Th	is Withdrawal is be	ing file	ed because the dispute	has been resolve	ed by:
I. Court-A	nnexed ADR	II. Co	ourt Int	ervention		
411088	Early Intervention	4	11098	Pretrial Conference		
411090	Attorney Trial Referee		11099	Trial Management Conf	· ·	
411091	Fact-Finding	4	11100	Commencement of Tria		t witness sworn;
411093	Arbitration  Mediation	III. P	rivate /	ADR	jury trial - trial	jurors sworn)
411094 411095	Special Masters	4	11102	Provider Name:		
411096	Summary Jury Trial	IV. C	Other			
		4	11103	Discussion of Parties or		
		4	15602	Unilateral Action of Par	ty or Parties	
Section II						,
Dispositive	(Do not check the following tw remain pending in this case. S			aints, cross complaints, counter faction.)	claims, or third party c	omplaints
(WDACT)	The Plaintiff's action is V	·			any party.	
,	A judgment has been re					Trail Billis Instituted white a loop
(WOARD)	A Judgment has been re	indered against the roll	ownig t	Deletidant(s).		
	and the Plaintiff's action	is WITHDRAWN AS 1	ΓΟ ALL	REMAINING DEFENDANT	S without costs.	
Partial The following	g pleading(s), motion(s) or	other naper(s) in the	raca r	named above is or are with	ndrawn <sup>,</sup>	
(WDCOMP)	Complaint		(WOAAI			
(WDCQUNT)	Counts of the complaint		,			
(	· · · · · · · · · · · · · · · · · · ·		(WOAA	D) Complaint against de	efendant(s):	
(WDINTCO)	Intervening Complaint					only without costs
(WDTHPC)	Third Party Complaint		(WOM)	Motion:		
(WAPPCOM)	Apportionment Complai	nt	(110111)			
(WDCC)	Cross Complaint (cross	claim)				
(WOC)	Counterclaim					
Signature Re		_			A MEATRADE	Attorney or Self-
Party P-01 F	RICHARD KOSINSKI	; Ву		CHEM MOSES & DEVLIN F		represented Party
Party P-02 S	SUSAN C KOSINSKI	; By		CHEM MOSES & DEVLIN F		Attorney or Self- — represented Party
Party P-03 I	LEE W HIGGINS	; Ву	BERG	CHEM MOSES & DEVLIN F	P. C WESTPORT	Attorney or Self- — represented Party
Party *See a	additional page	; Ву				Attorney or Self- — represented Party
Name &	MARIO F COPPOLA		-			
Address of Signer:						
Section I	II Certification					
	a copy of this document was	mailed or delivered ele	ectronic	ally or non-electronically on	(date) Sep-12-2	013
to all attorne	ys and self-represented parti	es of record and that w	vritten c	onsent for electronic deliver		For Court Use Only
	n all attorneys and self-repre			ronic delivery.		· Or Count Ose Omy
	ess of each party and attorney that co Y LLP - ONE CANTERBUR			6901	·	
	attach additional sheet or sheets					
Signed (Signatu	re of filer)	Print or type name of perso	n signing		Date signed	
▶ 423303	Alumbar street town state and sin	MARIO F COPPOLA	· · · · · · · · · · · · · · · · · · ·		Sep-12-2013 Telephone number	
	(Number, street, town, state and zip				203-227-9545	

## Continuation of JDCV41 Withdrawal for FST-CV-12-6013192-S Submitted By BERCHEM MOSES & DEVLIN P. C. - WESTPORT (065850)

Additional Signature List (Continued from JDCV41)

Party# P-04 KAORI O HIGGINS
Party# P-05 PETER B JANIS
Party# P-06 ELIZABETH D JANIS

\*\*\*\*\* End of Signature List \*\*\*\*\*

# Continuation of JDCV41 Withdrawal for FST-CV-12-6013192-S Submitted By BERCHEM MOSES & DEVLIN P. C. - WESTPORT (065850) Certification of Service (Continued from JDCV41)

### Name and Address at which service was made:

GREENWICH TOWN ATTORNEY - TOWN HALL/PO BOX 2540/GREENWICH, CT 06836

CHRISTOPHER FISHER - 445 HAMILTON AVENUE/14TH FLOOR/WHITE PLAINS, NY 10601

JOSHUA KIMERLING - CUDDY & FEDER LLP/445 HAMILTON AVE, FL 14/WHITE PLAINS, NY 10601

RYAN TOUGIAS - 445 HAMILTON AVE/14TH FLOOR/WHITE PLAINS, NY 10601

\*\*\*\*\* End of Certification of Service \*\*\*\*\*

### **Existing Tower/Cell Site Locations**

There are 68 listed existing communications facilities within 4 miles of the proposed tower at 560 West Hill Rd., Stamford, Connecticut, generally concentrated in more urban areas of Stamford and Greenwich, along the Merritt Parkway, Route 1 and I-95. Each location is shown on the "Existing Towers Maps". Each site is numbered in the order appearing on the Connecticut Siting Council Telecommunications Database. 23 of the sites listed below are currently being used by AT&T to provide service to Stamford and Greenwich. None of the existing sites, whether AT&T is located thereon or not, can provide reliable service to the Westover and Roxbury area of Stamford. AT&T has several other active site search areas in Stamford and sites in the approval process which do not impact the need for the Facility proposed in this Application.

No.	OWNER/ OPERATOR	AT&T SITE ID	CELL SITE / STRUCTURE LOCATION	TOWER HEIGHT	SOURCE	COORDINATES
1.	<u>Nextel</u>		1 Metro Center,	130'+/-	CSC	Lat 41.04555556
	Rooftop		Stamford		Database	Lon -73.5425
2.	Message Center		1 Strawberry	180' +/-	CSC	Lat 41.0605
	<u>Management</u>		Hill Avenue,		Database	Lon -73.53318889
	Building mount		Stamford			
3.	Message Center	CTU5134	1 Strawberry	130'+/-	CSC	Lat 41.06570278
	<u>Management</u>	Installed:	Hill Court,		Database	Lon -73.533875
	Rooftop	126'	Stamford			
4.	<u>N/A</u>	CTU5036	1051 Long	60'+/-	CSC	Lat 41.10497
	Flagpole on	Installed:	Ridge Road,		Database	Lon -73.567
	building	60'	Stamford			
5.	<u>N/A</u>		1241 East Main	80' +/-	CSC	Lat 41.05916667
	Rooftop		Street, Stamford		Database	Lon -73.50969444
6.	City of Stamford		1244 East Main	N/A	CSC	Lat 41.06023611

	Rooftop		Street, Stamford		Database	Lon	-73.50988889
7.	Soundview Plaza	CTU2146	1266 East Main	91' +/-	CSC	Lat	41.06
	Rooftop	Installed: 90'	Street, Stamford		Database	Lon	-73.50986111
8.	N/A		135 Harvard	84' +/-	CSC	Lat	41.04388889
	Rooftop		Avenue, Stamford		Database	Lon	-73.56166667
9.	N/A		1351	134' +/-	CSC	Lat	41.05833333
	Rooftop		Washington		Database	Lon	-73.54277778
			Blvd, Stamford				
10.	GTP Towers	CTU2610	137 Harvard	105' +/-	CSC	Lat	41.044139
	Rooftop	Installed:	Avenue,		Database	Lon	-73.562244
		90', 105'	Stamford				
11.	N/A		14 Knapp	66' +/-	CSC	Lat	41.09416667
	Rooftop		Street, Stamford		Database	Lon	-73.51888889
12.	Aquarion Water		149 Lakeside	N/A	CSC	Lat	41.13464167
	Company Self-supporting		Drive, Stamford		Database	Lon	-73.53584722
10	lattice tower		45 David Observ	001 . /	000	1 -1	44.05000
13.	N/A		15 Bank Street,	82' +/-	CSC	Lat	41.05283
14.	Rooftop		Stamford 1515 Summer	115' +/-	Database	Lon	-73.54052
14.	<u>N/A</u> Rooftop		Street, Stamford	115 +/-	Database	Lat Lon	41.06327 -73.541227
15.	Washington Hts.	CTU2647	1633	87' +/-	CSC	Lat	41.061992
	Condo Association	Installed:	Washington		Database	Lon	-73.543608
	Rooftop	87'	Boulevard,				
			Stamford				
16.	American Tower	CTU2135	168 Catoonah	315' +/-	CSC	Lat	41.05276389
	Self-supporting	Installed:	Lane, Stamford		Database	Lon	-73.56308611
	lattice tower	242', 315'					
17.	N/A	CTU5434	18 Knapp	157' +/-	CSC	Lat	41.094145
	Rooftop	Installed: 157'	Street, Stamford		Database	Lon	-73.519018
18.	Aquarion Water		192 Weed Hill	N/A	CSC	Lat	41.09836944
	Company		Avenue,		Database	Lon	-73.52856667

	Water Tank		Stamford			
19.	Marriott	CTU5009	2 Stamford	207' +/-	CSC	Lat 41.05083333
	Rooftop	Installed:	Forum,		Database	Lon -73.53511944
		207'	Stamford			
20.	N/A		20 Brookdale	55' +/-	CSC	Lat 41.13272222
	Church Steeple		Road, Stamford		Database	Lon -73.54666667
21.	N/A		201 Highridge	57' +/-	CSC	Lat 41.07905556
	Rooftop		Road, Stamford		Database	Lon 41.04180556
22.	N/A		2187 Atlantic	N/A	CSC	Lat 41.04180556
	Rooftop		Street, Stamford		Database	Lon -73.54361111
23.	Ascent Media		23 Research	N/A	CSC	Lat 41.07565
	Satellite Dishes		Drive, Stamford		Database	Lon -73.52040556
	<u>Marriott</u>		243 Tresser	208' +/-	CSC	Lat 41.05066944
	Rooftop		Boulevard,		Database	Lon -73.53495
			Stamford			
	N/A		2777 Summer	N/A	CSC	Lat 41.06977778
	Rooftop		Street, Stamford		Database	Lon -73.54908333
	N/A		30 Buxton Farm	48' +/-	CSC	Lat 41.11130556
	Rooftop		Road, Stamford		Database	Lon -73.54511111
07	NI/A	OTUE242	20 Ctation	75' . /	000	1-1 41 04701007
	N/A	CTU5312	30 Station	75' +/-	CSC	Lat 41.04701667
	Rooftop	Installed: 75'	Place, Stamford		Database	Lon -73.54215
28.	City of Stamford	73	300 Atlantic	N/A	CSC	Lat 41.05117222
	Rooftop		Street, Stamford	IN/A	Database	Lon -73.539
	Noortop		Street, Stamord		Database	LOI1 -73.333
29.	N/A		300 First	101' +/-	CSC	Lat 41.045
	Rooftop		Stamford Place,	,	Database	Lon -73.54722222
	-		Stamford			
30.	Cablevision of CT		300 Tresser	220' +/-	CSC	Lat 41.05305556
	Building Mount		Blvd., Stamford		Database	Lon -73.53361111
	-					
31.	N/A	CTU2145	3001-3003	104' +/-	CSC	Lat 41.07076111

		100'	Stamford				
32.	N/A		333 Ludlow	110' +/-	CSC	Lat	41.04162778
	Rooftop		Street, Stamford		Database	Lon	-73.53188611
33.	Westside Storage		370 West Main	90' +/-	CSC	Lat	41.04784167
	Co.		St, Stamford		Database	Lon	-73.5536611
	Building Mount						
34.	American Tower	CTU2109	1590 Newfield	160' +/-	CSC	Lat	41.11273889
	Monopole	Installed:	Ave., Stamford		Database	Lon	-73.53835
		160'					
35.	Message Center		50 Glenbrook	148' +/-	CSC	Lat	41.05681944
	<u>Management</u>		Road, Stamford		Database	Lon	-73.52952778
	Rooftop						
36.	<u>N/A</u>		500 Newfield	47' +/-	CSC	Lat	41.076814
	Rooftop		Avenue,		Database	Lon	-73.534296
			Stamford				
37.	<u>N/A</u>		521 Shippan	100' +/-	CSC	Lat	41.043625
	Rooftop		Avenue,		Database	Lon	-73.52462778
			Stamford				
38.	SBA	CTU2118	555 Main	245' +/-	CSC	Lat	41.05338889
	Building mounted	Installed:	Street, Stamford		Database	Lon	-73.53564722
	tower	120', 130'					
39.	City of Stamford		58 Top Gallant	N/A	CSC	Lat	41.03068611
	Rooftop		Road, Stamford		Database	Lon	-73.55025
40.	<u>Omnipoint</u>		60 Strawberry	160' +/-	CSC	Lat	41.06238889
	Rooftop		Hill Avenue,		Database	Lon	-73.53330556
			Stamford				
41.	Baptist Church	CTU2148	602 High Ridge	45' +/-	CSC	Lat	41.092
	Rooftop	Installed:	Road, Stamford		Database	Lon	-73.54863889
		45'					
42.	CL&P		626 Glenbrook	75' +/-	CSC	Lat	41.07488333
	Monopole		Road, Stamford		Database	Lon	-73.51874444
43.	CL&P		63 Myrtle Ave,	120' +/-	CSC	Lat	41.05404167
	Power Mount		Stamford		Database	Lon	-73.52555833
44.	Glenbrook		652 Glenbrook	70' +/-	CSC	Lat	41.07585556

45.   Glenbrook   Installed:   Installed:   Road, Stamford   110' +/-   CSC   Lat   41.07541111   Assoc.   Water Tank   110'   681 Main   142' +/-   CSC   Lat   41.05493056   Catabase   Lon   -73.519325   Lon   -73.53216944   Africant   Assoc.   Crown Atlantic   CTU2208   Road, Stamford   Road, Stamford   Road, Stamford   Road, Stamford   Avenue, Stamford   Road, Stamford   R		Industrial Assoc.		Road, Stamford		Database	Lon	-73.51937222
Industrial Assoc.   Water Tank   110'   Road, Stamford   Database   Lon -73.519325   Lon -73.519325   Lon -73.519325   Lon -73.519325   Lon -73.519325   Lon -73.519325   Lon -73.53216944   Lon -73.59444444   Lon -73.59444444   Lon -73.59444444   Lon -73.59444444   Lon -73.59444444   Lon -73.52241667   Lon -73.54846944   Lon -73.54846944   Lon -73.54846944   Lon -73.51548611   Lon -73.51548611   Lon -73.51548611   Lon -73.56626385   Lon -73.56626385   Lon -73.56626385   Lon -73.56626385   Lon -73.53669167   Lon -73.53669167   Lon -73.53369167   Lon -73.54180278   Lon -73.5418		Smoke Stack						
Water Tank	45.	Glenbrook	CTU2141	652 Glenbrook	110' +/-	CSC	Lat	41.07541111
46. N/A   Rooftop   Street, Stamford   Street, Stamford   Street, Stamford   Street, Stamford   Street, Stamford   Street, Stamford   Database   Lon -73.53216944     47.   Crown Atlantic   Monopole   Installed:   Installed:   150'   Road, Stamford   Database   Lon -73.59444444     48.   N/A   Rooftop   Road, Stamford   Rooftop   Stamford   Rooftop   Road, Stamford   Rooftop   Road, Stamford   Rooftop   Road, Stamford   N/A   CSC   Lat   41.09708333   Road, Stamford   Rooftop   Road, Stamford   Rooftop   Road, Stamford   Rooftop   Road, Stamford   Rooftop   Road, Stamford   Rooftop   Road, Stamford   Road, Sta		Industrial Assoc.	Installed:	Road, Stamford		Database	Lon	-73.519325
Rooftop		Water Tank	110'					
47.   Crown Atlantic   Monopole   Installed:   Installed:   150'     70   Seaview   N/A   CSC   Lat   41.0166667   Lon   -73.59444444   44.04105556   Road, Stamford   Stamford   Stamford   Rooftop   Road, Stamford   N/A   CSC   Lat   41.04105556   Lon   -73.52241667   Lon   -73.52241667   Lon   -73.52241667   Lon   -73.52241667   Lon   -73.52241667   Lon   -73.52241667   Lon   -73.54846944   Lon   -73.54846944   Lon   -73.54846944   Lon   -73.51548611   Lon   -73.51548611   Lon   -73.51548611   Lon   -73.51548611   Lon   -73.56189167   Lon   -73.56189167   Lon   -73.56626389   Lon   -73.56626389   Lon   -73.536626389   Lon   -73.53369167   Lon   -73.53369167   Lon   -73.53369167   Lon   -73.53369167   Lon   -73.53369167   Lon   -73.53369167   Lon   -73.54180278   Lon   -73.	46.	N/A		681 Main	142' +/-	CSC	Lat	41.05493056
Monopole		Rooftop		Street, Stamford		Database	Lon	-73.53216944
150'   150'   150'   150'   150'   170 Seaview   N/A   CSC	47.	Crown Atlantic	CTU2208	69 Guinea	160' +/-	CSC	Lat	41.10166667
48.         N/A Rooftop         70 Seaview Avenue, Stamford         N/A         CSC Database         Lat Lon Lon Lon Lon Lon Lon Lon Lon Lon Lon		Monopole	Installed:	Road, Stamford		Database	Lon	-73.5944444
Rooftop			150'					
Stamford   752 High Ridge   N/A   CSC   Lat   41.09708333   Rooftop   Road, Stamford   Database   Lon   -73.54846944	48.	N/A		70 Seaview	N/A	CSC	Lat	41.04105556
49.         City of Stamford Rooftop         752 High Ridge Road, Stamford         N/A         CSC Lat 41.09708333           50.         City of Stamford Water Tank         77 Blachley Road, Stamford         N/A         CSC Lat 41.05464444           51.         City of Stamford Rooftop         777 Long Ridge Road, Stamford         N/A         CSC Lat 41.09647222           52.         N/A In-building         Installed         800 Long Ridge Road, Stamford         N/A         CSC Lat 41.09645           53.         City of Stamford Steeple         805 Newfield Avenue, Stamford         N/A         CSC Lat 41.08755556           54.         N/A Rooftop         Blvd, Stamford         103' +/- CSC Lat 41.05214722           Database Lon -73.54180278		Rooftop		Avenue,		Database	Lon	-73.52241667
Rooftop				Stamford				
50.         City of Stamford Water Tank         77 Blachley Road, Stamford         N/A         CSC Database         Lat 41.05464444 Lon -73.51548611           51.         City of Stamford Rooftop         777 Long Ridge Road, Stamford         N/A         CSC Lat 41.09647222 Database         Lon -73.56189167           52.         N/A Installed In-building         800 Long Ridge Road, Stamford         N/A         CSC Lat 41.09645 Database         Lon -73.56626389           53.         City of Stamford Steeple         805 Newfield Avenue, Stamford         N/A         CSC Database Lon -73.53369167           54.         N/A Rooftop         909 Washington Blvd, Stamford         103' +/- CSC Database Lon -73.54180278	49.	City of Stamford		752 High Ridge	N/A	CSC	Lat	41.09708333
Water Tank   Road, Stamford   Database   Lon -73.51548611		Rooftop		Road, Stamford		Database	Lon	-73.54846944
51.         City of Stamford Rooftop         777 Long Ridge Road, Stamford         N/A         CSC Lat 41.09647222 Database Lon -73.56189167           52.         N/A In-building         Installed         800 Long Ridge Road, Stamford         N/A Database Lon -73.56626389           53.         City of Stamford Steeple         805 Newfield Avenue, Stamford         N/A Database Lon -73.53369167           54.         N/A Rooftop         909 Washington Blvd, Stamford         103' +/- CSC Database Lon -73.54180278	50.	City of Stamford		77 Blachley	N/A	CSC	Lat	41.05464444
Rooftop   Road, Stamford   Database   Lon -73.56189167		Water Tank		Road, Stamford		Database	Lon	-73.51548611
Rooftop   Road, Stamford   Database   Lon -73.56189167								
52.         N/A         Installed         800 Long Ridge         N/A         CSC         Lat         41.09645           53.         City of Stamford         805 Newfield         N/A         CSC         Lat         41.08755556           Steeple         Avenue,         Database         Lon         -73.53369167           54.         N/A         909 Washington         103' +/-         CSC         Lat         41.05214722           Blvd, Stamford         Database         Lon         -73.54180278	51.	City of Stamford		777 Long Ridge	N/A	CSC	Lat	41.09647222
In-building		Rooftop		Road, Stamford		Database	Lon	-73.56189167
In-building								
53.         City of Stamford Steeple         805 Newfield Avenue, Stamford         N/A         CSC Lat 41.08755556 Lon -73.53369167           54.         N/A Rooftop         909 Washington Blvd, Stamford         103' +/- CSC Lat 41.05214722 Lon -73.54180278	52.	<u>N/A</u>	Installed	800 Long Ridge	N/A	CSC	Lat	41.09645
Steeple         Avenue, Stamford         Database         Lon -73.53369167           54.         N/A Rooftop         909 Washington Blvd, Stamford         103' +/- Database         CSC Lat 41.05214722           Database         Lon -73.54180278		In-building		Road, Stamford		Database	Lon	-73.56626389
Steeple         Avenue, Stamford         Database         Lon -73.53369167           54.         N/A Rooftop         909 Washington Blvd, Stamford         103' +/- Database         CSC Lat 41.05214722           Database         Lon -73.54180278								
54.         N/A         909 Washington         103' +/-         CSC         Lat 41.05214722           Rooftop         Blvd, Stamford         Database         Lon -73.54180278	53.	City of Stamford		805 Newfield	N/A	CSC	Lat	41.08755556
54.         N/A         909 Washington         103' +/-         CSC         Lat 41.05214722           Rooftop         Blvd, Stamford         Database         Lon -73.54180278		Steeple		Avenue,		Database	Lon	-73.53369167
Rooftop Blvd, Stamford Database Lon -73.54180278				Stamford				
	54.	N/A		909 Washington	103' +/-	CSC	Lat	41.05214722
55 <b>N/A</b> 970 Hope 64' +/- CSC Lat 41.092125		Rooftop		Blvd, Stamford		Database	Lon	-73.54180278
55 <b>N/A</b> 970 Hope 64' +/- CSC Lat 41 092125								
000   Lat 41.002120	55.	N/A		970 Hope	64' +/-	CSC	Lat	41.092125
Rooftop Street, Stamford Database Lon -73.51856111		Rooftop		Street, Stamford		Database	Lon	-73.51856111
56. Wind Building 1111 East 56' +/- CSC Lat 41.04104167	56.	Wind Building		1111 East	56' +/-	CSC	Lat	41.04104167
Rooftop Putnam Avenue, Database Lon -73.58423056		Rooftop		Putnam Avenue,		Database	Lon	-73.58423056
Greenwich				Greenwich				

57.	AT&T Wireless	CTU5007	1114 East	74' +/-	CSC	Lat 41.04021944
	Rooftop	Installed:	Putnam Avenue,		Database	Lon -73.58474722
		52'	Greenwich			
58.	Hyatt Regency		1800 East	50' +/-	CSC	Lat 41.046675
	Rooftop		Putnam Drive,		Database	Lon -73.5666417
			Greenwich			
59.	<u>N/A</u>		24 Butternut	130' +/-	CSC	Lat 41.08433333
	Water Tank		Hollow Road,		Database	Lon -73.63736111
			Greenwich			
60.	<u>N/A</u>	CTU2129	Butternut Hollow	180' +/-	CSC	Lat 41.09695833
	Self-supporting	Installed:	Rd, Greenwich		Database	Lon -73.63885556
	lattice tower	150'				
61.	<u>N/A</u>		DeKraft Road,	131' +/-	CSC	Lat 41.08433333
	Water Tank		Greenwich		Database	Lon -73.63736111
62.	CL&P	CTU5006	Off North Shore	140' +/-	CSC	Lat 41.029727
	Monopole	Installed	Dr, Greenwich		Database	Lon -73.598334
63.	CL&P	CTU5150	Sound Beach	107' +/-	CSC	Lat 41.03349167
	Power Mount	Installed:	Avenue,		Database	Lon -73.56553611
		107'	Greenwich			
64.	CL&P		Sound View	99' +/-	CSC	Lat 41.033
	Power Mount		Road,		Database	Lon -73.56729444
			Greenwich			
65.	N/A	CTU2102	5 Perryridge	N/A	CSC	Lat 41.034168
	Monopole	Installed	Road,		Database	Lon -73.630856
			Greenwich			
66.	N/A	CTU2338	1600 Summer	N/A	CSC	Lat 41.064275
	Rooftop	Installed	St., Stamford		Database	Lon -73.543775
67.	N/A	CTU2367	5 Perryridge	N/A	CSC	Lat 41.03439
	Rooftop	Installed	Rd., Greenwich		Database	Lon -73.63005
68.	N/A	CTU5011	Norton Heights	N/A	CSC	Lat 41.069097
	Lattice tower	Installed	Railroad Station,		Database	Lon -73.499
			Darien			

### Existing Tower/Cell Site Map

