## Attachment 3

### **ATTACHMENT 3**

General Facility Description
Bates Woods Park
New London, Connecticut
Owner: City of New London

The proposed telecommunications facility would be located in the western-central portion of Bates Woods Park ("Property") which is owned by the City of New London. The Property hosts some athletic fields with lights and is adjacent to New London High School. The proposed tower facility consists of a monopole and a 3,190 square foot compound area in the western-central portion of the Property adjacent to a baseball playing field off of Chester Street.

The Applicants propose to replace an existing 90' AGL light pole with a new self-supporting monopole tower 115' above grade level ("AGL") in height which can accommodate emergency/municipal communications antennas as well as federally licensed wireless carriers. AT&T would install up to twelve (12) panel antennas and some additional equipment on the tower. An associated 12' x 20' equipment shelter would be installed at the tower base on a concrete pad within a compound together with provisions for a back-up power generator and other carriers and municipal equipment. The tower compound would be enclosed by an eight (8) foot tall chain link fence. Vehicle access to the facility would extend from Chester Street along an access drive of approximately +/-1000' to the tower compound. Utility connections would be run underground from an off-site utility pole along Chester Street.

### Site Evaluation Report

### I. LOCATION

- A. COORDINATES: 41° 21' 21.96" N 72° 07' 27.12" W
- B. GROUND ELEVATION: 126' AMSL
- C. SITE ADDRESS: Bates Woods Park, New London, Connecticut, 06320
- D. ZONING WITHIN 1/4 MILE OF SITE: Abutting areas are zoned Residential (R-3, R-1A) to the west, north, and east. Further north is zoned Institutional (cemetery). To the south is Open Space (OS) and Light Industrial-Office (LIO) zoning districts. To the west and southwest it is zoned Residential (R-20) in the Town of Waterford.
- E. USGS MAP: USGS 7.5 quadrangles for New London and Niantic (revised 1992)

### II. DESCRIPTION

- A. SITE SIZE: 124.75 Acres
- B. MCM's LEASE AREA/COMPOUND AREA: 4155 SF/3190 SF
- C. TOWER TYPE/HEIGHT: A 115' AGL monopole tower with a 20' City of New London whip antenna and lighting array, expandable to a 5-carrier, 145' tower.
- D. SITE TOPOGRAPHY AND SURFACE: The Property is located along outside of the outfield fence and baseball field in a flat area with a grade break that requires modest filling to create the compound. The northern portion of the Property is developed park and a High School facility. The southern portion of the site is wooded and hosts a dog pound and trails. Topography slopes from north to south.
- E. SURROUNDING TERRAIN, VEGETATION, WETLANDS, OR WATER: The proposed compound is located in the western central portion of a 124.75 acre City owned parcel. To the north of the compound, the Property is developed with the New London High School and athletic fields. To the south the park is wooded with a road/trail bisecting the property. There are wetlands on the Property to the east (±285') and west (±319'). The western wetlands have been modified and function as a detention basin for storm water control. The wetlands to the east of the compound are left in their natural state and meander off the Property onto abutting property to the east.

F. LAND USE WITHIN 1/4 MILE OF SITE: Residential land to the north, east, and west with some wooded areas and pasture/fields to the south. The New London High School occupies the northern portion of the Property.

### III. FACILITIES

- A. POWER COMPANY: Connecticut Light and Power
- B. POWER PROXIMITY TO SITE: Approximately 515'
- C. TELEPHONE COMPANY: AT&T
- D. PHONE SERVICE PROXIMITY: Approximately 515'
- E. VEHICLE ACCESS TO SITE: Existing access on Property to be defined by a new access easement over existing traveled way. Travel way is ±1,000' from the existing park access on the Chester Street ROW to the compound. An access gate is proposed at the travelway/parking lot interface as part of the pending park renovations being undertaken by the City.
- F. OBSTRUCTIONS: None
- G. CLEARING AND FILL REQUIRED: Total area of disturbance is 11,630 sf.; two trees will need to be removed; 87 CY of cut and 369 CY of fill material, (including 120 CY of crushed stone required).

### IV. LEGAL

- A. PURCHASE [ ] LEASE [ X ]
- B. OWNER: City of New London

### Facilities and Equipment Specification

### I. TOWER SPECIFICATIONS:

A. MANUFACTURER: To be determined

B. TYPE: Self-supporting monopole with field lights and ice shield

C. HEIGHT: 115' AGL

DIMENSIONS: Approximately 48" in diameter at the base, tapering to

approximately 24" at the top.

COLOR: Gray

D. TOWER LIGHTING: No marking or lighting requirements anticipated. Please see FAA notice criteria tool statement attached. Existing field/ballpark lights to be relocated onto proposed tower.

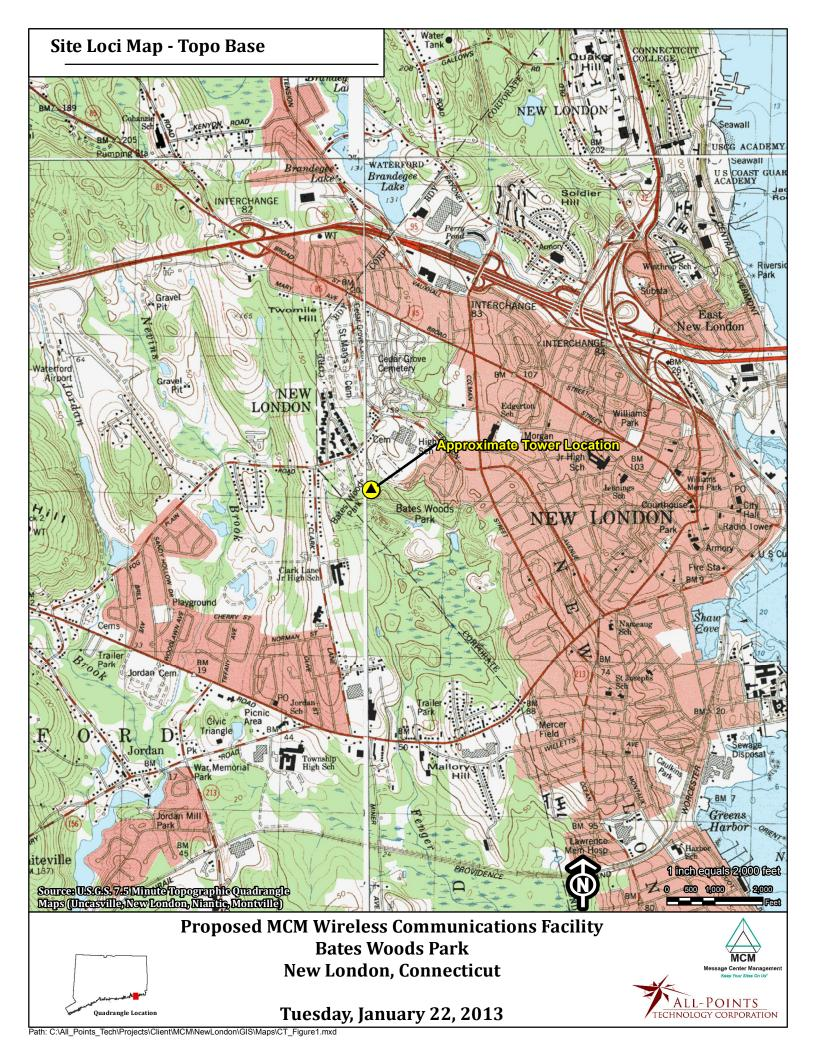
### II. TOWER LOADING:

- A. AT&T up to 12 panel antennas
  - a. Model Powerwave P90-15-XLH-RR or equivalent panel antenna
  - b. Antenna Dimensions approximately 72"H x 12"W x 6"D
  - c. Position on Tower 111' Centerline
  - d. Transmission Lines MFG/Model: Commscope Aluminum; Size 1-5/8"
- B. Other Carriers To Be Determined, tower designed for one other carrier as proposed and expandable to 5 carriers as future need may warrant
- C. Whip antennas for municipal/emergency communication use
- D. Relocated field lights with ice shield

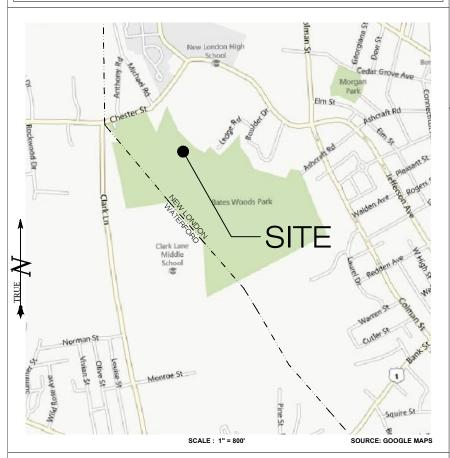
### III. ENGINEERING ANALYSIS AND CERTIFICATION:

The tower will be designed in accordance with American National Standards Institute TIA/EIA-222-G "Structural Standards for Steel Antenna Towers and Antenna Support Structures" and the 2003 International Building Code with 2005 Connecticut Amendment. The foundation design would be based on soil conditions at the site.





## **LOCATION MAP**



## T--Mobile-

35 GRIFFIN ROAD OFFICE: (860)-692-7100 BLOOMFIELD, CT 06002 FAX: (860)-692-7159

### SPRINGWICH CELLULAR LIMITED PARTNERSHIP



500 ENTERPRISE DRIVE ROCKY HILL, CT 06067



3 SADDLEBROOK DRIVE KILLINGWORTH, CT 06419 WWW.ALLPOINTSTECH.COM PHONE: (860)-663-1697 FAX: (860)-663-0935

## **CONTACT PERSONNEL**

APPLICANTS:

MESSAGE CENTER MANAGEMENT 40 WOODLAND STREET HARTFORD, CT 06105

CO-APPLICAN

AT&T MOBILITY T-MOBILE NORTHEAST, LLC 500 ENTERPRISE DRIVE 35 GRIFFIN ROAD ROCKY HILL, CT 06067 BLOOMFIELD, CT 06002

CITY OF NEW LONDON 181 STATE STREET NEW LONDON, CT 06320

LANDLORD

MCM PROJECT MANAGER:

VIRGINIA KING (860) 727-5790

MCM PROJECT ATTORNEY:

CUDDY & FEDER, LLP 445 HAMILTON AVE., 14TH FLOOR WHITE PLAINS, NY 10601 914-761-1300

POWER PROVIDER:

CL&P (860) 705-9128 TECH PAUL

TELCO PROVIDER: AT&T: (800)-727-8368

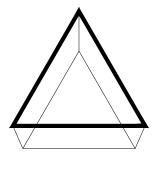
CALL BEFORE YOU DIG:

GOVERNING CODEs: 2009 CONNECTICUT BUILDING CODE (2003 IBC BASIS) NATIONAL ELECTRIC CODE

## SITE INFORMATION

## BATES WOODS PARK NEW LONDON, CT 06320

	PERMITTING DOCUMENTS			
	BATES WOODS PARK	TITLE S	SHEET	
	NEW LONDON, CT 06320	AND INDEX		
	DESIGN TYPE:	APT FILING NUMBER: CT-242-290		
	RAW LAND	APT DRAWING NUMBER: T-1		
		DRAWN BY: JW3	SCALE: AS NOTED	
		CHECKED BY: SMC	DATE: 5/17/12	
	REVISIONS:		THE STATE OF THE PARTY OF THE P	
	REV.0: 05/26/2013: FOR REVIEW: SMC	SHEET NUMBER:	THE OF CONNECT	
	REV.1: 06/13/2013: FOR CSC: SMC		EX 8 STREET	
	REV.2:		E TOMES TO	
	REV.3:	T-1	E 3 (No.19728 O A	
	REV.4:		THE STORY ENGLISH	
	REV.5:		WELL WALLEN	

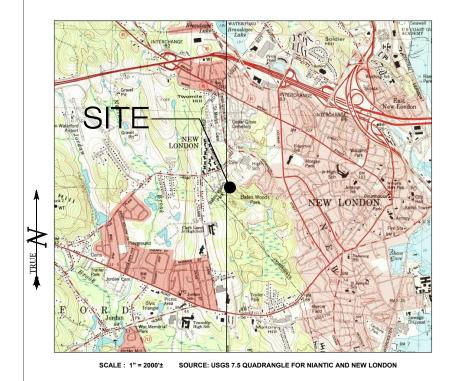


**MCM** 

# MESSAGE CENTER MANAGEMENT

40 WOODLAND STREET HARTFORD, CT 06105 OFFICE: (888) 973-7483

## **USGS TOPOGRAPHIC MAP**



-SITE ADDRESS:..... BATES WOODS PARK NEW LONDON, CT 06320

\*SITE INFORMATION:
-SITE NAME:....

-SITE ID NUMBER:

BATES WOODS PARK

-FEMA/FIRM DESIGNATION:

...... PANEL #09011C0501G - ZONE X UNSHADED ...... 124.75± Ac (VOL. 2011, PAGE 13)

## **DRAWING INDEX**

T-1 TITLE SHEET & INDEX

A-1 ABUTTERS MAP

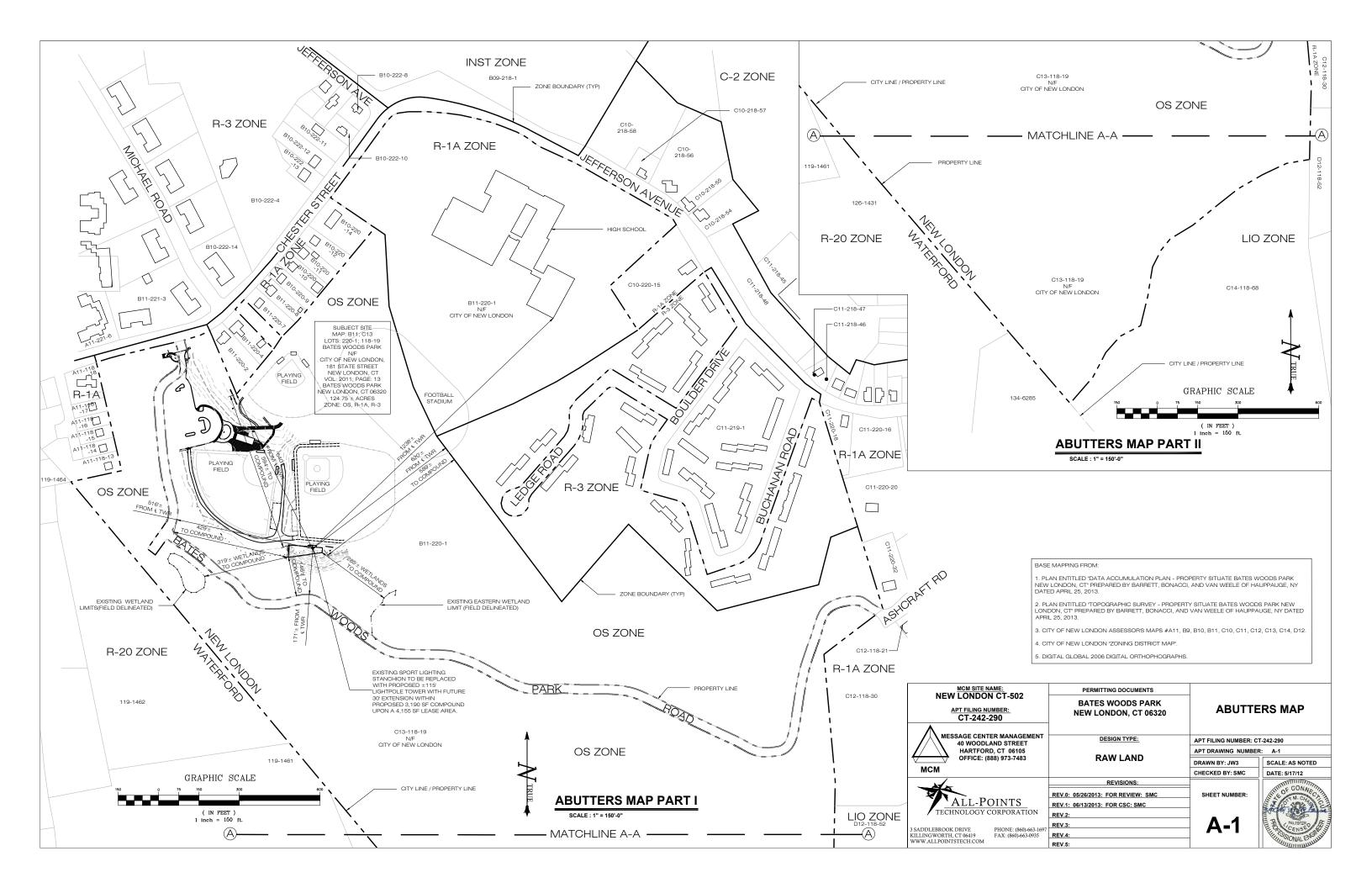
A-2 ABUTTERS LISTING

1 OF 2 DATA ACCUMULATION PLAN

2 OF 2 TOPOGRAPHIC SURVEY

SP-1 PARTIAL SITE PLAN

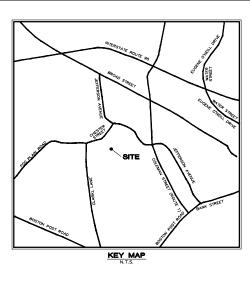
SP-2 COMPOUND SITE PLAN AND TOWER ELEVATION



WATERFORD ABUTTERS LIST				
PARNO (MBL) OWNER	LOCATION	MAILING ADDRESS		
119-1461 ARCHAMBAULT LEO MARY P 119-1462 NEW LONDON CITY OF WATER DEPARTMENT 119-1464 WATERFORD TOWN OF 126-1431 WATERFORD TOWN OF CLARK LANE SCHOOL 134-6285 WATERFORD TOWN OF, FIRST SELECTMAN	109-R CLARK LANE, WATERFORD CT 06385 131-R CLARK LANE, WATERFORD CT 06385 169-R CLARK LANE, WATERFORD CT 06385 105 CLARK LANE, WATERFORD, CT 06385 50 PINE STREET, WATERFORD, CT 06385	141 NOBLE HILL ROAD, OAKDALE, CT 06370 120 BROAD STREET, NEW LONDON, CT 06320 15 ROPE FERRY ROAD, WATERFORD, CT 06385 15 ROPE FERRY ROAD, WATERFORD, CT 06385 15 ROPE FERRY ROAD, WATERFORD, CT 06385		

NEW LONDON ABUTTERS LIST				
MAP LOT	OWNER	LOCATION	MAILING ADDRESS	
A11 118-13 A11 118-14 A11 118-15 A11 118-16 A11 118-17 A11 118-18	RIVARD STACEY BRYAN DOUGLAS + MICHELLE ROSARIO ZENAIDA CAMPBELL TALIA BONDY SALLY SEQUIST DIANE	14 DAVIS FARM WAY, NEW LONDON, CT 06320 12 DAVIS FARM WAY, NEW LONDON, CT 06320 10 DAVIS FARM WAY, NEW LONDON, CT 06320 8 DAVIS FARM WAY, NEW LONDON, CT 06320 6 DAVIS FARM WAY, NEW LONDON, CT 06320 118 CHESTER STREET, NEW LONDON, CT 06320	14 DAVIS FARM WAY, NEW LONDON, CT 06320 12 DAVIS FARM WAY, NEW LONDON, CT 06320 10 DAVIS FARM WAY, NEW LONDON, CT 06320 8 DAVIS FARM WAY, NEW LONDON, CT 06320 6 DAVIS FARM WAY, NEW LONDON, CT 06320 118 CHESTER STREET, NEW LONDON, CT 06320	
A11 221-6	FAIRE HARBOUR LANDINGS, LLC	11 ANTHONY ROAD, NEW LONDON, CT 06320	ONE MILL STREET, SUITE 200, NEWPORT, RI 02840	
B09 218-1	NEW LONDON CEMETERY ASSOC.	BROAD STREET, NEW LONDON, CT 06320	638 BROAD STREET, NEW LONDON, CT 06320	
B10 220-9 B10 220-10 B10 220-11 B10 220-12 B10 220-14	BAHAMUNDI DIANA WILLOUGHBY THERESA SWIFT ALVARADO PAULINE & ISAIAS AQUINO EVELYN MARIANI BRENDA	58 CHESTER STREET, NEW LONDON, CT 06320 52 CHESTER STREET, NEW LONDON, CT 06320 48 CHESTER STREET, NEW LONDON, CT 06320 44 CHESTER STREET, NEW LONDON, CT 06320 36 CHESTER STREET, NEW LONDON, CT 06320	58 CHESTER STREET, NEW LONDON, CT 06320 52 CHESTER STREET, NEW LONDON, CT 06320 48 CHESTER STREET, NEW LONDON, CT 06320 44 CHESTER STREET, NEW LONDON, CT 06320 36 CHESTER STREET, NEW LONDON, CT 06320	
B10 222-4 B10 222-8 B10 222-10 B10 222-11 B10 222-12 B10 222-13 B10 222-14	ST MARY NEW LONDON CEMETERY SANTANA KERRI L DAMATO LYNN L 15 CHESTER LLC SISK SHERRI ET AL PETERS DANIEL E JR EAGLE POINTE LLC	JEFFERSON AVENUE, NEW LONDON, CT 06320 7 CHESTER STREET, NEW LONDON, CT 06320 11 CHESTER STREET, NEW LONDON, CT 06320 15 CHESTER STREET, NEW LONDON, CT 06320 17 CHESTER STREET, NEW LONDON, CT 06320 19 CHESTER STREET, NEW LONDON, CT 06320 MICHAEL ROAD, NEW LONDON, CT 06320	JEFFERSON AVENUE, NEW LONDON, CT 06320 7 CHESTER STREET, NEW LONDON, CT 06320 11 CHESTER STREET, NEW LONDON, CT 06320 7 BUCK HILL ROAD, OLD SAYBROOK, CT 06475 PO BOX 129 QUAKER HILL, CT 06375 3 CAMBRIDGE COURT E, OLD SAYBROOK, CT 06475 342 NO MAIN ST, STE 200, WEST HARFORD, CT 06117	
B11 220-2 B11 220-4 B11 220-7 B11 220-8	GRAVELL JAMES R SFERRAZZA PAULETTE A + DALEY ANTONELLE N+MATTHEW KYDD TIMOTHEA LINSKENS DONALD	80 CHESTER STREET, NEW LONDON, CT 06320 76 CHESTER STREET, NEW LONDON, CT 06320 68 CHESTER STREET, NEW LONDON, CT 06320 62 CHESTER STREET, NEW LONDON, CT 06320	80 CHESTER STREET, NEW LONDON, CT 06320 76 CHESTER STREET, NEW LONDON, CT 06320 24 ALELAIDE STREET, NEW LONDON, CT 06320 62 CHESTER STREET, NEW LONDON, CT 06320	
B11 221-3	EAGLE POINTE LLC	8 MICHAEL ROAD, NEW LONDON, CT 06320	342 NO MAIN ST, STE 200, WEST HARFORD, CT 06117	
C10 218-54 C10 218-55 C10 218-56 C10 218-57 C10 218-58	MARTELL KARRI L MERCADO JEANNE SAGLAM LORRAINE + BILGEHAN NYE DAWN M NYE DAWN M	447 JEFFERSON AVENUE, NEW LONDON, CT 06320 449 JEFFERSON AVENUE, NEW LONDON, CT 06320 451 JEFFERSON AVENUE, NEW LONDON, CT 06320 463 JEFFERSON AVENUE, NEW LONDON, CT 06320 JEFFERSON AVENUE, NEW LONDON, CT 06320	447 JEFFERSON AVENUE, NEW LONDON, CT 06320 449 JEFFERSON AVENUE, NEW LONDON, CT 06320 451 JEFFERSON AVENUE, NEW LONDON, CT 06320 115 FRANKLIN TPKE, #364, MAHWAH, NJ 07430-1325 115 FRANKLIN TPKE, #364, MAHWAH, NJ 07430-1325	
C10 220-15	THE CONNECTION FUND INC	432 JEFFERSON AVENUE, NEW LONDON, CT 06320	100 ROSCOMMON DRIVE STE 203, MIDDLETOWN, CT 06457	
C11 218-45 C11 218-46 C11 218-47 C11 218-48	ROGOVIN SAMUEL EST + BERMAN STANLEY TTE ROGOVIN SAMUEL EST + BERMAN STANLEY TTE ROGOVIN SAMUEL EST + BERMAN STANLEY TTE ROGOVIN SAMUEL EST + BERMAN STANLEY TTE	354 COLMAN STREET, NEW LONDON, CT 06320 377 JEFFERSON AVENUE, NEW LONDON, CT 06320 387 JEFFERSON AVENUE, NEW LONDON, CT 06320 JEFFERSON AVENUE, NEW LONDON, CT 06320	354 COLMAN STREET, NEW LONDON, CT 06320 354 COLMAN STREET, NEW LONDON, CT 06320 354 COLMAN STREET, NEW LONDON, CT 06320 354 COLMAN STREET, NEW LONDON, CT 06320	
C11 219-1	NEW LONDON CITY OF- HSNG AUTHORITY	5-114 BOULDER DRIVE, NEW LONDON, CT 06320	C/O NEW LONDON COMMUNITIES I LP, 200 PRATT STREET MERIDEN, CT 06450	
C11 220-16 C11 220-18 C11 220-20 C11 220-32	SPEER SHERII A BANKS ROBERT L & LORRIE E SCARPA GARY J + ANN L MORALES NANCY	372 JEFFERSON AVENUE, NEW LONDON, CT 06320 366 JEFFERSON AVENUE, NEW LONDON, CT 06320 356 JEFFERSON AVENUE REAR, NEW LONDON, CT 06320 187 ASHCRAFT ROAD, NEW LONDON, CT 06320	151 TALMAN STREET, NORWICH, CT 06360 366 JEFFERSON AVENUE, NEW LONDON, CT 06320 340 COLMAN STREET, NEW LONDON, CT 06320 187 ASHCRAFT ROAD, NEW LONDON, CT 06320	
C12 118-21 C12 118-30	MORTON MARY KUNAJUKR SUTIP	190 ASHCRAFT ROAD, NEW LONDON, CT 06320 70 FULLER STREET, NEW LONDON, CT 06320	190 ASHCRAFT ROAD, NEW LONDON, CT 06320 496 OCEAN AVENUE, NEW LONDON, CT 06320	
C14 118-68	TRADING COVE PARTNERS LLC	ROSEWAY STREET, NEW LONDON, CT 06320	120 TOLLAND ST STE 2, EAST HARTFORD, CT 06108	
D12 118-52	NEW LONDON CITY OF HOUSING AUTHORITY	202 COLMAN STREET, NEW LONDON, CT 06320	78 WALDEN AVENUE, NEW LONDON, CT 06320	

MCM SITE NAME: NEW LONDON CT-502	PERMITTING DOCUMENTS			
APT FILING NUMBER: CT-242-290	BATES WOODS PARK NEW LONDON, CT 06320	ABUTTERS LISTING		
MESSAGE CENTER MANAGEMENT	DESIGN TYPE:	APT FILING NUMBER: CT-242-290		
40 WOODLAND STREET HARTFORD, CT 06105	RAW LAND	APT DRAWING NUMBER: A-2		
OFFICE: (888) 973-7483		DRAWN BY: JW3	SCALE: AS NOTED	
MCM		CHECKED BY: SMC	DATE: 5/17/12	
_ */~	REVISIONS:		THIRD CONTRACTOR	
A POWER	REV.0: 05/26/2013: FOR REVIEW: SMC	SHEET NUMBER:	STATE OF CONNECTION	
ALL-POINTS	REV.1: 06/13/2013: FOR CSC: SMC		12 50 2 2	
/ TECHNOLOGY CORPORATION	REV.2:	- A A		
DDLEBROOK DRIVE PHONE: (860)-663-1697	REV.3:	A-2	CENSE CENSE	
LINGWORTH, CT 06419 FAX: (860)-663-0935	REV.4:	<b>-</b>	ONAL ENGINE	
W.ALLI ORVIOTECTI.COM	REV.5:		- Chimmin	



THIS MAP AND SURVEY HAVE BEEN PREPARED PURSUANT TO THE REGULATIONS OF CONNECTICUT STATE AGENCIES SECTIONS 20-300b-1 THROUGH 20-300b-20 AND THE 'STANDARDS FOR SURVEYS AND MAPS IN THE STATE OF CONNECTICUT,' AS ADOPTED BY THE CONNECTICUT AS ASSOCIATION OF LAND SURVEYORS, INC. ON SEPTEMBER 26, 1996.

- THIS MAP WAS PREPARED FROM RECORD RESEARCH, OTHER MAPS, LIMITED FIELD MEASUREMENTS AND OTHER SOURCES. IT IS NOT TO BE CONSTRUED AS A PROPERTY BOUNDARY OR LIMITED BOUNDARY SURVEY AND IS SUBJECT TO SUCH FACTS AS SAID SURVEYS MAY DISCLOSE.
- 2. PROPERTY LINES DEPICTED HEREON DO NOT REPRESENT THE SURVEYORS BOUNDARY OPINION.
- 3. MAPPING INFORMATION

SURVEY TYPE: GENERAL LOCATION CATEGORY: DEPENDANT RESURVEY HORIZONTAL CLASS: "D"

- 4. REFERENCE MAP: (A)CITY OF NEW LONDON TAX MAP, "SHEET B11", LAST DATED APRIL 5, 2012.
- 5. THIS SURVEY WAS PREPARED WITHOUT BENEFIT OF A TITLE REPORT AND THEREFORE, THE EXISTENCE OF ANY COVENANTS, RESTRICTIONS, EASEMENTS AND/OR RIGHTS OF WAY OF RECORD, IF ANY, ARE NOT SHOWN OR ADDRESSED.
- 6. PARCEL OWNER OF RECORD: CITY OF NEW LONDON
  181 STATE STREET
  NEW LONDON, CT 06320

7. SUBSURFACE AND ENVIRONMENTAL CONDITIONS WERE NOT EXAMINED OR CONSIDERED AS PART OF THIS SURVEY.

5/24/2013	PR	REVISED			
5/20/2013	PR	SITE NAME			
Date	Ву	Revision			
Surveyed by:	PF	Drafted by:	PR	Checked by:	GJB



Bonacci &  $Van\ Weele,\ {\tt PC}$ 175 North Main Street

Barrett

Civil Engineers Surveyors

Planners

Branford, CT 06405 7 203.483.4322 F 203.483.4323 www.bbvpc.com

### Tax Map: **B11-220-1**

APRIL 25, 2013

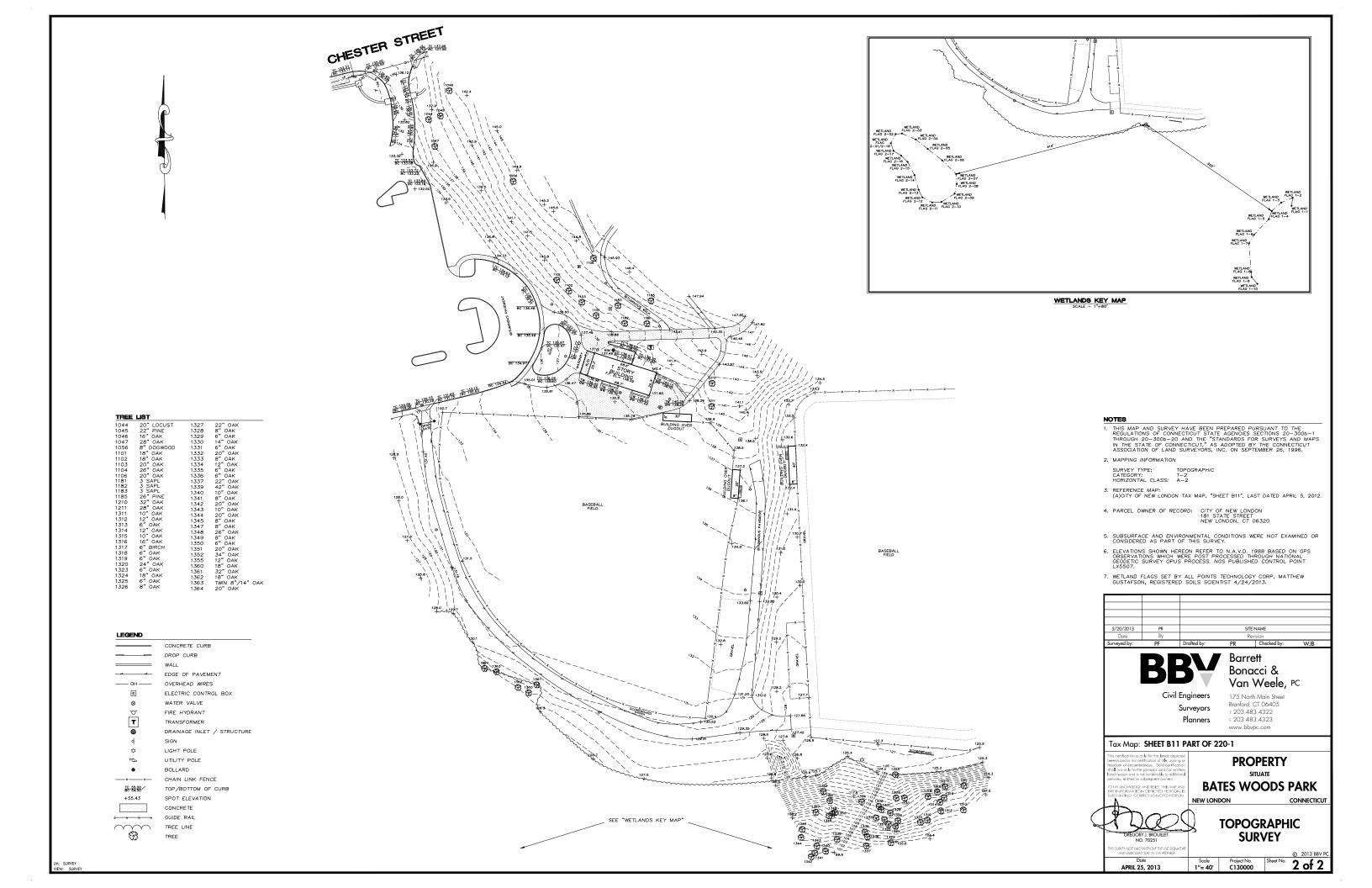
**PROPERTY** SITUATE

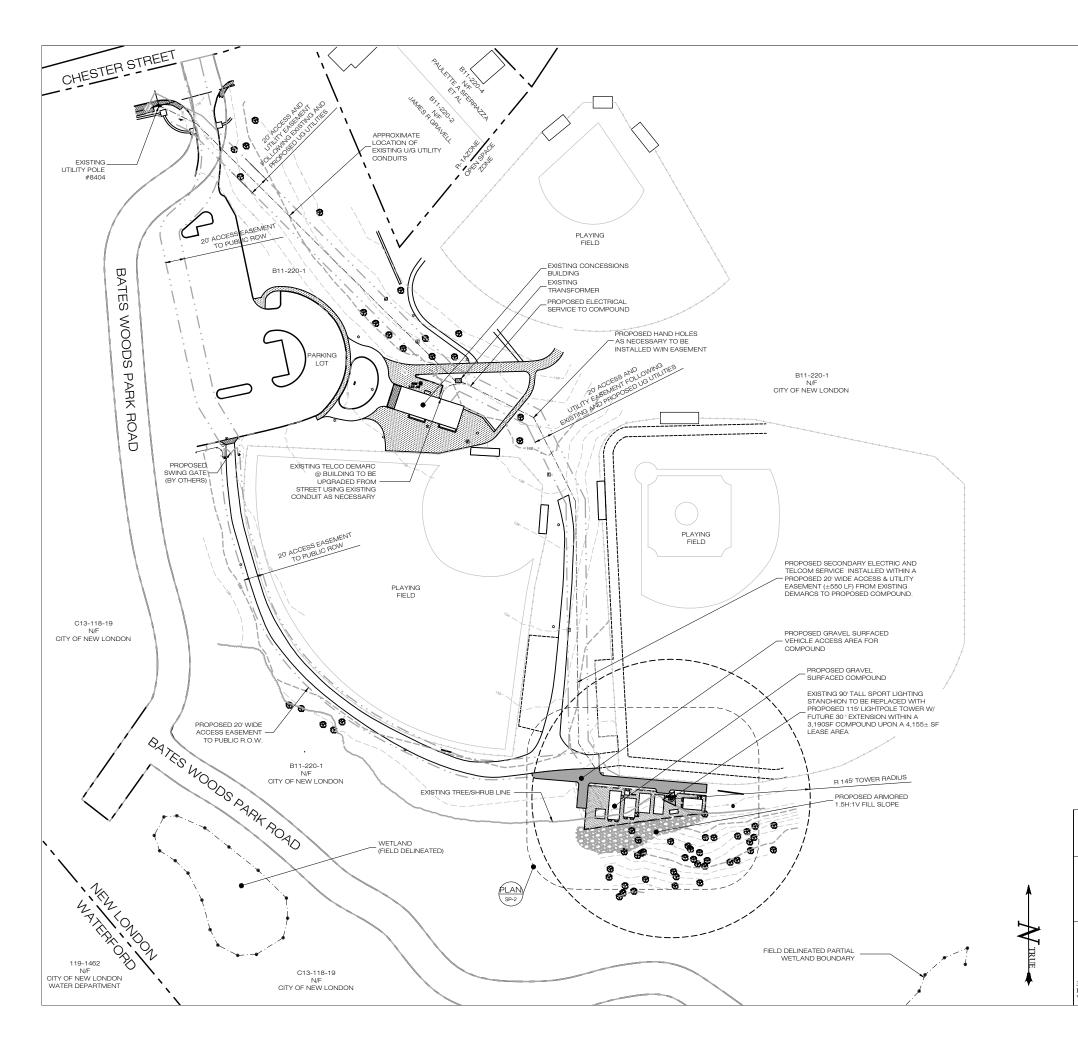
**BATES WOODS PARK** 

NEW LONDON

DATA ACCUMULATION PLAN

Scale Project No. S N.T.S. C130000 1 of 2





BASE MAPPING FROM:

1. PLAN ENTITLED 'DATA ACCUMULATION PLAN - PROPERTY SITUATE BATES WOODS PARK NEW LONDON, CT' PREPARED BY BARRETT, BONACCI, AND VAN WEELE OF HAUPPAUGE, NY DATED APRIL 25, 2013.

2. PLAN ENTITLED 'TOPOGRAPHIC SURVEY - PROPERTY SITUATE BATES WOODS PARK NEW LONDON, CT' PREPARED BY BARRETT, BONACCI, AND VAN WEELE OF HAUPPAUGE, NY DATED APRIL 25, 2013.

3. CITY OF NEW LONDON ASSESSOR'S MAPS #A11, B9, B10, B11, C10, C11, C12, C13, C14,

4. CITY OF NEW LONDON "ZONING DISTRICT MAP".

5. DIGITAL GLOBAL 2006 DIGITAL ORTHOPHOGRAPHS.

### SITE AREAS & VOLUMES OF EARTHWORK

SITEWORK SHALL ENTAIL APPROXIMATELY 95 CUBIC YARDS (CY) OF CUT/FILL FOR TRENCH EXCAVATION FROM THE TRANSFORMER TO THE COMPOUND. THE COMPOUND AND APRONS SHALL REQUIRE 87± CY CUT AND 369±CY FILL. FOR A NET IMPORT OF 282±CY FILL. APPROXIMATELY 120 CUBIC YARDS OF CRUSHED STONE SHALL BE IMPORTED TO CONSTRUCT THE COMPOUND AND APRON AREAS. THIS YOU LIMES ESTINGTURED IN THE CITY AND SELL YOU LIMES FOR THE VOLUME IS INCLUDED IN THE CUT AND FILL VOLUMES FOR THE

COMPOUND AHEA.

COMPOUND AREA GRADES:

EXISTING - <5% - 22%

PROPOSED - 2.0% COMPOUND

1V:1.5H FILL SLOPE


TOTAL AREA OF DISTURBANCE =11,630± SF =0.2670± A

STORMWATER VELOCITY:
PRIOR TO GROUND COVER < 5.0 FT/SEC
FOLLOWING GROUND COVER < 5.0 FT/SEC

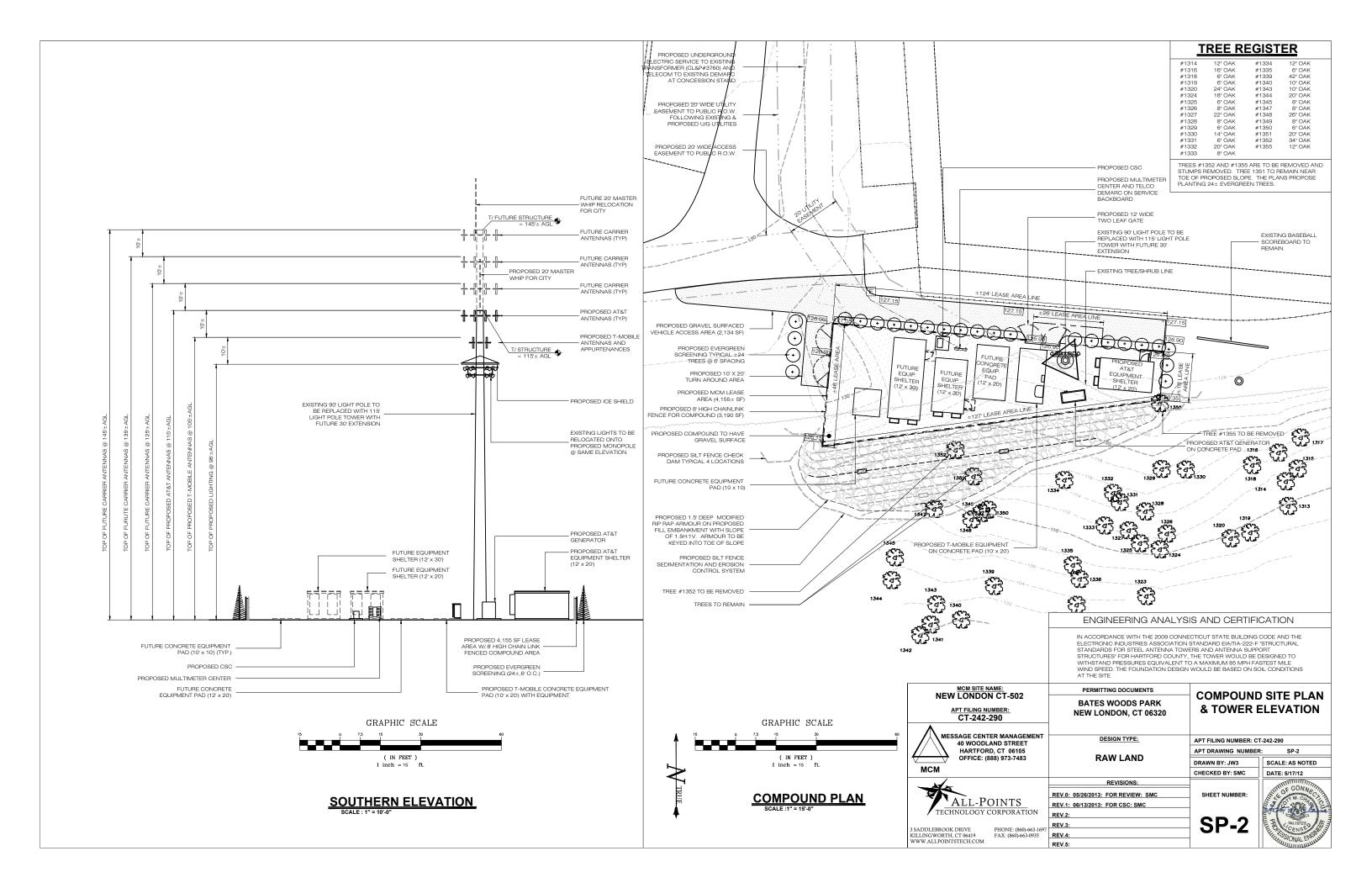
GROUND COVER TO BE ESTABLISHED AS FOLLOWS (U.O.N):
WITHIN MANICURED LAWN AREAS MATCH
EXISTING, ELSEWHERE:
- WHITE CLOVER @ 0.20#/- SF
- TALL FESCUE @ 0.45#/- SF

- RYEGRASS @ 0.10#/- SF

NOTE: 2 TREES WILL BE REMOVED IN CONSTRUCTING THE FACILITY



MCM SITE NAME: NEW LONDON CT-502	PERMITTING DOCUMENTS	PARTIAL SITE PLAN	
APT FILING NUMBER: CT-242-290	BATES WOODS PARK NEW LONDON, CT 06320		
MESSAGE CENTER MANAGEMENT 40 WOODLAND STREET HARTFORD, CT 06105	DESIGN TYPE:	APT FILING NUMBER: CT-242-290	
	RAW LAND	APT DRAWING NUMBER: SP-1	
OFFICE: (888) 973-7483		DRAWN BY: JW3	SCALE: AS NOTED
МСМ		CHECKED BY: SMC	DATE: 5/17/12
_ **/-	REVISIONS:		THE COAL TO
Z .	REV.0: 05/26/2013: FOR REVIEW: SMC	SHEET NUMBER:	STATE OF SOUNTECTIVE
ALL-POINTS	REV.1: 06/13/2013: FOR CSC: SMC		ET STEED ST
TECHNOLOGY CORPORATION	REV.2:	- a - a	ACM IN THE
3 SADDLEBROOK DRIVE PHONE: (860)-663-1697	REV.3:	∃ SP-1 ∣	E D (NO.19728 ) # 3
KILLINGWORTH, CT 06419 FAX: (860)-663-0935	REV.4:	<b>→ • • •</b>	THE COSTONIAL ENGINEER
WWW.ALLPOINTSTECH.COM	REV.5:		William III



Site: New London

Site Address: Bates Woods Park

New London, CT 06320

### Access distances:

Distance of new access driveway: 170'+/- (Gravel surface area around compound)

### **Distance to Nearest Wetlands**

285' southeast of the proposed telecommunications facility

### **Distance to Property Lines:**

640' to the northern property boundary from the tower

171' to the southern property boundary from the tower

516' to the western property boundary from the tower

620' to the eastern property boundary from the tower

594' to the northern property boundary from the compound

146' to the southern property boundary from the compound

429' to the western property boundary from the compound

589' to the eastern property boundary from the compound

### **Residence Information:**

There are 11 single family residences and three multifamily residential buildings within 1,000' feet of the compound. There are three multifamily residences on the site. The closest off site residence is 690' to the east and is located at Map C11, Lot 219-1 (Ledge Road Cul de sac).

### **Special Building Information:**

The site parcels include the City High School. The High School is located 1,238 feet from the centerline of the tower and 1,210 feet from the compound.

### **Tree Removal Count:**

Two trees need to be removed to construct the equipment areas.

Cut/Fill: 87 CY of cut material and 369 CY of fill material for a net import of 282 CY

**Clearing/Grading Necessary:** Total area of disturbance = 11,630 SF (Includes trenching area within previously developed portions of the site where no grading or clearing is required,  $\pm 2,600$  sf)

# ALL-POINTS TECHNOLOGY CORPORATION, P.C.

May 24, 2013

Cuddy & Feder, LLP Attn: Daniel Laub, Esq. 445 Hamilton Avenue 14<sup>th</sup> Floor White Plains, NY 10601

RE:

Tree Inventory

Site: Bates Woods Park Bates Woods Park New London, CT 06320

Dear Mr. Laub:

A Tree Inventory was completed at the subject site on April 24, 2013 to determine the size and quantity of existing trees that will need to be removed for the installation of the proposed facility. The proposed site has suitable access, but will require fill to construct the compound area. Installation of the proposed fill for the compound area improvements will require the removal of trees summarized as follows:


The existing wooded area of the park will remain to the south of the proposed facility and the athletic complex to the north will be buffered with evergreen plantings along the west, north, and eastern perimeter of the proposed facility.

Sincerely,

ALL-POINTS TECHNOLOGY CORPORATION, P.C.

Scott M. Chasse, P.E.

Principal





NY

Civil Engineers Surveyors Planners

175A Commerce Dr. Hauppauge, NY 11788 T631 435-1111 F631 435-1022

www.bbvpc.com

### **FAA 1-A SURVEY CERTIFICATION**

Applicant:

Message Center Management

Site Name:

New London - CT502

Site Address:

Bates woods Park, New London, CT 06320

Survey Method:

**GPS** Survey

Vertical Datum:

**NAVD 1988** 

Structure Type:

Proposed Light Pole Tower

Ground Elevation:

126'

Latitude:

N. 41° 21′ 21.96″

Longitude:

W. 72° 07′ 27.12″

Top of Proposed

Pole Elevation:

291' (165' proposed light pole tower height provided by others)

Certification:

I certify that the above antennas are located at the stated latitude and longitude and elevation. The location coordinates are accurate to within +-/20 feet horizontal and +/- 3 foot vertically. The horizontal datum (coordinates) are in terms of the North American Datum of 1983 (NAD83) are expressed as degrees, minutes and seconds, to the nearest (tenth / hundredth) of a second. The vertical datum (height) is in the terms of the North American Vertical Datum of 1988 and

is determined to the nearest foot.

Company:

BARRETT, BONACCI & Van WEELE, P.C.

Surveyor:

Gregory Brouillet

Connecticut Licensed Surveyor (# 0070251)

Date:

April 25, 2013 (Revised 5/17/13)

G:\WP\_Share\MISC-AMJ\FAA 2C\APT\_BatesWoods\_A130000\_42513.doc