STATE OF CONNECTICUT CONNECTICUT SITING COUNCIL

IN RE:

APPLICATION OF NEW CINGULAR WIRELESS PCS, LLC (AT&T) FOR A CERTIFICATE OF ENVIRONMENTAL COMPATIBILITY AND PUBLIC NEED FOR THE CONSTRUCTION, MAINTENANCE AND OPERATION OF A TELECOMMUNICATIONS TOWER FACILITY IN BRIDGEWATER, CONNECTICUT

DOCKET NO. 437

July 10, 2013

SUPPLEMENTAL SUBMISSION OF INFORMATION REQUESTED BY THE SITING COUNCIL

New Cingular Wireless PCS, LLC ("AT&T") submits the following information in response to the Siting Council's requests at the June 25th hearing on Docket 437 and as per the Council's Late File Memo to Parties and Intervenors, dated June 26, 2013.

Included in this late file submission, please find the following:

- Attachment 1: Revised site plan and associated details of proposed drainage improvements and sediment and erosion control measures. Screening as amenable to the landowner is still being pursued and an update will be provided to the Siting Council on that issue as soon as available.
- Attachment 2: A color version of the Conservation Resources Map from the Town of Bridgewater's Plan of Conservation and Development. Of note, abutting properties, including the property located at 79 Second Hill Road (Tax Map parcel 29-1), are depicted in salmon/pink which correlates to the associated table as "Privately Owned Land With Restrictions". No public access is noted or known to the Applicant regarding this neighboring parcel.
- Attachment 3: Bridgewater Town Clerks Filed Map Number 904-A, referenced in Map Reference 2 of the Abutters Map (C01) included in Applicant's Exhibit 1 (Application), Tab 3. Due to the very poor image quality of Map 904-A, please also find included a Map 904-A with color line overlays and clarifications as provided by the Applicants' consultants CHA. Of note, the 95.553 acre parcel to the east of Second Hill Road is both a part of the map showing development rights to be acquired by the State of Connecticut (Map 904-A) and also represents a large portion of 79 Second Hill Road (Tax Map parcel 29-1) which is noted as privately owned but with restricted development rights according to Conservation Resources Map (as shown in Attachment 2 to this late file submission).

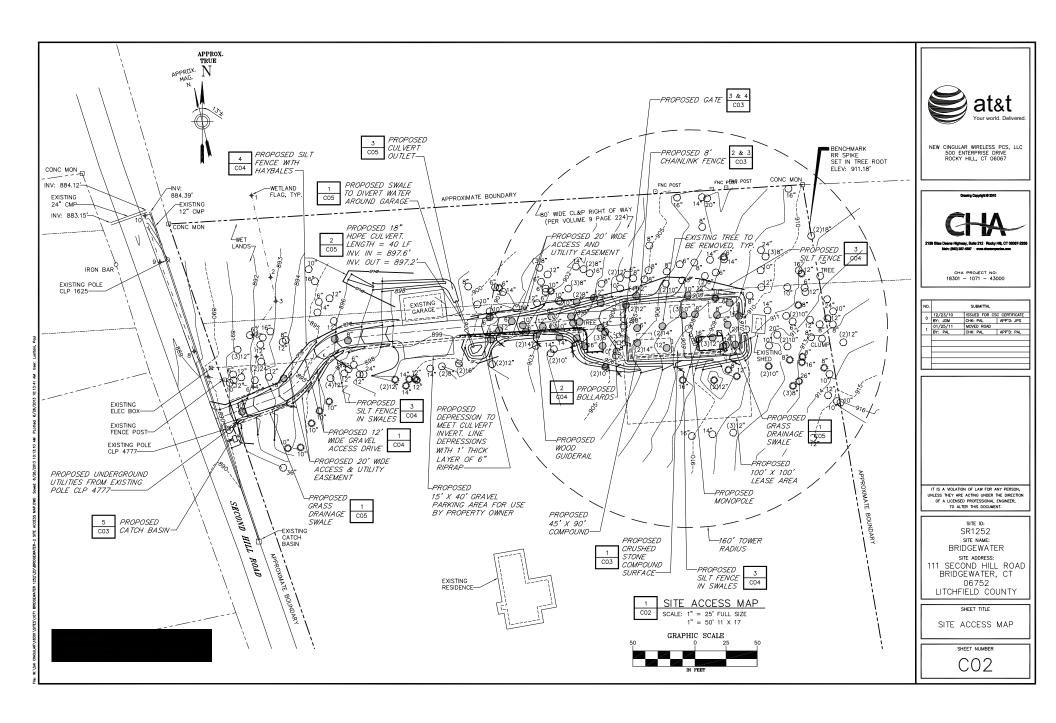
CERTIFICATE OF SERVICE

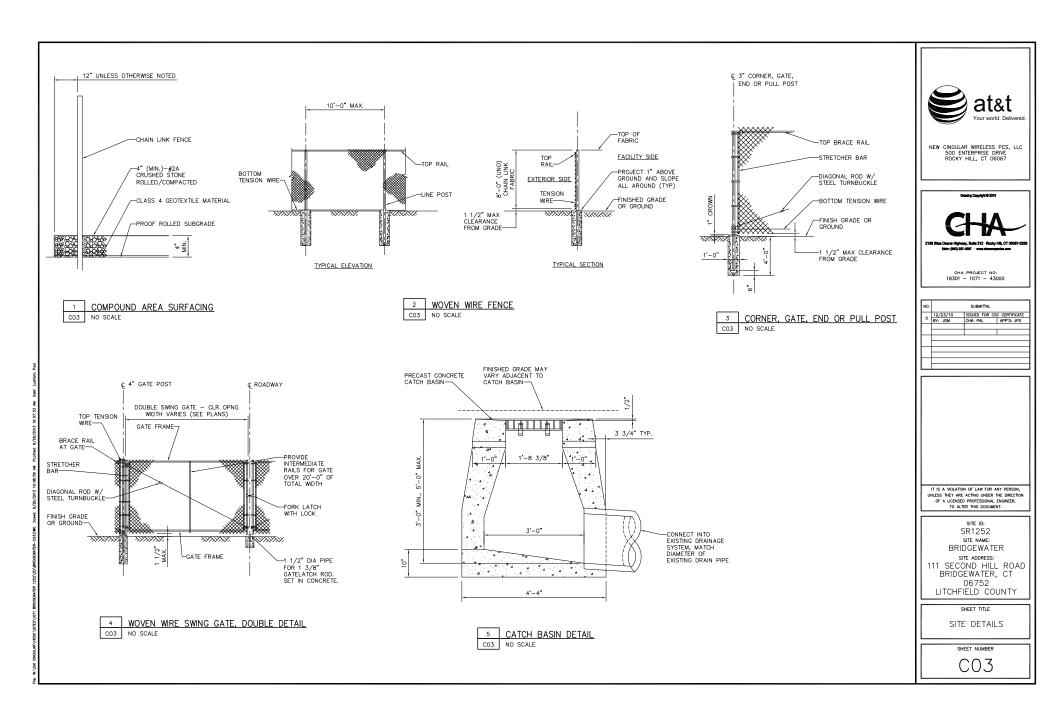
I hereby certify that on this day, an original and fifteen copies of the foregoing was sent electronically and by overnight delivery to the Connecticut Siting Council.

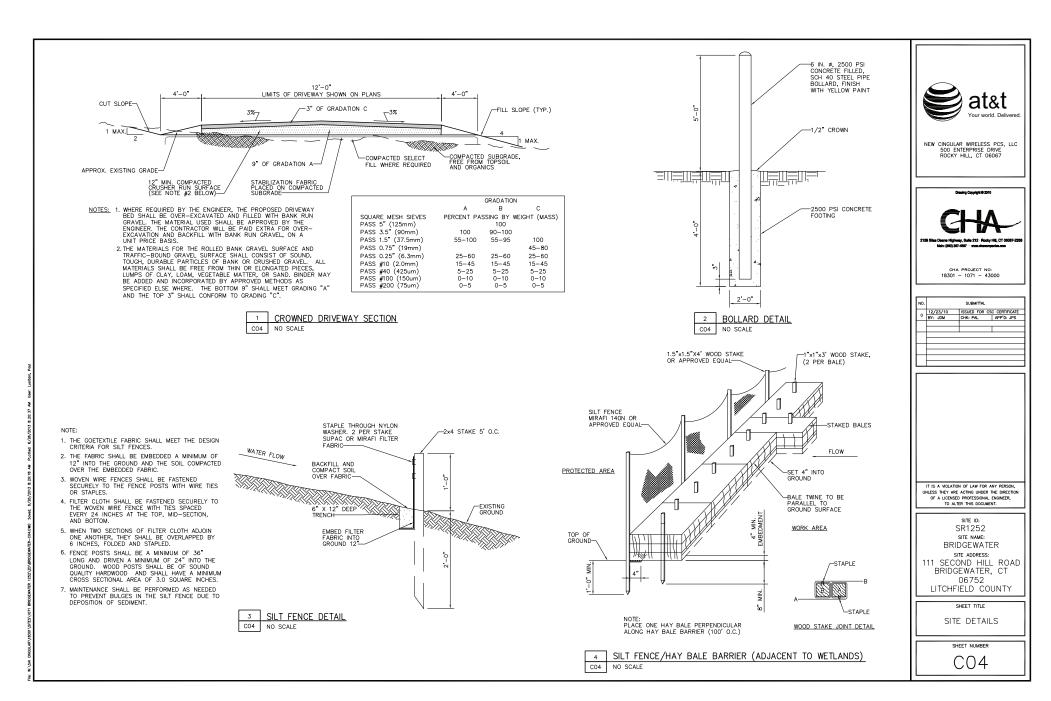
Dated: July 10, 2013

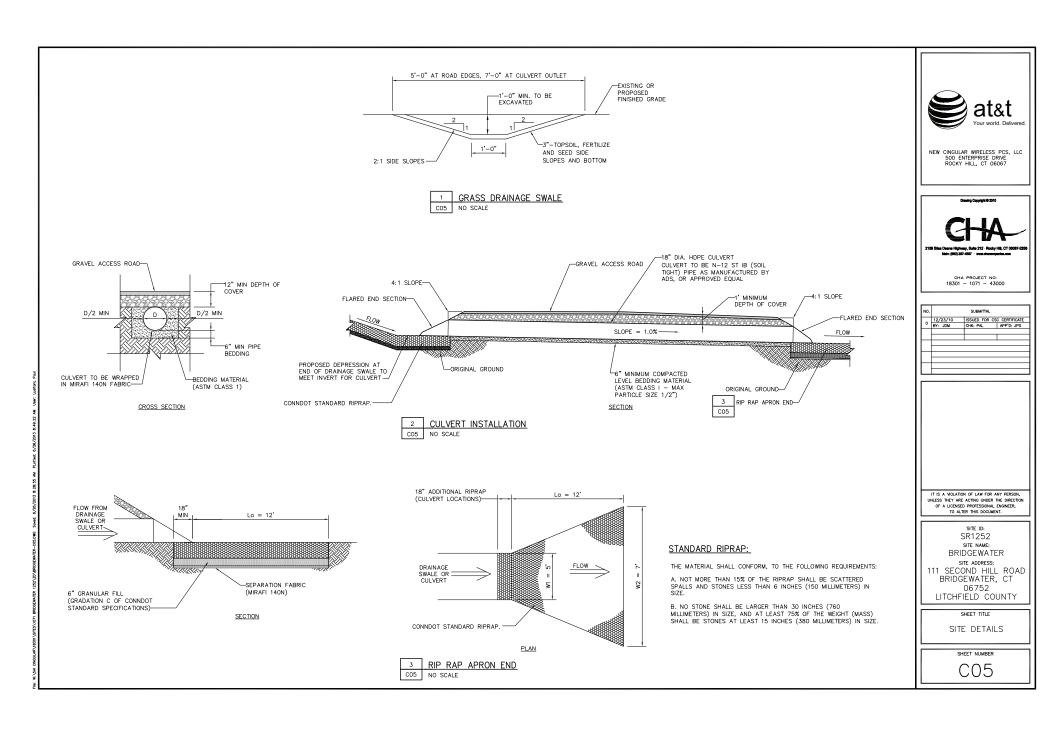
Daniel M. Laub

ATTACHMENT 1



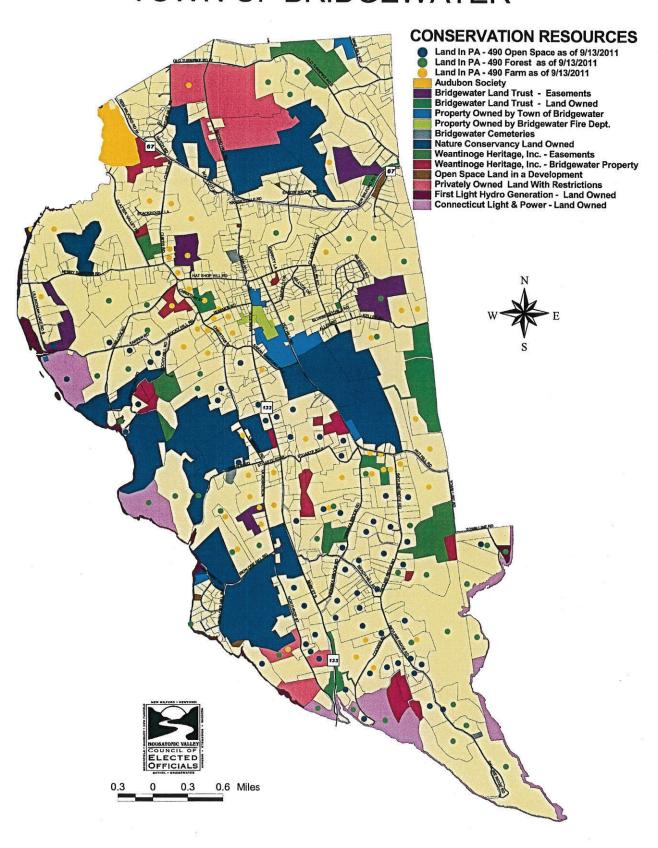




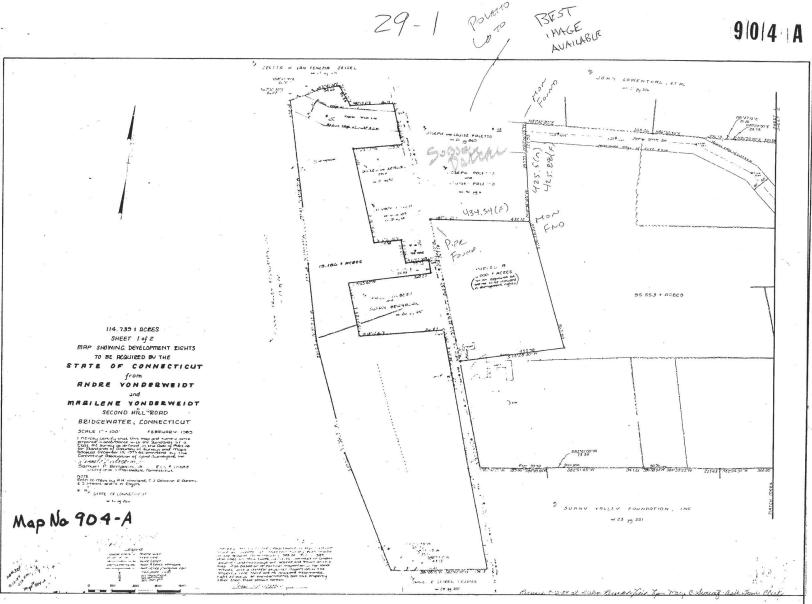


ATTACHMENT 2

TOWN OF BRIDGEWATER



ATTACHMENT 3



W V

the state of the s

BEST 91014 A AVAILABLE GEETTH H VAN FENERA ZEISEL JOHN COWENTHAL, ET AL 458741701E JOSEPH ON COUISE POLETTO OUR PARCEL - SEPH POLETO 434.54(F) NON PARCEL 29-1 19.18G # RCEES 95.553 ACRES (DEVELOPMENT RIGHT AREA) 95.553 + ACRES 6 ACRE PORTION OF PARCEL 29-1 NOT INCLUDED IN 114.735 t RCEES **DEVELOPMENT RIGHTS** SHEET 1 of Z MAP SHOWING DEVELOPMENT RIGHTS TO BE REQUIRED BY THE STATE OF CONNECTICUT PARCEL 28-41 from 19.186 ACRES ANDRE VONDERWEIDT (DEVELOPMENT and RIGHT AREA) MARILENE YONDERWEIDT SECOND HILL ROAD BRIDGEWATER, CONNECTICUT SCALE 1" . 100" Therety certify that this map and student area. Therety certify that this map and student area. Therety certify that this map and student area. This area is a student at the control of the control o 582*41'00'W NOTE Refer to mains by \$14 Howeland, \$2 Deborne & Adam 6 3 Inhert and K W Ragers JUNNY TRULEY FOUNDATION, INC. Sunc. e stores, couster m /2 pq 505

MAR MASSOCK