## ATTACHMENT 2



# Request for Natural Diversity Data Base (NDDB) State Listed Species Review

All requesters must completely fill out Parts I - VII of this form and submit Attachments A and B, or the request will be rejected as incomplete.

There are no fees associated with NDDB Reviews.

	DEP USE ONLY
Request No.	
lardcopy	Electronic files

### Part I: Preliminary Screening

Before submitting this request, you must review the Natural Diversity Data Base "State and Federal Listed Species and Significant Natural Communities Maps" found on the <a href="DEP website">DEP website</a> . Follow the instructions on the map or in this form's instruction document. These maps are updated twice a year, usually in June and December.
Does your site, including all affected areas, meet the screening criteria according to the instructions:  ☑ Yes ☐ No
Enter the date of the map reviewed for pre-screening: December 2010 Map#ND044

### Part II: Requester Information

\*If the requester is a corporation, limited liability company, limited partnership, limited liability partnership, or a statutory trust, it must be registered with the Secretary of State. If applicable, the company name shall be stated **exactly** as it is registered with the Secretary of State.

If the requester is an individual, provide the legal name (include suffix) in the following format: First Name; Middle Initial; Last Name; Suffix (Jr, Sr., II, III, etc.).

1.	Requester Company Name*: Infinigy Engineering		
	Name: Mark Kiburz		
	Address: 11 Herbert Drive		
	City/Town: Latham	State: NY	Zip Code: <b>12110</b>
	Business Phone: <b>5186900790</b>	ext.	Fax: 5186900793
	Requester can best be described as:		
	□ Business Entity   □ Federal Agency   □ Municipal	govt.   State	agency 🗌 Individual
	☐ Tribe ☐ Other (specify):		
	Acting as (Affiliation), pick one:		
	☐ Property owner ☐ Consultant ☐ Engineer	☐ Facility owner	er
	☐ Biologist ☐ Pesticide Applicator ☐ Other	representative (s	specify):
2.	List Primary Contact to receive Natural Diversity Data E different from requester.  Company: East Haven Fire Department	Base correspon	dence and inquiries, if
	Contact Person: Dogulas Jackson	Title: Chief	
	Mailing Address: 200 Main St.		
	City/Town: East Haven	State: CT	Zip Code: <b>06512</b>
	Business Phone: 203-468-3221	ext.	Fax:
	Email:		

DEP-APP-007 1 of 4 Rev. 08/10/10

## Part II: Requester Information (continued) Affiliation of primary contact, check one: Property owner Consultant ☐ Facility owner ☐ Applicant ☐ Biologist ☐ Pesticide Applicator Other representative (specify): 3. Project Type: Choose Project Type: Cellular/Communications tower installation/maint., If other describe: \_\_\_\_\_ Part III: Site Information This request can only be completed for one site. A separate request must be filed for each additional site. 1. Site Location Site Name or Project Name: Riverside VFD Town(s): East Haven Street Address or Location Description: 82 Short Beach Road Size in acres, or site dimensions: 100'x100' compound Latitude and longitude of the center of the site in decimal degrees (e.g., 41.23456 -71.68574): Latitude: 41°15'36.26"N Longitude: 72°51'21.02"W Method of coordinate determination (check one): ☐ Photo interpolation using CTECO map viewer ☐ Other (specify): Google Earth ☐ GPS 2a. Describe the current land use and land cover of the site. **Parking Lot** b. Check all that apply and enter the size in acres or % of area in the space after each checked category. Residential \_\_\_\_\_ Forest \_\_\_\_ Agricultural \_\_\_\_\_ Field/grassland \_\_\_\_\_ ☐ Wetland \_\_\_\_\_ ☐ Water \_\_\_\_ Utility Right-of-way \_\_\_\_\_ ☐ Transportation Right-of-way \_\_\_\_\_ Other (specify): \_\_\_\_\_ Part IV: Project Information 1. Is the subject activity limited to the maintenance, repair, or improvement of an existing structure within the existing footprint? If yes, explain.

### Part IV: Project Information (continued)

2.	Give a detailed description of the activity which is the subject of this request and describe the methods and equipment that will be used.
	Installation of a 125' self supporting tower with a 2,500sq ft utility compound. Access will be gained via a paved driveway. An excavator will be utilized to excavate for concrete footings.
3.	Provide a contact for questions about the project details if different from Part II primary contact.
	Name: Mark Kiburz
	Phone: 518-339-8765
	Email: mkiburz@infinigy.com

### Part V: Request Type and Associated Application Type

Check one box from either Group 1 or Group 2, indicating the appropriate category for this request.

Group 1. If you check one of these boxes, fill out Parts I – VII of this form and submit the required attachments A and B.	
☐ Preliminary screening was negative but an NDDB review is still requested	
Request regards a municipally regulated or unregulated activity (no state permit/certificate needed)	
Request regards a preliminary site assessment or project feasibility study	
Request relates to land acquisition or protection	
Request is associated with a <i>renewal</i> of an existing permit, with no modifications	
Group 2. If you check one of these boxes, fill out Parts I – VII of this form and submit required attachments A, B, and C.	
Request is associated with a new state or federal permit application	
Request is associated with modification of an existing permit	
Request is associated with a permit enforcement action	
☐ Request regards site management or planning, requiring detailed species recommendations	
☐ Request regards a state funded project, state agency activity, or CEPA request	
If you are filing this request as part of a state or federal permit application enter the application information below.	
Permitting Agency and Application Name:	
State DEP Application Number, if known:	
State DEP Enforcement Action Number, if known:	
State DEP Permit Analyst/Engineer, if known:	
Is this request related to a previously submitted NDDB request?	
Enter the previous NDDB Request Number(s), if known:	

#### Part VI: Supporting Documents

Please check each attachment submitted as verification that *all* applicable attachments have been supplied with this request form. Label each attachment as indicated in this part (e.g., Attachment A, etc.) and be sure to include the requester's name, site name and the date. **Please note that Attachments A and B are required for all requesters.** Attachment C (DEP-APP-007C) is supplied at the end of this form.

$\boxtimes$	Attachment A:	Overview Map: an 8 1/2" X 11" print/copy of the relevant portion of a USGS Topographic Quadrangle Map clearly indicating the exact location of the site.	
$\boxtimes$	Attachment B:	<b>Detailed Site Map:</b> fine scaled map showing site boundary details on aerial imagery with relevant landmarks labeled. (Site boundaries in GIS [ESRI ArcView shapefile, in NAD83, State Plane, feet] format can be substituted for detailed maps, see instruction document)	
	Attachment C:	Supplemental Information, Group 2 requirement (attached, DEP-APP-007C)  Section i: Supplemental Site Information and supporting documents  Section ii: Supplemental Project Information and supporting documents	

#### Part VII: Requester Certification

The requester *and* the individual(s) responsible for actually preparing the request must sign this part. A request will be considered incomplete unless all required signatures are provided.

"I have personally examined and am familiar with the informatic attachments thereto, and I certify that based on reasonable invindividuals responsible for obtaining the information, the submit to the best of my knowledge and belief."	estigation, including my inquiry of the
Signature of Requester	Date
Mark Kiburz	6-30-11
Name of Requester (print or type)	Title (if applicable)
Signature of Preparer (if different than above)	Date
Name of Preparer (print or type)	Title (if applicable)

Note: Please submit the completed Request Form and all Supporting Documents to:

CENTRAL PERMIT PROCESSING UNIT DEPARTMENT OF ENVIRONMENTAL PROTECTION 79 ELM STREET HARTFORD, CT 06106-5127

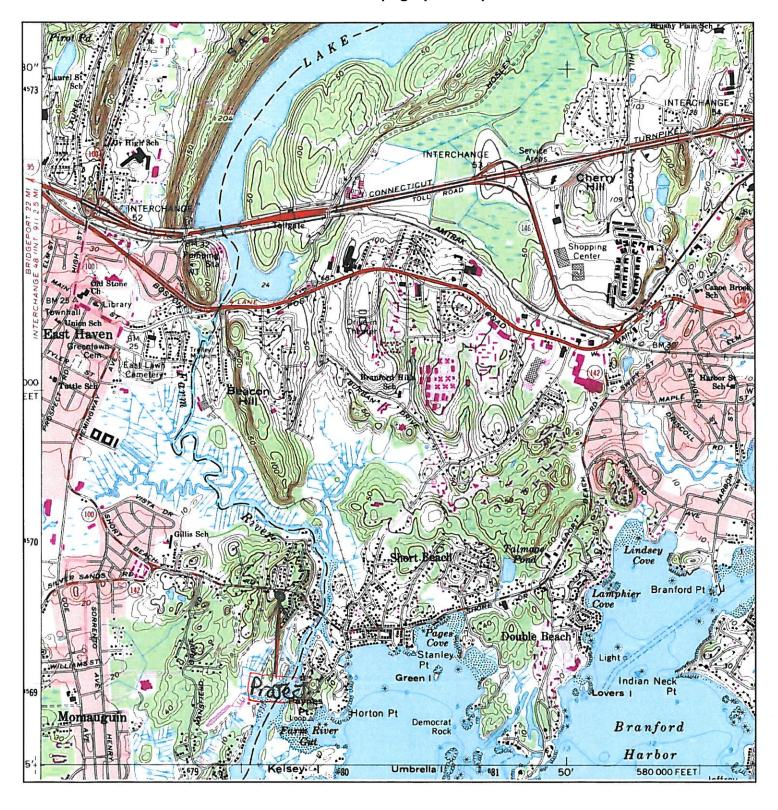
Or email request to: dep.nddbrequest@ct.gov

# Attachment C: Supplemental Information, Group 2 requirement

## Section i: Supplemental Site Information

1.	Existing Conditions
	Describe all natural and man-made features including wetlands, watercourses, fish and wildlife habitat, floodplains and any existing structures potentially affected by the subject activity. Such features should be depicted and labeled on the site plan that must be submitted. Photographs of current site conditions may be helpful to reviewers.
	Site Photographs (optional) attached
	☐ Site Plan/sketch of existing conditions attached
2.	Biological Surveys
	Has a biologist visited the site and conducted a biological survey to determine the presence of any endangered, threatened or special concern species
	If yes, complete the following questions and submit any reports of biological surveys, documentation of the biologist's qualifications, and any NDDB survey forms.
	Biologist(s) name:
	Habitat and/or species targeted by survey:
	Dates when surveys were conducted:
	☐ Reports of biological surveys attached
	☐ Documentation of biologist's qualifications attached
Sec	tion ii: Supplemental Project Information
1.	Provide a schedule for all phases of the project including the year, the month and/or season that the proposed activity will be initiated and the duration of the activity.
2.	Describe and quantify the proposed changes to existing conditions and describe any on-site or off-site impacts. In addition, provide an annotated site plan detailing the areas of impact and proposed changes to
	existing conditions.
6 8	
	Annotated Site Plan attached

## **Historical Topographic Map**



TARGET QUAD

NAME: **BRANFORD** 

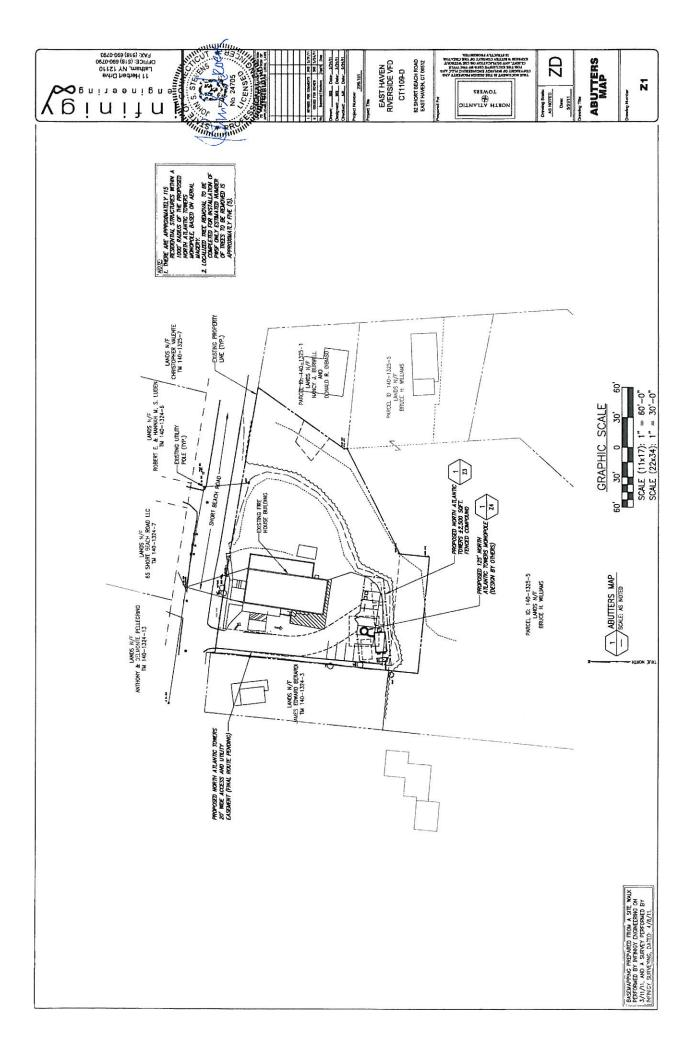
MAP YEAR: 1984 PHOTOREVISED:1967

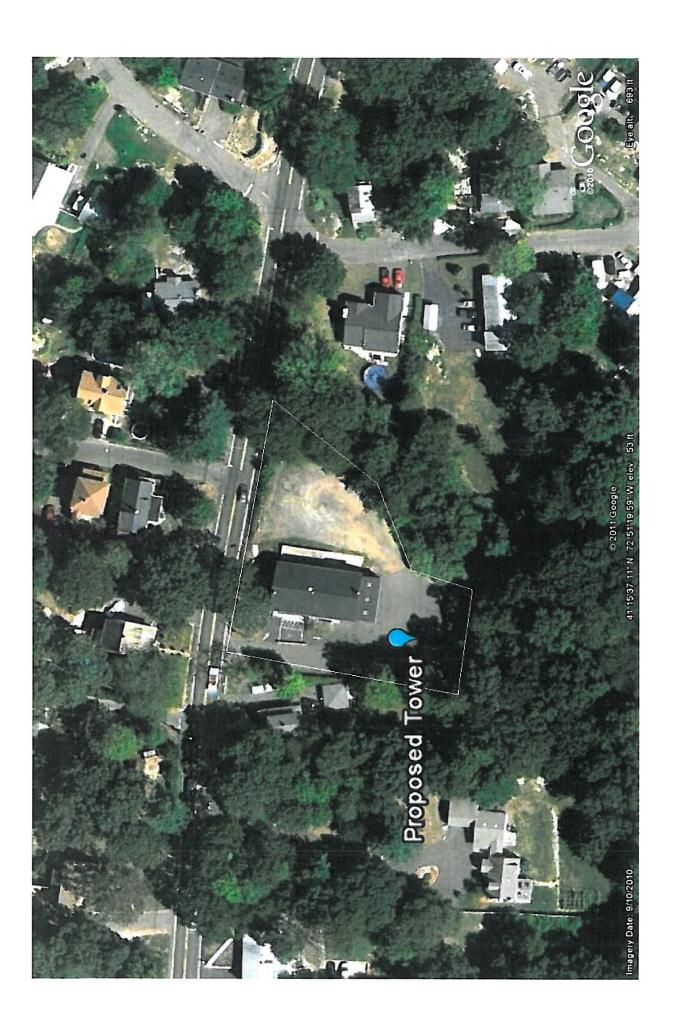
SERIES: 7.5 SCALE: 1:24000 SITE NAME: East Haven Riverside VFD

ADDRESS: 82 Short Beach Road East Haven, CT 06512

LAT/LONG: 41.2601 / -72.8558 CLIENT: Infinigy Engineering

CONTACT: Mark Kiburz INQUIRY#: 3102457.4 RESEARCH DATE: 06/22/2011







July 12, 2011

Douglas Jackson Town Of East Haven, Fire Dept. 200 Main St East Haven, CT 06512

Project: New communications tower at Riverside VFD, 82 Short Beach Rd., East Haven

Request No.: 201105794

Dear Douglas Jackson,

I have reviewed Natural Diversity Data Base maps and files regarding the area delineated on the map you provided for the proposed New communications tower at Riverside VFD, 82 Short Beach Rd., East Haven, Connecticut. I have determined that the proposed activities will not impact any extant populations of Federal or State Endangered, Threatened or Special Concern Species that occur in the vicinity of this property.

Natural Diversity Data Base information includes all information regarding critical biological resources available to us at the time of the request. This information is a compilation of data collected over the years by the Department of Environmental Protection's Natural History Survey and cooperating units of DEP, private conservation groups and the scientific community. This information is not necessarily the result of comprehensive or site-specific field investigations. Consultations with the Data Base should not be substitutes for on-site surveys required for environmental assessments. Current research projects and new contributors continue to identify additional populations of species and locations of habitats of concern, as well as, enhance existing data. Such new information is incorporated into the Data Base as it becomes available.

Please contact me if you have further questions at (860) 424-3592, or <a href="mailto:dawn.mckay@ct.gov">dawn.mckay@ct.gov</a>. Thank you for consulting the Natural Diversity Data Base. Also be advised that this is a preliminary review and not a final determination. A more detailed review may be conducted as part of any subsequent environmental permit applications submitted to DEP for the proposed site.

Sincerely,

Dawn M. McKay

Dawn M. Mc

Environmental Analyst 3