ATTACHMENT 3

PROJECT DESCRIPTION:

CONSTRUCTION OF PUBLIC UTILITY/PERSONAL WIRELESS SERVICE FACILITY CONSISTING OF A MONOPOLE TOWER, INITIALLY (1) EQUIPMENT SHELTER, AND A UTILITY BACKBOARD WITHIN A FENCED COMPOUND. NO WATER OR SEWER IS REQUIRED.

CODE COMPLIANCE:

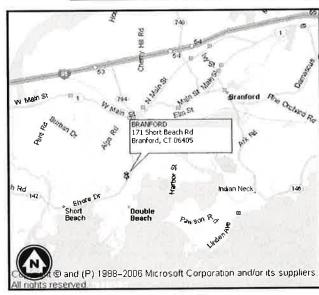
ALL WORK AND MATERIALS SHALL BE PERFORMED AND INSTALLED IN ACCORDANCE WITH THE CURRENT EDITIONS OF THE FOLLOWING CODES AS ADOPTED BY THE LOCAL GOVERNING AUTHORITIES. NOTHING IN THESE PLANS IS TO BE CONSTRUED TO PERMIT WORK NOT CONFORMING TO THE LATEST EDITIONS OF THE FOLLOWING:

- 1. CT BUILDING CODE
- 2. UNIFORM BUILDING CODE
- 3. BUILDING OFFICIALS AND CODE 7. NATIONAL ELECTRIC CODE ADMINISTRATORS (BOCA)
- 4. UNIFORM MECHANICAL CODE 9. CITY/COUNTY ORDINANCES
- 5. ANSI/TIA/EIA-222-F
- 6. UNIFORM PLUMBING CODE
- 8. LOCAL BUILDING CODE

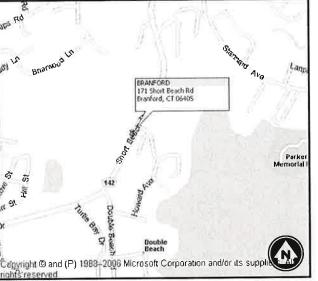
NORTH ATLANTIC **TOWERS**

BRANFORD SITE ID: CT1109-C

171 SHORT BEACH RD. BRANFORD, CT 06405







LOCATION MAP

engineering,

11 HERBERT DRIVE LATHAM, NY 12110 OFFICE #: (518) 690-0790 FAX #: (518) 690-0793

PROPOSED TOWER HEIGHT: ±120' AGL 41° 15' 46.04" N LATITUDE: 72° 50' 03.94" W LONGITUDE: ±59.1' AGL **ELEVATION:**

DIG ALERT:

CALL FOR UNDERGROUND UTILITIES PRIOR TO DIGGING:

1-800-922-4455 **EMERGENCY:**

CALL 911

NEW HAVEN COUNTY, CONNECTICUT

PROJECT INFORMATION

R3

BRANFORD SITE NAME:

CT1109-C SITE ID:

171 SHORT BEACH RD. BRANFORD, CT 06405 SITE ADDRESS:

ZONING JURISDICTION:

CONNECTICUT SITING COUNCIL

ZONING CLASSIFICATION:

PARCEL ID:

C10/000/002/00009

PARENT PARCEL SIZE: CONSTRUCTION AREA:

.87 ACRES ±2,500 SQ. FEET

LATITUDE:

41° 15' 46.04" N

LONGITUDE:

72° 50' 03.94" W

PROJECT DIRECTORY

PROPERTY OWNER:

171 SHORT BEACH ROAD REALTY, LLC

CONTACT:

TEL: (XXX) XXX-XXXX

APPLICANT:

NORTH ATLANTIC TOWERS 1001 3RD AVE WEST, SUITE 420

BRADENTON, FL 34205

CONTACT:

DAN SHRIVER (941) 757-5010

ENGINEER:

INFINIGY ENGINEERING PLLC 11 HERBERT DRIVE LATHAM, NY 12110

CONTACT:

KEN CURLEY (518) 690-0790

ATTORNEY:

CUDDY & FEDER LLP 445 HAMILTON AVE, 14TH FLOOR

WHITE PLAINS, NY 10601

CONTACT:

LUCIA CHIOCCHIO, ESQ. PHONE: (914) 761-1300

POWER COMPANY:

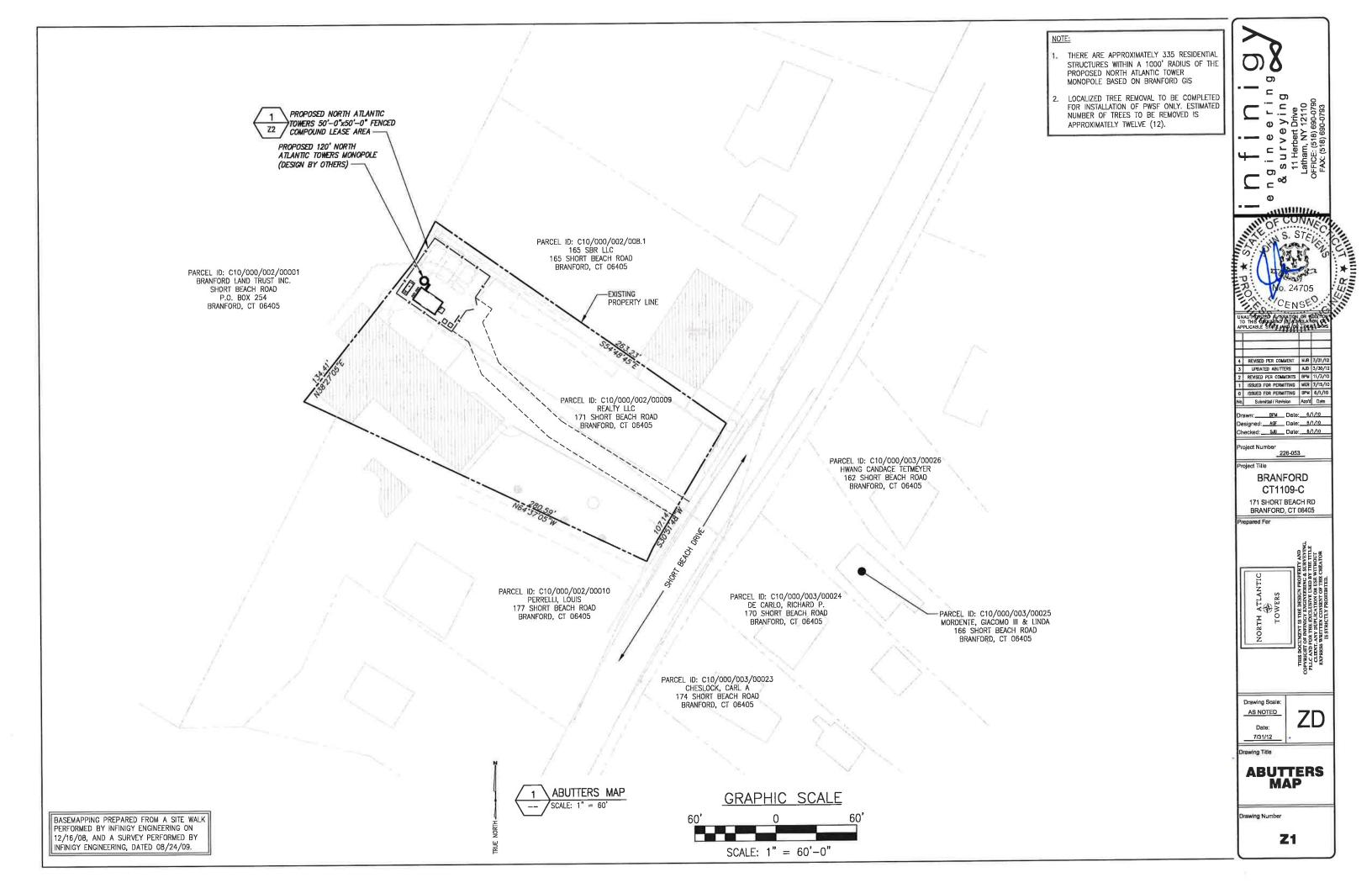
TBD

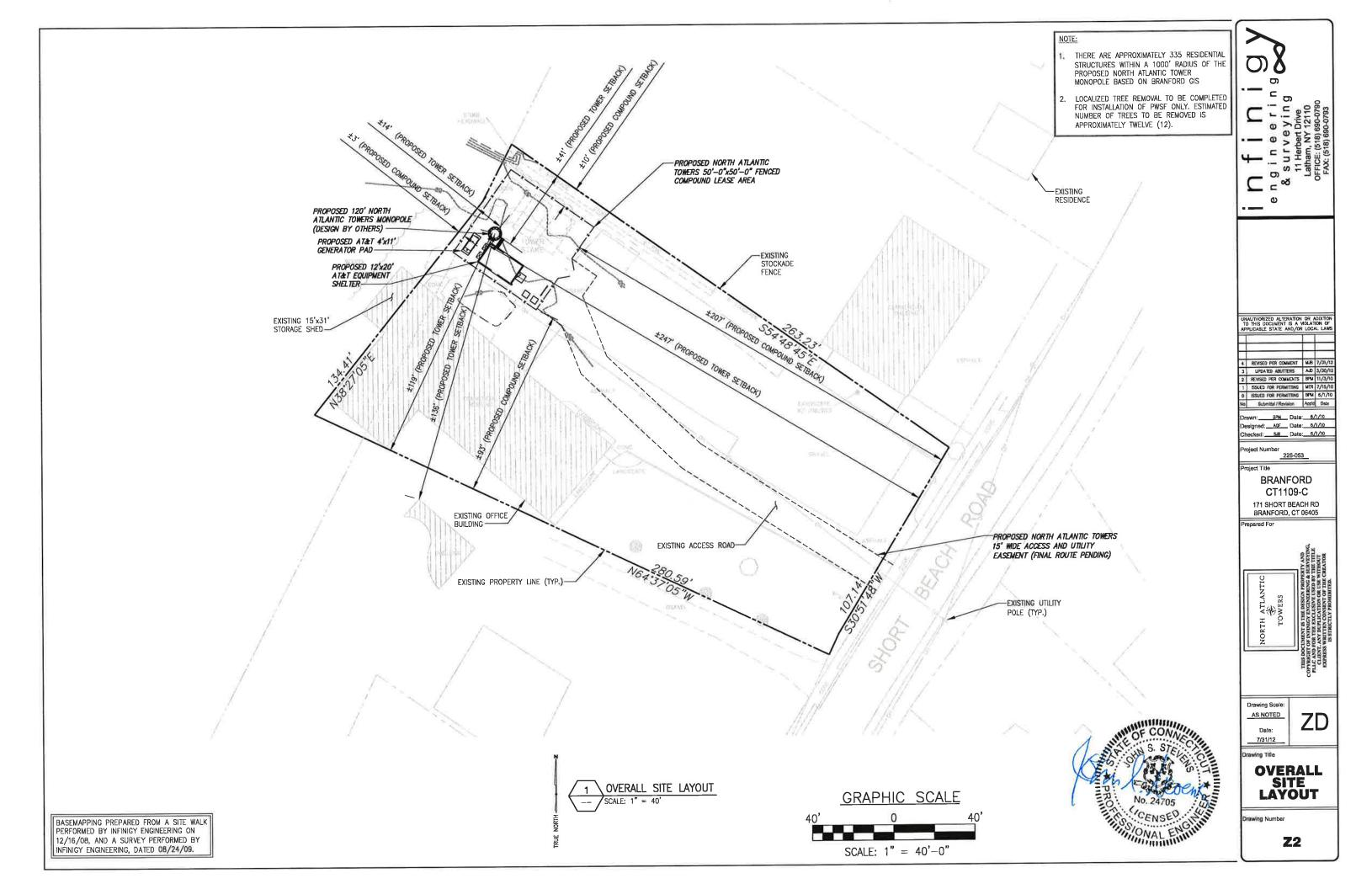
TELCO COMPANY: TBD

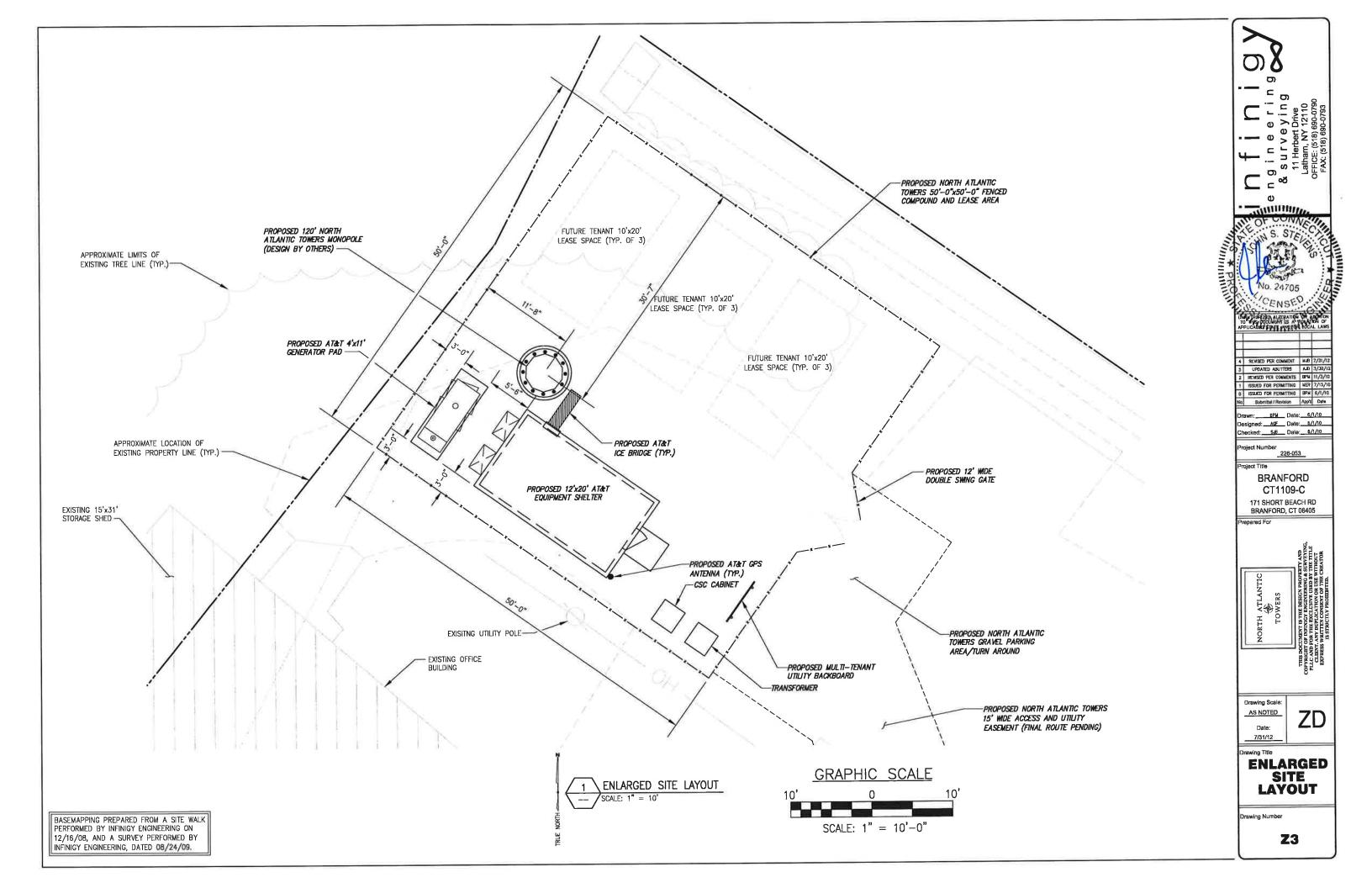
DRAWING INDEX

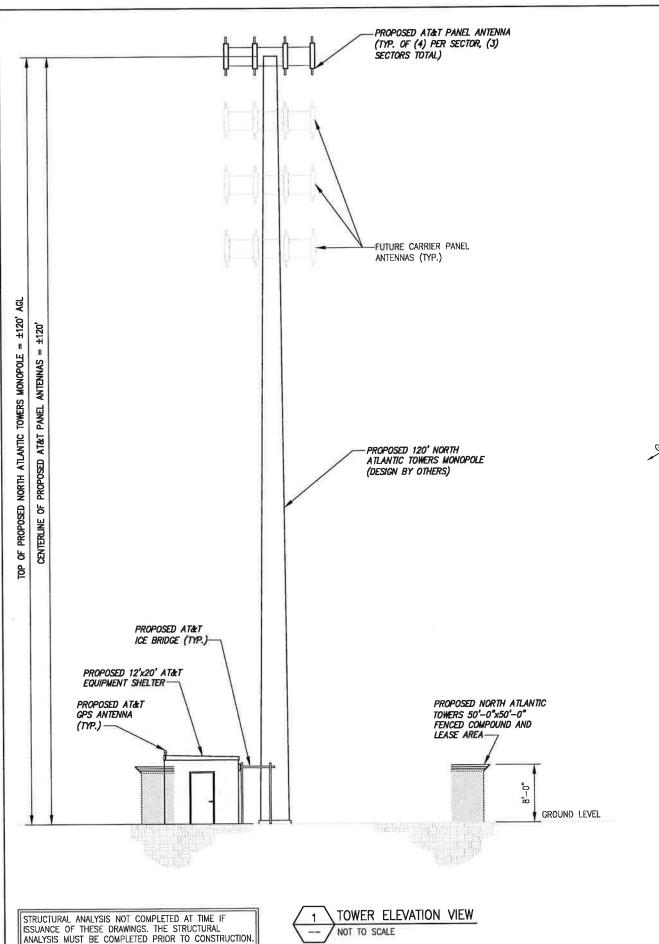
Bib tittil to title and			
DRWG. #	TITLE	REV.#	DATE
T1	TITLE SHEET	4	7/31/12
Z1	ABUTTERS MAP	4	7/31/12
Z2	OVERALL SITE LAYOUT	4	7/31/12
Z3	ENLARGED SITE LAYOUT	4	7/31/12
Z4	ELEVATION VIEW & DETAILS	4	7/31/12

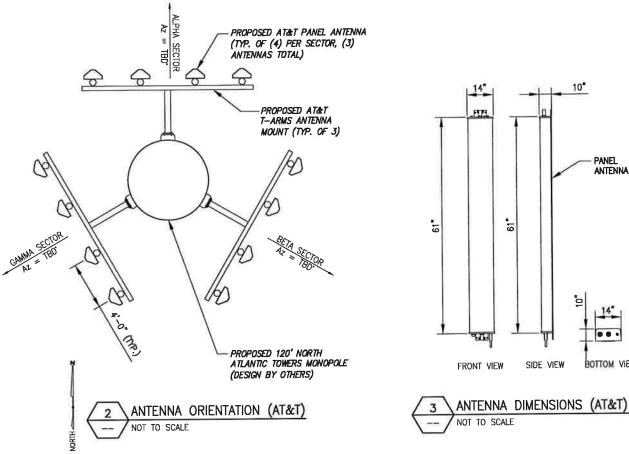


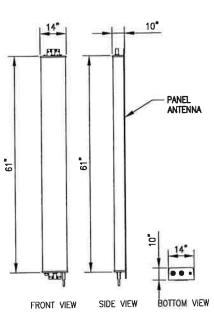












PROPOSED ANTENNA RAD CENTER IS PRELIMINARY AND IS SUBJECT TO CHANGE WITH FINAL RF CONFIGURATION BY RF ENGINEER.



3 UPDATED ABUTTERS ALD 3/30/ ISSUED FOR PERMITTING BPM 6/1/1 necked: SJB Date: 6/1/10 226-053 roject Title BRANFORD CT1109-C 171 SHORT BEACH RD BRANFORD, CT 06405 Drawing Scale: AS NOTED Date: 7/31/12 **ELEVATION** VIEW & **DETAILS**

Z4