ATTACHMENT 5 PART 5



NORTH ATLANTIC TOWERS, LLC and NEW CINGULAR WIRELESS PCS, LLC ("AT&T") RESPONSES TO CONNECTICUT SITING COUNCIL INTERROGATORIES SET II

Q8. Please quantify how much of the proposed tower would be visible from each photosimulation location at 150 feet and 110 feet.

Approximate Amount of Tower Visible Above Treeline MONOPINE (feet)		
Photosimulation Location*	150' Monopine	110' Monopine
PH-1	50'	10'
PH-2	50'	10'
PH-3	50'	10'
PH-4	55'	15'
PH-5	55'	15'
PH-6	35'	Not Visible
PH-7	55'	15'
PH-8	55'	15'
PH-9	65'	25'
PH-10	Not visible from this location	
PH-11	50'	10'
PH-12	55'	15'
PH-13	Not visible from this location	
PH-14	55'	15'
PH-15	20'	Not Visible
PH-16	Not visible from this location	
PH-17	Not visible from this location	
PH-18	Not visible from this location	
PH-19	60'	20'
PH-20	45'	Not Visible
PH-21	Not visible from this location	
PH-22	Not visible from this location	
PH-23	55'	15'
PH-24	Not visible from this location	
PH-25	45'	Not Visible
PH-26	40'	Not Visible
PH-27	40'	Not Visible
PH-28	50'	10'

^{*}Photosimulation locations as presented in Infinigy's *Leaf-Off Balloon Float and Field Reconnaissance Survey* dated December 20, 2011.







Route 198 Woodstock, CT 06282

Woodstock - Photo 1 (12/2/11) CT1182

110' Monopine Simulation

View from along east side of Route 171, adjacent to residence at 3 Barber Road, approx. 0.51 miles East-northeast of the proposed site. Focal length approximately 55 mm.








Route 198 Woodstock, CT 06282

Woodstock - Photo 2 (12/2/11) CT1182

110' Monopine Simulation

View from Shaw Road, adjacent to driveway entrance for residence at 15 Shaw Road, approx. 0.49 miles Northeast of the proposed site. Focal length approximately 55 mm.







Route 198 Woodstock, CT 06282

110' Monopine SimulationView from driveway at 3 Shaw Road, approx. 0.53 miles East-Northeast of the proposed site. Focal length approximately 55 mm.








Route 198 Woodstock, CT 06282

110' Monopine SimulationView from the intersection of Shaw Road and Rt. 171, approx. 0.55 miles East-Northeast of the proposed site. Focal length approximately 55 mm.








Route 198 Woodstock, CT 06282

Woodstock - Photo 5 (12/2/11) CT1182

110' Monopine Simulation

View from Shaw Road, 200' NW of the intersection with Rt. 171, approx. 0.51 miles East-Northeast of the proposed site. Focal length approximately 55 mm.







Route 198 Woodstock, CT 06282

110' Monopine SimulationView from in front of 1651 Rt. 171, approx. 0.54 miles East-Northeast of the proposed site. Focal length approximately 55 mm.