
ATTACHMENT 4 PHOTOGRAPHS


infinigy engineering	11 Herbert Drive Latham, New York 12110	2110 Looking W-SW from along east side of Rt. 171, adjacent to residence at 3 Barber Road, approx. 0.51 miles from tower (barely visible through trees)		
CLIENT NAME: North Atlantic Towers	SITE LOCATION: Route 198 Woodstock, Connecticut	PROJECT NAME: NAT – Woodstock	PROJECT NO.: 226-064	
		<image/>		





infinigy engineering	11 Herbert Drive Latham, New York 12110	Photo Location PH-3 Date: 12/2/2011 Focal Length = 55 mm Looking W-SW from driveway at 3 Shaw Road, approx. 0.53 miles from tower (visible above treeline)	
CLIENT NAME: North Atlantic Towers	SITE LOCATION: Route 198 Woodstock, Connecticut	PROJECT NAME: NAT – Woodstock	PROJECT NO.: 226-064
	Balloon		


F

infiniav		Photo Location PH-4	
infinigy engineering	11 Herbert Drive	Date: 12/2/2011 Focal Length = 55	mm
engineering	Latham, New York 12110	Looking W-SW from intersection of Shaw Road an	
\sim		0.55 miles from tower (visible above tre	
CLIENT NAME:	SITE LOCATION:	PROJECT NAME:	PROJECT NO.:
North Atlantic Towers	Route 198	NAT – Woodstock	226-064
	Woodstock, Connecticut		



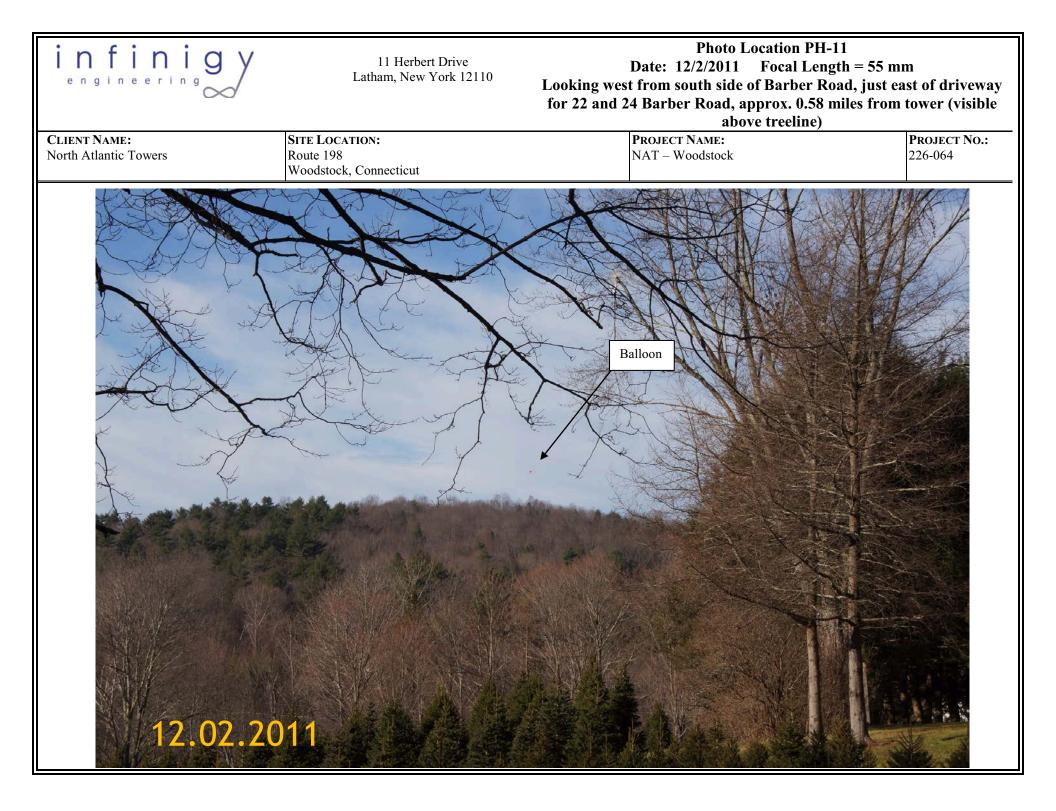















infinig engineering CLIENT NAME: North Atlantic Towers	11 Herbert Drive Latham, New York 12110 SITE LOCATION: Route 198	Photo Location PH-13 Date: 12/2/2011 Focal Length = Looking W-SW from Barber Road, 110 feet ea Barber Road, approx. 0.60 miles from tow PROJECT NAME: NAT – Woodstock	nst of driveway to 30
	<page-header></page-header>	<image/>	






infinigy engineering	11 Herbert Drive Latham, New York 12110	Photo Location PH-1 Date: 12/2/2011 Focal Leng Looking SW from intersection of Shaw Ros 0.45 miles from tower (not	th = 55 mm ad and Rt. 198, approx. visible)
CLIENT NAME: North Atlantic Towers	SITE LOCATION: Route 198 Woodstock, Connecticut	PROJECT NAME: NAT – Woodstock	Project No.: 226-064
		<image/>	
12.02.20	011		

infinig y	Photo Location PH-17 11 Herbert Drive Latham, New York 12110 11 Horbert Drive Latham, New York 12110 11 Herbert Drive Looking SW from Rt. 198, 75 feet south of the intersection Road (30 feet west of road, adjacent to barn structure), a miles from tower (not visible)		th = 55 mm he intersection with Shaw a structure), approx. 0.44 sible)
CLIENT NAME: North Atlantic Towers	SITE LOCATION: Route 198 Woodstock, Connecticut	PROJECT NAME: NAT – Woodstock	PROJECT NO.: 226-064
12.02.2			




infinigy engineering	Photo Location PH-19 11 Herbert Drive Date: 12/2/2011 Focal Length = 55 mm Latham, New York 12110 Looking S-SW from Crooked Trail Extension along the northern end of Witches Woods Lake, approx. 1.1 miles from tower (visible above treeline)		long the northern end
CLIENT NAME: North Atlantic Towers	SITE LOCATION: Route 198 Woodstock, Connecticut	PROJECT NAME: NAT – Woodstock	PROJECT NO.: 226-064
	<image/>	<image/>	




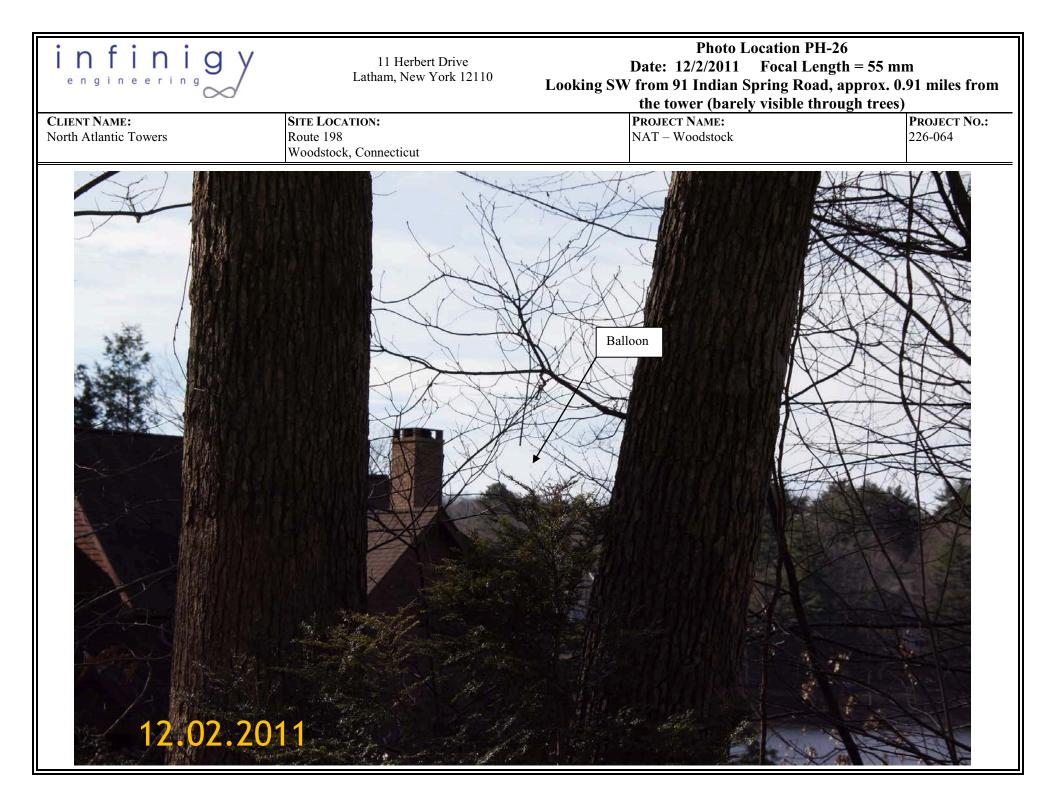














infinigy engineering	11 Herbert Drive Latham, New York 12110	$UAIE_{A} = U[L][L][L][L][L][L][L][L][L][L][L][L][L][$		
CLIENT NAME: North Atlantic Towers	SITE LOCATION: Route 198 Woodstock, Connecticut	PROJECT NAME: NAT – Woodstock	PROJECT NO.: 226-064	
	<image/>			