



**DATE: AUG 2011** 

SITE: AMTRAK GUILFORD VIEW 1 - EXISTING VIEW FROM MOOSE HILL ROAD LOOKING SOUTHEAST TOWARDS SITE

# T-MOBILE NORTHEAST LLC





**DATE: AUG 2011** 

SITE: AMTRAK GUILFORD VIEW 1 - PROPOSED VIEW FROM MOOSE HILL ROAD LOOKING SOUTHEAST TOWARDS SITE

### T-MOBILE NORTHEAST LLC





DATE: AUG 2011

SITE: AMTRAK GUILFORD VIEW 2 - EXISTING VIEW FROM MOOSE HILL ROAD LOOKING EAST TOWARDS SITE

### T-MOBILE NORTHEAST LLC





DATE: AUG 2011 | SITE: AI

SITE: AMTRAK GUILFORD VIEW 2 - PROPOSED VIEW FROM MOOSE HILL ROAD LOOKING EAST TOWARDS SITE

### T-MOBILE NORTHEAST LLC





**DATE: AUG 2011** 

SITE: AMTRAK GUILFORD VIEW 3 - EXISTING VIEW FROM DROMARA ROAD LOOKING EAST TOWARDS SITE

### T-MOBILE NORTHEAST LLC





**DATE: AUG 2011** 

SITE: AMTRAK GUILFORD VIEW 3 - PROPOSED VIEW FROM DROMARA ROAD LOOKING EAST TOWARDS SITE

### T-MOBILE NORTHEAST LLC





DATE: AUG 2011 | SITE: A

SITE: AMTRAK GUILFORD VIEW 4 - EXISTING VIEW FROM SHELL BEACH ROAD LOOKING NORTH TOWARDS SITE

### T-MOBILE NORTHEAST LLC





**DATE: AUG 2011** 

SITE: AMTRAK **GUILFORD** 

VIEW 4 - PROPOSED VIEW FROM SHELL BEACH ROAD LOOKING NORTH TOWARDS SITE

### T-MOBILE NORTHEAST LLC





DATE: AUG 2011 SITE: AMTRAK GUILFORD

VIEW 5 - EXISTING VIEW FROM LEETES ISLAND ROAD LOOKING WEST TOWARDS SITE

### T-MOBILE NORTHEAST LLC





DATE: AUG 2011

SITE: AMTRAK GUILFORD VIEW 5 - PROPOSED VIEW FROM LEETES ISLAND ROAD LOOKING WEST TOWARDS SITE

### T-MOBILE NORTHEAST LLC






DATE: AUG 2011 SITE: AMTRAK GUILFORD

VIEW 6 - EXISTING VIEW FROM UNCAS POINT ROAD LOOKING NORTH TOWARDS SITE

### T-MOBILE NORTHEAST LLC





DATE: AUG 2011 SITE: AMTRAK GUILFORD

VIEW 6 - PROPOSED VIEW FROM UNCAS POINT ROAD LOOKING NORTH TOWARDS SITE

### T-MOBILE NORTHEAST LLC





DATE: AUG 2011 SITE: AMTRAK GUILFORD

VIEW 7 - NON-VISIBLE VIEW FROM OLD SACHEMS HEAD ROAD LOOKING NORTHWEST TOWARDS SITE

# T-MOBILE NORTHEAST LLC





**DATE: AUG 2011** 

SITE: AMTRAK GUILFORD VIEW 8 - EXISTING VIEW FROM MOOSE HILL ROAD LOOKING SOUTHEAST TOWARDS SITE

### T-MOBILE NORTHEAST LLC





**DATE: AUG 2011** 

SITE: AMTRAK GUILFORD VIEW 8 - PROPOSED VIEW FROM MOOSE HILL ROAD LOOKING SOUTHEAST TOWARDS SITE (SEASONAL VISIBILITY)

### T-MOBILE NORTHEAST LLC





**DATE: AUG 2011** 

SITE: AMTRAK GUILFORD VIEW 9 - EXISTING VIEW FROM MOOSE HILL ROAD LOOKING SOUTHEAST TOWARDS SITE

### T-MOBILE NORTHEAST LLC





**DATE: AUG 2011** 

SITE: AMTRAK GUILFORD VIEW 9 - PROPOSED VIEW FROM MOOSE HILL ROAD LOOKING SOUTHEAST TOWARDS SITE (SEASONAL VISIBILITY)

### T-MOBILE NORTHEAST LLC





**DATE: AUG 2011** 

SITE: AMTRAK GUILFORD VIEW 10 - EXISTING VIEW FROM MOOSE HILL ROAD LOOKING NORTHEAST TOWARDS SITE

### T-MOBILE NORTHEAST LLC






**DATE: AUG 2011** 

SITE: AMTRAK GUILFORD VIEW 10 - PROPOSED VIEW FROM MOOSE HILL ROAD LOOKING NORTHEAST TOWARDS SITE (SEASONAL VISIBILITY)

### T-MOBILE NORTHEAST LLC





DATE: AUG 2011

SITE: AMTRAK GUILFORD VIEW 11 - EXISTING VIEW FROM DROMARA ROAD LOOKING EAST TOWARDS SITE

### T-MOBILE NORTHEAST LLC





DATE: AUG 2011

SITE: AMTRAK GUILFORD VIEW 11 - PROPOSED VIEW FROM DROMARA ROAD LOOKING EAST TOWARDS SITE (SEASONAL VISIBILITY)

### T-MOBILE NORTHEAST LLC





**DATE: AUG 2011** 

SITE: AMTRAK GUILFORD VIEW 12 - EXISTING VIEW FROM DROMARA ROAD LOOKING SOUTHEAST TOWARDS SITE

# T-MOBILE NORTHEAST LLC





**DATE: AUG 2011** 

SITE: AMTRAK GUILFORD VIEW 12 - PROPOSED VIEW FROM DROMARA ROAD LOOKING SOUTHEAST TOWARDS SITE (SEASONAL VISIBILITY)

# T-MOBILE NORTHEAST LLC





**DATE: AUG 2011** 

SITE: AMTRAK GUILFORD VIEW 13 - NON-VISIBLE VIEW FROM SHELL BEACH ROAD LOOKING NORTH TOWARDS SITE

### T-MOBILE NORTHEAST LLC





**DATE: AUG 2011** 

SITE: AMTRAK GUILFORD VIEW 14 - EXISTING VIEW FROM LEETES ISLAND ROAD LOOKING NORTHEAST TOWARDS SITE

### T-MOBILE NORTHEAST LLC





**DATE: AUG 2011** 

SITE: AMTRAK GUILFORD VIEW 14 - PROPOSED VIEW FROM LEETES ISLAND ROAD LOOKING NORTHEAST TOWARDS SITE (SEASONAL VISIBILITY)

### T-MOBILE NORTHEAST LLC





DATE: AUG 2011 SITE: AMTRAK GUILFORD

VIEW 15 - EXISTING VIEW FROM LEETES ISLAND ROAD LOOKING WEST TOWARDS SITE

## T-MOBILE NORTHEAST LLC





DATE: AUG 2011 SITE: AMTE

SITE: AMTRAK GUILFORD VIEW 15 - PROPOSED VIEW FROM LEETES ISLAND ROAD LOOKING WEST TOWARDS SITE (SEASONAL VISIBILITY)

### T-MOBILE NORTHEAST LLC





DATE: AUG 2011 SITE: AMTRAK GUILFORD

VIEW 16 - NON-VISIBLE VIEW FROM LEETES ISLAND ROAD LOOKING WEST TOWARDS SITE

### T-MOBILE NORTHEAST LLC





DATE: AUG 2011 | SITE: AMT

SITE: AMTRAK GUILFORD VIEW 17 - NON-VISIBLE VIEW FROM OLD SACHEMS HEAD ROAD LOOKING NORTHWEST TOWARDS SITE

### T-MOBILE NORTHEAST LLC





DATE: AUG 2011

SITE: AMTRAK GUILFORD VIEW 18 - NON-VISIBLE VIEW FROM WESTWOODS TRAILS LOOKING WEST TOWARDS SITE

### T-MOBILE NORTHEAST LLC





DATE: AUG 2011

SITE: AMTRAK GUILFORD VIEW 19 - NON-VISIBLE VIEW FROM SCENIC VIEWPOINT ON WESTWOODS TRAILS LOOKING SOUTH TOWARDS SITE

### T-MOBILE NORTHEAST LLC





**DATE: AUG 2011** 

SITE: AMTRAK GUILFORD VIEW 20 - NON-VISIBLE VIEW FROM QUARRY ROAD LOOKING SOUTHEAST TOWARDS SITE

### T-MOBILE NORTHEAST LLC





**DATE: AUG 2011** 

SITE: AMTRAK GUILFORD VIEW 21 - NON-VISIBLE VIEW FROM 3 MILE COURSE LOOKING SOUTHWEST TOWARDS SITE

### T-MOBILE NORTHEAST LLC





**DATE: AUG 2011** 

SITE: AMTRAK GUILFORD VIEW 22 - NON-VISIBLE VIEW FROM NORTON AVENUE LOOKING SOUTHWEST TOWARDS SITE

### T-MOBILE NORTHEAST LLC





DATE: AUG 2011 SITE: AMTRAK GUILFORD

VIEW 23 - NON-VISIBLE VIEW FROM LEETES ISLAND ROAD LOOKING EAST TOWARDS SITE

## T-MOBILE NORTHEAST LLC





**DATE: AUG 2011** 

SITE: AMTRAK GUILFORD VIEW 24 - NON-VISIBLE VIEW FROM FLYING POINT ROAD LOOKING EAST TOWARDS SITE

### T-MOBILE NORTHEAST LLC






**DATE: JAN 2010** 

SITE: AMTRAK GUILFORD VIEW 25 - NON-VISIBLE VIEW FROM WHITE TRAIL NEAR RAILROAD LOOKING WEST TOWARDS SITE

### T-MOBILE NORTHEAST LLC





DATE: JAN 2010 | SITE: AM1

SITE: AMTRAK GUILFORD VIEW 26 - NON-VISIBLE VIEW FROM WHITE TRAIL NEAR CARVED ROCK SCULPTURES LOOKING WEST TOWARDS SITE

### T-MOBILE NORTHEAST LLC





**DATE: JAN 2010** 

SITE: AMTRAK GUILFORD VIEW 27 - NON-VISIBLE VIEW FROM BLUE TRAIL LOOKING SOUTH TOWARDS SITE

### T-MOBILE NORTHEAST LLC





DATE: JAN 2010 SITE: AMTRAK GUILFORD

VIEW 28 - NON-VISIBLE VIEW FROM ROCK CANOPY YELLOW TRAIL LOOKING SOUTH TOWARDS SITE

### T-MOBILE NORTHEAST LLC





DATE: JAN 2010 SITE: AMTRAK GUILFORD

VIEW 29 - NON-VISIBLE VIEW FROM GREEN TRAIL LOOKING SOUTH TOWARDS SITE

### T-MOBILE NORTHEAST LLC





**DATE: JAN 2010** 

SITE: AMTRAK GUILFORD VIEW 30 - NON-VISIBLE VIEW FROM TRAIL NEAR THE END OF DUNK ROCK ROAD LOOKING SOUTHWEST TOWARDS SITE

### T-MOBILE NORTHEAST LLC