

T--Mobile-

35 GRIFFIN ROAD BLOOMFIELD, CT 06002 OFFICE: (860)-692-7100 FAX: (860)-692-7159

DRAWING INDEX

T-1 TITLE SHEET & INDEX

A-1 ABUTTERS MAP

SP-1 SITE PLAN

SP-2 COMPOUND PLAN AND TOWER ELEVATION

AE-1 AERIAL MAP

*SITE INFORMATION:

-SITE NAME: BRANFORD 2 -SITE ID NUMBER:. CTNH802B SITE ADDRESS PLEASANT POINT ROAD BRANFORD, CT 06405

-MAP H08 -BLOCK:. -LOT

R-5 & PINE ORCHARD -70NE: OVERLAY BOUNDARY -LATITUDE 41° 16' 33.48" N -LONGITUDE 72° 45' 56.05" W -ELEVATION: 25'± AMSL -FEMA/FIRM 70NF 'A6' & 'B' DESIGNATION -ACREAGE: 92.3 Ac

THIS DOCUMENT IS THE CREATION, DESIGN, PROPERTY AND COPYRIGHTED WORK OF T-MOBILE NORTHEAST, LLC, ANY DUPLICATION OR USE WITHOUT EXPRESS WRITTEN CONSENT IS STRICTLY PROHIBITED. DUPLICATION AND USE BY GOVERNMENT AGENCIES FOR THE PURPOSES OF CONDUCTING THEIR LAWFULLY AUTHORIZED REGULATORY AND ADMINISTRATIVE FUNCTIONS IS SPECIFICALLY ALLOWED



CONTACT PERSONNEL

APPLICANT: T-MOBILE NORTHEAST, LLC 35 GRIFFIN ROAD BLOOMFIELD, CT 06002

LANDLORD TILCON, INC. (a.k.a. TILCON MINERALS INC.) 624 BLACK ROCK AVENUE NEW BRITAIN, CT

T-MOBILE PROJECT MANAGER: PAUL SAENZ (914) 447-3581

T-MOBILE PROJECT ATTORNEY: JULIE D. KOHLER, ESQ. COHEN AND WOLF, P.C 1115 BROAD STREET BRIDGEPORT, CT 06604 203-337-4157

POWER PROVIDER: CL&P (203) 245-5412 TONY SARUBBI - CASE# 1408835

> TELCO PROVIDER: AT&T: (800)-727-8368

CALL BEFORE YOU DIG: (800) 922-4455

GOVERNING CODEs: 2005 CONNECTICUT BUILDING CODE (2003 IBC BASIS) NATIONAL ELECTRIC CODE EIA/TIA 222F

SITE INFORMATION

CTNH802B

BRANFORD 2 PLEASANT POINT ROAD **BRANFORD, CT 06405**

PERMITTING DOCUMENTS **BRANFORD 2** PLEASANT POINT ROAD

BRANFORD, CT 06405 DESIGN TYPE:

RAW LAND

REVISIONS:

REV.1: 12/23/09: FOR TECH RPT: SMC

REV.2: 04/29/10: FOR CSC: SMC

REV.3: 06/10/10: FOR CSC: SMC

REV.4: 09/17/10: FOR CSC: SMC

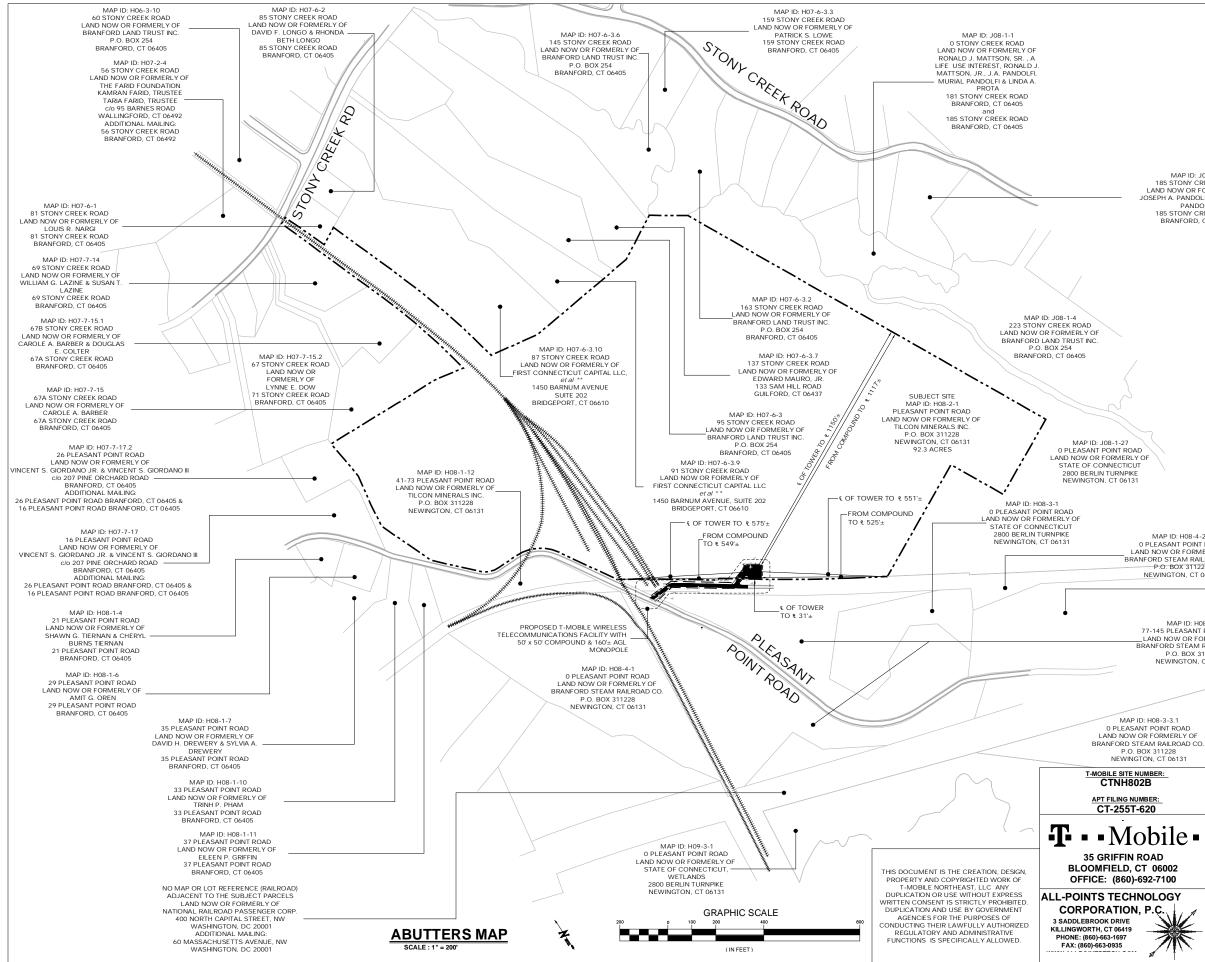
REV.5: 01/07/11: FOR CSC: SMC

TITLE SHEET AND INDEX APT FILING NUMBER: CT-255T-620 APT DRAWING NUMBER: CTNH802B T-1.DWG DRAWN BY: RCB CHECKED BY: SMC

SHEET NUMBE

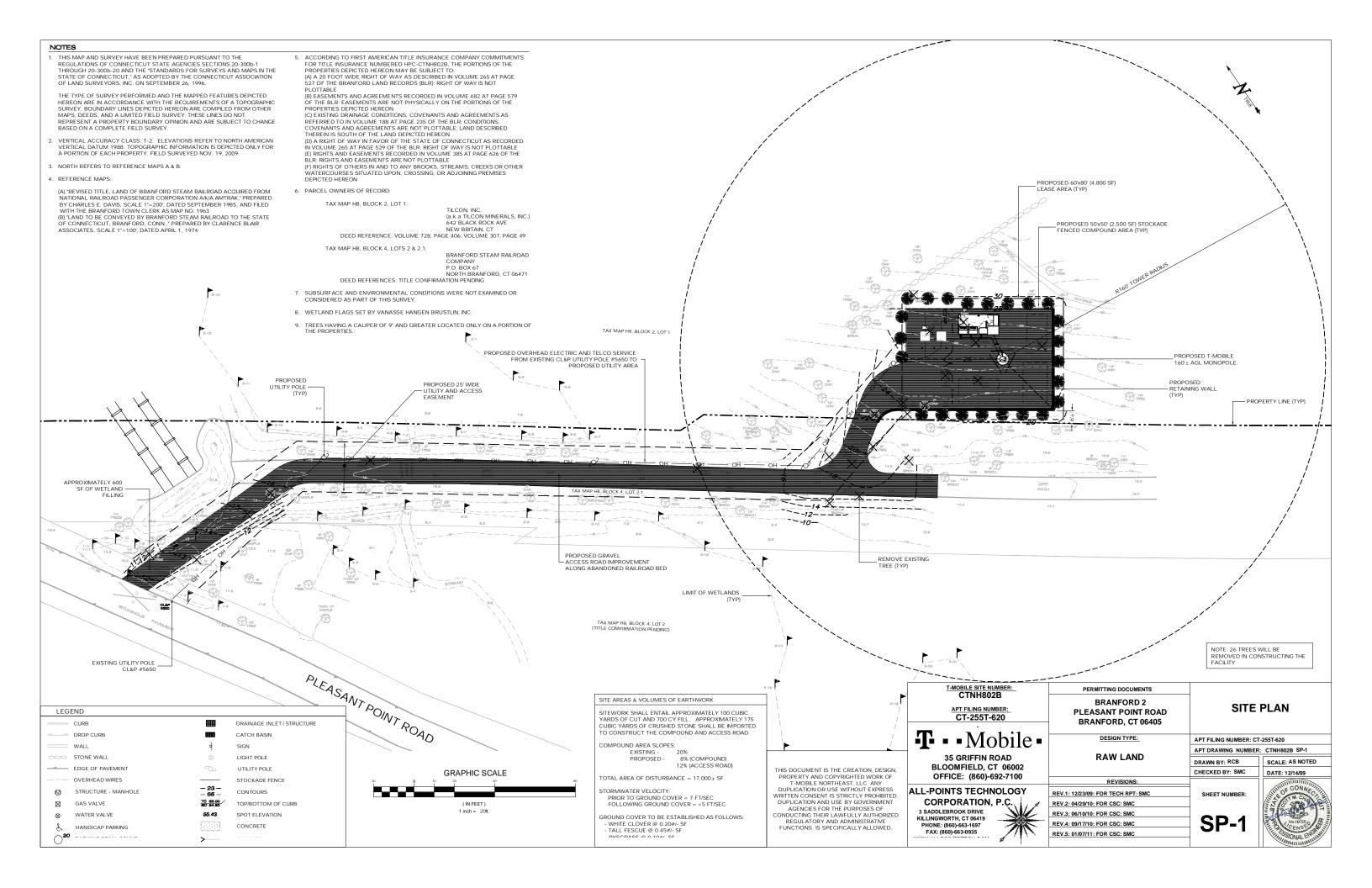
Τ-1

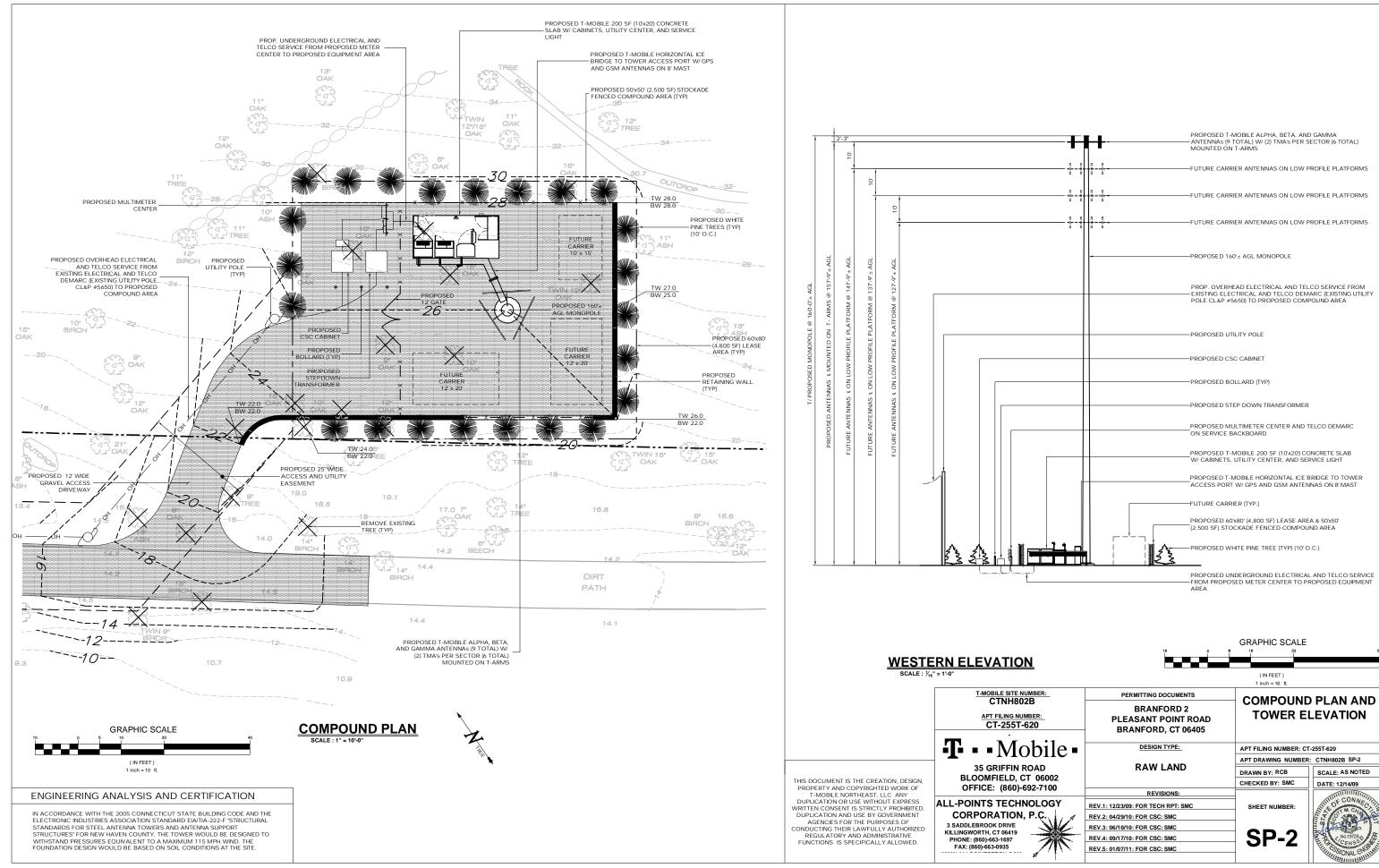




** ADDITIONAL ABUTTERS INFORMATION FIRST CONNECTICUT CAPITAL LLC 1450 BARNUM AVENUE, SUITE 202 BRIDGEPORT, CT 06610 STEPHEN G. CASTAGNO 310 GREENWICH STREET, APT, 27K NEW YORK NY 10013 NEKO DELEORNO, PALIL DELEORNO TALIA DELFORNO, PAUL DELFOR TALIA DELFORNO & VITO DELFOR 901 SOUTH ORANGE AVENUE SHORT HILLS, NJ 07078 MICHAEL HENNEBERRY OR RHONDA HENNEBERRY 439 SHAKER RIDGE DRIVE CANAAN, NY ADDDITIONAL MAILING 2373 STATE ROUTE 295 MAP ID: J08-1-2 185 STONY CREEK ROAD CANAAN, NY 12029 LAND NOW OR FORMERLY OF SEPH & PANDOLEL& MURIEL M MATTHEW NYDEN PANDOLFI & MORIEI PANDOLFI 185 STONY CREEK ROAD BRANFORD, CT 06405 LISA NYDEN 26 INDIAN HILL ROAD STAMFORD, CT ADDITIONAL MAILING 205 MEADOWS END ROAD MONROE, CT 06468 MICHAEL VALANTE a.k.a. MICHAEL VALENTE 8 BIG PINES ROAD WESTPORT, CT 06880 HARRIET HERBACK a.k.a. HARRIET HERBACH 44 WETHERHILL WAY DAYTON NJ ADDITIONAL MAILING 11193 BRANDYWINE LAKE WAY BOYNTON BEACH, FL 33473 LISA HERBACK-OORBEEK a.k.a LISA HERBACH-OORBEEK 44 WETHERHILL WAY DAYTON, NJ ADDITIONAL MAILING 11193 BRANDYWINE I AKE WAY BOYNTON BEACH, FL 33473

MAP ID: H08-4-2.1 0 PLEASANT POINT ROAD LAND NOW OR FORMERLY OF BRANFORD STEAM RAILROAD CC P.O. BOX 311228 MAP ID: H08-3-3 NEWINGTON, CT 06131 149-181 PLEASANT POINT ROAD LAND NOW OR FORMERLY OF BRANFORD STEAM RAILROAD CO P.O. BOX 311228 NEWINGTON, CT 06131 MAP ID: H08-4-2 77-145 PLEASANT POINT ROAD LAND NOW OR FORMERLY OF BRANFORD STEAM RAILROAD CO. P.O. BOX 311228 NEWINGTON, CT 06131 MAP ID: H09-3-3 180 PLEASANT POINT ROAD I AND NOW OR FORMERLY OF BRANFORD LAND TRUST INC. P.O. BOX 254 BRANFORD, CT 06405 PERMITTING DOCUMENTS **ABUTTERS BRANFORD 2** MAP PLEASANT POINT ROAD BRANFORD, CT 06405 DESIGN TYPE: APT FILING NUMBER: CT-255T-620 APT DRAWING NUMBER: CTNH802B RAW LAND DRAWN BY: RCB SCALE: AS NOTED CHECKED BY: SMC DATE: 12/14/09 REVISIONS: REV.1: 12/23/09: FOR TECH RPT: SMC SHEET NUMBER REV.2: 04/29/10: FOR CSC: SMC REV.3: 06/10/10: FOR CSC: SMC **A-1** REV.4: 09/17/10: FOR CSC: SMC REV.5: 01/07/11: FOR CSC: SMC





			64
		(IN FEET) 1 inch = 16 ft.	
R:	PERMITTING DOCUMENTS	COMPOUND PLAN AND	
<u>:-</u>	BRANFORD 2 PLEASANT POINT ROAD BRANFORD, CT 06405	TOWER ELEVATION	
oile•	DESIGN TYPE:	APT FILING NUMBER: CT-255T-620	
		APT DRAWING NUMBER: CTNH802B SP-2	
D	RAW LAND	DRAWN BY: RCB	SCALE: AS NOTED
6002 7100		CHECKED BY: SMC	DATE: 12/14/09
/100	REVISIONS:		
.OGY	REV.1: 12/23/09: FOR TECH RPT: SMC	SHEET NUMBER:	THE OF CONNECTION
Ç.,	REV.2: 04/29/10: FOR CSC: SMC		EZOS
	REV.3: 06/10/10: FOR CSC: SMC		
	REV.4: 09/17/10: FOR CSC: SMC	SP-2	E B (No.19728) E
	REV.5: 01/07/11: FOR CSC: SMC		FILESSIONAL ENGINEER