Photographic Documentation and Simulations

Proposed Wireless Telecommunications Facility

East Woodstock Potential Alternate Site Location 445 Prospect Street Woodstock, CT

SUBMITTED TO:

veri on wireless

SUBMITTED BY:



Photolog Map

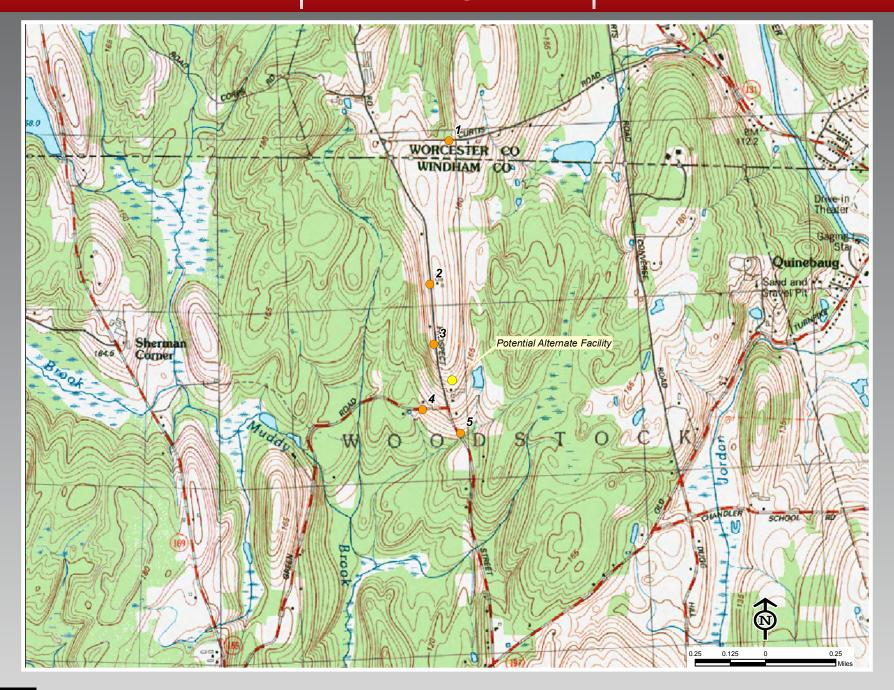








PHOTO TAKEN FROM CURTISS ROAD, LOOKING SOUTHWEST DISTANCE FROM THE PHOTOGRAPH LOCATION TO SITE IS 0.85 MILE +/-




PHOTO TAKEN FROM CURTISS ROAD, LOOKING SOUTHWEST DISTANCE FROM THE PHOTOGRAPH LOCATION TO SITE IS 0.85 MILE +/-

Veri on wireless

VHB




PHOTO TAKEN FROM PROSPECT STREET ADJACENT TO HOUSE #529, LOOKING SOUTHEAST DISTANCE FROM THE PHOTOGRAPH LOCATION TO SITE IS 0.35 MILE +/-






PHOTO TAKEN FROM PROSPECT STREET ADJACENT TO HOUSE #529, LOOKING SOUTHEAST DISTANCE FROM THE PHOTOGRAPH LOCATION TO SITE IS 0.35 MILE +/-





PHOTO TAKEN FROM PROSPECT STREET AT HOST PROPERTY, LOOKING SOUTHEAST

DISTANCE FROM THE PHOTOGRAPH LOCATION TO SITE IS 0.14 MILE +/-





PHOTO TAKEN FROM PROSPECT STREET AT HOST PROPERTY, LOOKING SOUTHEAST

DISTANCE FROM THE PHOTOGRAPH LOCATION TO SITE IS 0.14 MILE +/-





PHOTO TAKEN FROM GREEN ROAD WEST OF PROSPECT STREET, LOOKING NORTHEAST DISTANCE FROM THE PHOTOGRAPH LOCATION TO SITE IS 0.16 MILE +/-

veri on wireless



PHOTO TAKEN FROM GREEN ROAD WEST OF PROSPECT STREET, LOOKING NORTHEAST DISTANCE FROM THE PHOTOGRAPH LOCATION TO SITE IS 0.16 MILE +/-

veri on wireless



PHOTO TAKEN FROM PROSPECT STREET SOUTH OF GREEN ROAD, LOOKING NORTH

DISTANCE FROM THE PHOTOGRAPH LOCATION TO SITE IS 0.20 MILE +/-





PHOTO TAKEN FROM PROSPECT STREET SOUTH OF GREEN ROAD, LOOKING NORTH

DISTANCE FROM THE PHOTOGRAPH LOCATION TO SITE IS 0.20 MILE +/-

