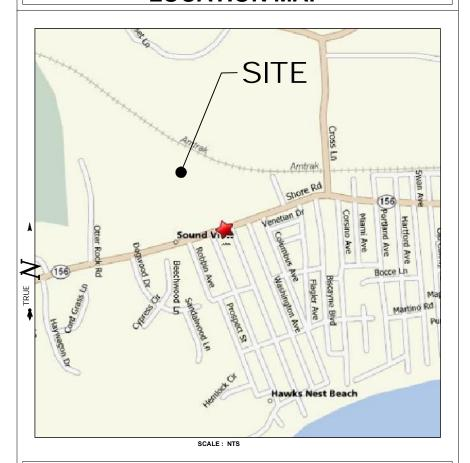
LOCATION MAP



USGS TOPOGRAPHIC MAP



-T- - Mobile -

35 GRIFFIN ROAD BLOOMFIELD, CT 06002 OFFICE: (860)-692-7100 FAX: (860)-692-7159

DRAWING INDEX

T-1 TITLE SHEET & INDEX

A-1 ABUTTERS MAP

SP-1 SITE PLAN

SP-2 COMPOUND PLAN AND TOWER ELEVATION

AE-1 AERIAL MAP

*SITE INFORMATION: -SITE NAME:.. SOUTH SHORE LANDING -SITE ID NUMBER:. 232 SHORE ROAD OLD LYMF, CT 06371


-MAP: -BLOCK:. -ZONE: 41° 17' 30.18" N -LATITUDE: -LONGITUDE 30'± AMSL -FI EVATION: DESIGNATION: ZONE 'C' 5.00 Ac

-ACREAGE

THIS DOCUMENT IS THE CREATION, DESIGN, PROPERTY AND COPYRIGHTED WORK OF OMNIPOINT COMMUNICATIONS, INC. ANY DUPLICATION OR USE WITHOUT EXPRESS WRITTEN CONSENT IS STRICTLY PROHIBITED. DUPLICATION AND USE BY GOVERNMENT AGENCIES FOR THE PURPOSES OF CONDUCTING THEIR LAWFULLY AUTHORIZED REGULATORY AND ADMINISTRATIVE FUNCTIONS IS SPECIFICALLY ALLOWED

ALL-POINTS TECHNOLOGY CORPORATION, P.C

> 3 SADDLEBROOK DRIVE **KILLINGWORTH, CT. 06419** PHONE: (860)-663-1697 FAX: (860)-663-0935 www.allpointstech.com



CONTACT PERSONNEL

OMNIPOINT COMMUNICATIONS, INC. A WHOLLY OWNED SUBSIDIARY OF T-MOBILE, USA 35 GRIFFIN ROAD, BLOOMFIELD, CT 06002

SOUTH SHORE LANDING SELF STORAGE GARY SMITH 232 SHORE ROAD OLD LYME, CT 06371

T-MOBILE PROJECT MANAGER:

JOHN LUISI (860) 680-9104

T-MOBILE PROJECT ATTORNEY:

JULIE D. KOHLER, ESQ. COHEN AND WOLF P.C. BRIDGEPORT, CT 06604 203-337-4157

POWER PROVIDER:

CL&P (860) 447-5804 JOE GROUS - CASE# 1299961

TELCO PROVIDER: AT&T: (800)-727-8368

CALL BEFORE YOU DIG: (800) 922-4455

GOVERNING CODEs:

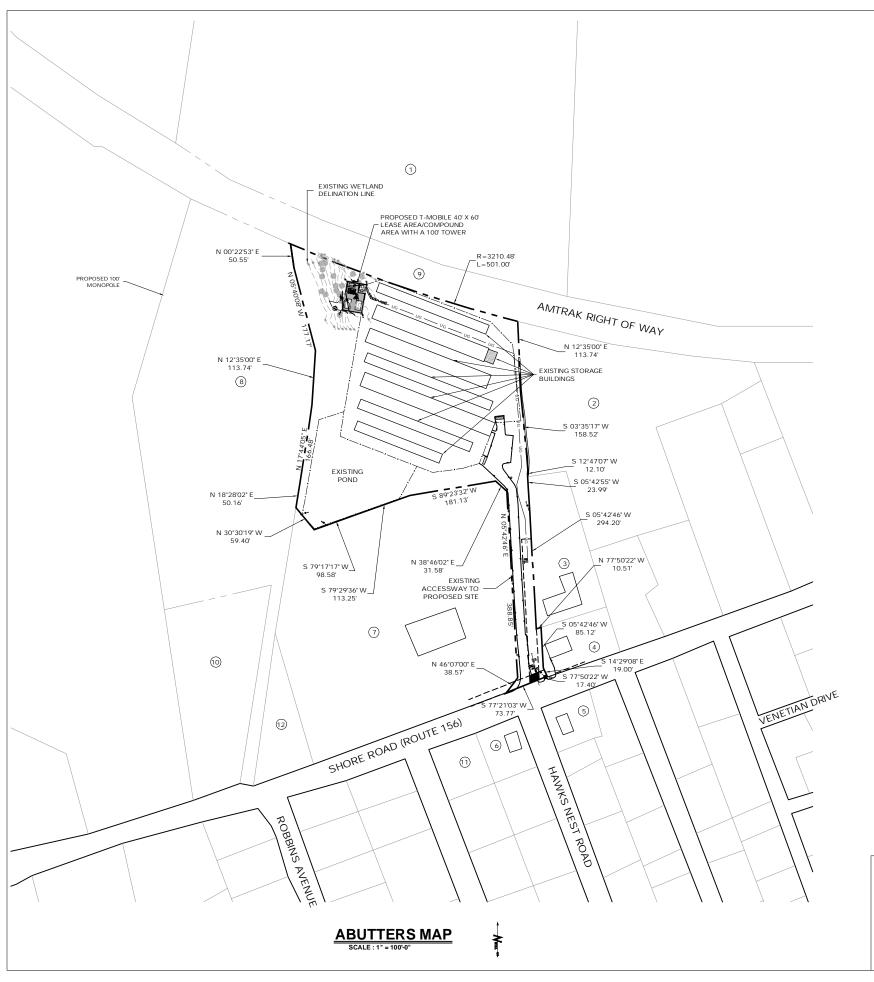
2005 CONNECTICUT BUILDING CODE (2003 IBC BASIS) NATIONAL ELECTRIC CODE EIA/TIA 222F

SITE INFORMATION

CTNL803 SOUTH SHORE LANDING 232 SHORE ROAD **OLD LYME, CT 06371-2086**

PERMITTING DOCUMENTS

SOUTH SHORE LANDING 232 SHORE ROAD OLD LYME, CT 06371-2086	TITLE SHEET AND INDEX	
DESIGN TYPE:	APT FILING NUMBER: CT-255T-330	
RAW LAND	APT DRAWING NUMBER: CTNL803 A-1.DWG	
	DRAWN BY: RCB	SCALE: AS NOTED
	CHECKED BY: SMC	DATE: 05/21/09
REVISIONS:	SHEET NUMBER:	STITUTE CONNECTION
REV.0: 05/21/09: FOR REVIEW: SMC		
REV.1: 05/26/09: FINAL		EX ON THE
REV.2: 07/27/09: FOR CSC: SMC		190000
REV.3:	∤ T-1 ∣	No.19728
REV.4:		SOMAL ENGINE
		The state of the s



ABUTTERS

SUBJECT PARCEL MAP 8, LOT 36-2 232 SHORE ROAD

GARY D. SMITH P.O. BOX 833 OLD LYME, CT 06371 ACRES = 5.0

ABUTTERS


14 CROSS LANE, OLD LYME
TOWN OF OLD LYME
MAILING: 52 LYME STREET
OLD LYME, CT 06371

MAP 8, LOT 37

1 MAP 8, LOT 42B AND MAP 9, LOT 2

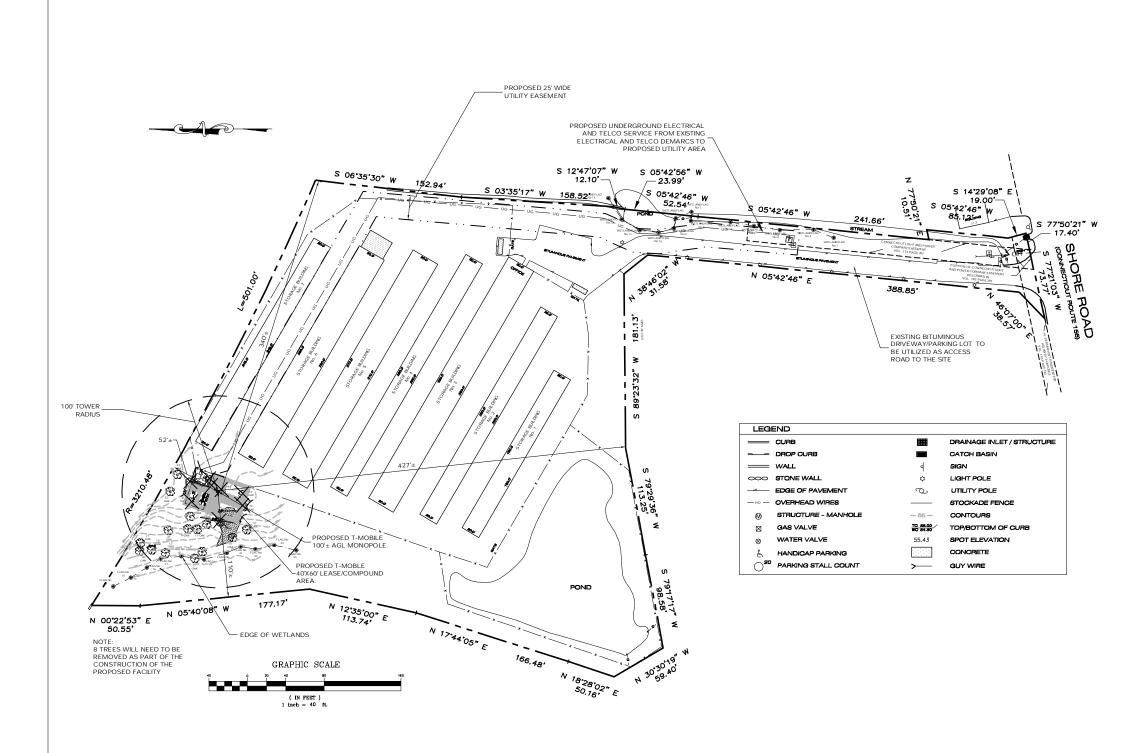
- 2 MAP 8, LOT 37 240-1 SHORE ROAD, OLD LYME RICHARD M. BATTALINO MAILING: P.O. BOX 487 SOUTH LYME, CT 06376
- 3 MAP 82, LOT 2 236-1 SHORE ROAD, OLD LYME DONALD GALE & SHARON K. GALE MAILING: P.O. BOX 37 SALEM, NY 10590
- 4 MAP 82, LOT 1 236 SHORE ROAD, OLD LYME ROGER CRAMPTON MAILING: 170 BOSTON POST ROAD SUITE 122 MADISON, CT 06443
- MAP 82, LOT 23
 2 HAWKS NEST ROAD, OLD LYME
 11. MAP 82, LOT 33
 JOANNE SIPALA
 MAILING: P.O. BOX 4115
 OLD LYME, CT 06371
 MAILING: 104 KIRK
- 6 MAP 82, LOT 32 1 HAWKS NEST ROAD, OLD LYME MICHELE M. JOHNSON MAILING: 1 HAWKS NEST ROAD OLD LYME, CT 06371

- MAP 8, LOT 36-1 230 SHORE ROAD, OLD LYME CAPITAL HOLDING OF CT, INC. MAILING: 230 SHORE ROAD OLD LYME, CT 06371
- 8 MAP 8, LOT 34 226 SHORE ROAD, OLD LYME GARVIN FAMILY CORP., INC. MAILING: 11 STONEWOOD DRIVE OLD LYME, CT 06371
- 9 NO MAP OR LOT REFERENCES (RAILROAD)
 NATIONAL RAILROAD PASSENGER CORP.
 ADJACENT TO THE SUBJECT PARCEL
 MAILING: 711 3RD AVENUE
 NEW YORK, NY 10017
 ADDITIONAL MAILING: 400 NORTH CAPITAL
 STREET, N W
 WASHINGTON, DC, 20001
- 10. MAP 8, LOT 33 224 SHORE ROAD, OLD LYME PETER J. LODI, SR. MAILING: 146 OLD COLCHESTER ROAD SALEM, CT 06420
- 11. MAP 82, LOT 33
 2 CENTER BEACH AVENUE, OLD LYME
 JEFFREY BEADLE
 MAILING: 104 KIRKLAND STREET
 DEEP RIVER, CT 06417
- 12. MAP 8, LOT 35 228 SHORE ROAD, OLD LYME CASEY CONRAD MAILING: 228 SHORE ROAD OLD LYME, CT 06371





THIS DOCUMENT IS THE CREATION, DESIGN, PROPERTY AND COPYRIGHTED WORK OF OMNIPOINT COMMUNICATIONS, INC. ANY DUPLICATION OR USE WITHOUT EXPRESS WRITTEN CONSENT IS STRICTLY PROHIBITED. DUPLICATION AND USE BY GOVERNMENT AGENCIES FOR THE PURPOSES OF CONDUCTING THEIR LAWFULLY AUTHORIZED REGULATORY AND ADMINISTRATIVE



NOTES

1. THIS MAP AND SURVEY HAVE BEEN PREPARED PURSUANT TO THE REGULATIONS OF CONNECTICUT STATE AGENCIES SECTIONS 20-300b-1 THROUGH 20-300b-20 AND THE 'STANDARDS FOR SURVEYS AND MAPS IN THE STATE OF CONNECTICUT," AS ADOPTED BY THE CONNECTICUT ASSOCIATION OF LAND SURVEYORS, INC. ON SEPTEMBER 26, 1996.

THE TYPE OF SURVEY PERFORMED AND THE MAPPED FEATURES DEPICTED HEREON ARE IN ACCORDANCE WITH THE REQUIREMENTS OF A PROPERTY SURVEY.

BOUNDARY DETERMINATION CATEGORY: DEPENDENT RESURVEY OF LOT 2 AS DEPICTED ON REFERENCE MAP

HORIZONTAL ACCURACY CLASS: A-2.

- VERTICAL ACCURACY CLASS: T-2. ELEVATIONS REFER TO NATIONAL GEODETIC VERTICAL DATUM 1929. POGRAPHIC INFORMATION IS DEPICTED ONLY FOR A PORTION OF THE PROPERTY
- 3. TOTAL LOT AREA = ±218,503 SQUARE FEET OR 5.016 ACRES.
- 4. ALL MONUMENTATION FOUND OR SET ON THE SUBJECT PREMISES IS DEPICTED HEREON.
- 5. NORTH REFERS TO REFERENCE MAP'A'.

6. REFERENCE MAPS:

(A) 'RECORD SUBDIVISION PLAN, SOUTH SHORE LANDING, 230 SHORE ROAD, OLD LYME, CT 06371 FOR GARY D. SMITH, 'PREPARED BY GARY D. SMITH, SCALE 1'=40', DATED 09-05-2000 AND LAST REVISED 10-18-2000, AND ON FILE WITH THE OLD LYME TOWN CLERK.

(B) 'LAND TO BE CONVEYED TO KENNETH GELBAND, RAYMOND A MELLUZZO & GARY D. SMITH, SHORE RD., OLD LYME, CONN., 'PREPARED BY RICHARD W. GATES, SCALE 1'=40', DATED 2/26/85.

(C) 'CONNECTICUT STATE HIGHWAY DEPARTMENT RICHT OF WAY MAP, TOWN OF OLD LYME, SHORE ROAD FROM MILE CREEK EASTERLY TO THE SOUTH LYME STATION, ROUTE NO. 156,' SHEET 10' 4, SCALE 1'=40', LAST REVISED 2/27/1959.

(D) 'MAP SHOWING EASEMENT AREA TO BE GRANTED TO CONNECTICUT LIGHT AND POWER COMPANY ACROSS THE PROPERTY OF GARY D. SMITH & KENNETH S. GELBAND,' SCALE 1'=40', DATED 7/10/1987, PREPARED BY RICHARD W. GATES.

PREPARED BY RICHARD W. GATES.
(E) "SITE PLAN MODIFICATION, SOUTH SHORE LANDING, 230 SHORE ROAD, OLD LYME CONNECTICUT," SCALE 1*=40', DATED 8/5/2000 AND LAST REVISED 10/18/2000

7. PARCEL OWNER OF RECORD: GARY D. SMITH

P.O. BOX 833 OLD LYME, CT 06371

8. THE PROPERTY IS TOGETHER WITH: TWO EASEMENTS RECORDED IN VOLUME 270 AT PAGE 499: EASEMENT NO. 5 IS DEPICTED HEREON, EASEMENT NO. 6 IS NOT PLOTTABLE.

THE PROPERTY IS SUBJECT TO:

9. THE PROPERTY IS SUBJECT TO:
(A) AN EASEMENT IN FAVOR OF THE CONNECTICUT LIGHT AND POWER COMPANY RECORDED IN VOLUME 174
AT PAGE 307, AS SUBORDINATED TO AN EASEMENT IN FAVOR OF THE STATE OF CONNECTICUT RECORDED IN
VOLUME 195 AT PAGE 740, WHICH SUBORDINATION AGREEMENT WAS RECORDED IN VOLUME 185 AT PAGE
245 OF THE OLD LYME LAND RECORDS. EASEMENTS ARE DEPICTED HEREON.
(B) DECLARATION OF CROSS EASEMENTS RECORDED IN VOLUME 270 AT PAGE 499 OF THE OLD LYME LAND
RECORDS: EASEMENTS ARE NOT PLOTTABLE.
(C) EMERGENCY ACCESS EASEMENT RECORDED IN VOLUME 270 AT PAGE 502 OF THE OLD LYME LAND
RECORDS:

THIS DOCUMENT IS THE CREATION, DESIGN PROPERTY AND COPYRIGHTED WORK OF OMNIPOINT COMMUNICATIONS, INC. ANY DUPLICATION OR USE WITHOUT EXPRESS WRITTEN CONSENT IS STRICTLY PROHIBITED.
DUPLICATION AND USE BY GOVERNMENT

AGENCIES FOR THE PURPOSES OF CONDUCTING THEIR LAWFULLY AUTHORIZED REGULATORY AND ADMINISTRATIVE FUNCTIONS IS SPECIFICALLY ALLOWED.

T-MOBILE SITE NUMBER: CTNL803 APT FILING NUMBER
CT-255T-330

T • • Mobile • 35 GRIFFIN ROAD **BLOOMFIELD, CT 06002** OFFICE: (860)-692-7100

ALL-POINTS TECHNOLOGY CORPORATION, P.C., 3 SADDLEBROOK DRIVE KILLINGWORTH, CT 06419 PHONE: (860)-663-1697

PERMITTING DOCUMENTS SOUTH SHORE LANDING 232 SHORE ROAD OLD LYME, CT 06371-2086

DESIGN TYPE: APT FILING NUMBER: CT-255T-330

APT DRAWING NUMBER: CTNL803 **RAW LAND** DRAWN BY: RCB CHECKED BY: SMC

REVISIONS: REV.0: 05/21/09: FOR REVIEW: SMC REV.1: 05/26/09: FINAL REV.2: 07/27/09: FOR CSC: SMC

REV.3: REV.4:

SHEET NUMBER



SITE PLAN

