Prepared by: Christine Kauffman After recording return to: Debra DiBetta SBA Network Services, Inc. 5900 Broken Sound Parkway, NW. 3rd Floor Boca Raton, FL 33487 Ph: 1-800-487-7483 ext. 9461

ORIGINAL

MEMORANDUM OF OPTION AND LAND LEASE

| THIS MEMORANDUM OF OPTION AND LAND LEASE (herein "Memorandum") is made this day of Apri\ 10 ANGER husband and wife, having an address of 60 Lavander Road, Barkhamsted, Connecticut 06063 |
|---|
| 1 day or April 2009, by and between Richard S. Landell And Daken S. |
| military incoming and intollicating an against of an aminimal fraction and aminimal commentary appear |
| (herein "Lessor") and SBA TOWERS II LLC, a Florida limited liability company, having a principal office |
| located at 5900 Broken Sound Parkway N. W., Boca Raton, FL 33487-2797 (herein "Lessee"). |
| |
| WHEREAS, Lessor and Lessee entered into that certain Option and Land Lease dated |
| April 17 , 2009 whereby, Lessor granted to Lessee an Option to lease the land described |
| in Exhibit "A" attached hereto and made a part hereof. All terms used but not defined herein shall have |
| the meaning ascribed to them in the Option and Land Lease. |
| the meaning ascribed to them in the Obtion and Land Lease. |
| WHEREAS, Lessor and Lessee desire to enter into this Memorandum to give notice of |
| |
| said Option and Land Lease and all of its terms, covenants and conditions to the same extent as if the |
| same were fully set forth herein. |
| NOW THERETORE 6. and in anniholding of the same of One Dallay (\$4.00) and all an |
| NOW. THEREFORE, for and in consideration of the sum of One Dollar (\$1.00) and other |

- NOW, THEREFORE, for and in consideration of the sum of One Dollar (\$1.00) and other good and valuable consideration including the option, the rents reserved and the covenants and conditions more particularly set forth in the Option and Land Lease, Lessor and Lessee do hereby covenant, promise and agree as follows:
- 1. The Option and Land Lease provides in part that Lessor grants to Lessee an exclusive and irrevocable Option to lease approximately 4,900 (70' x 70') square feet at a certain site ("Site") located at 44 Gavitt Road, City of Barkhamsted, County of Litchfield, State of Connecticut 06063, Property Parcel ID 00061500 within the property of or under the control of Lessor which is legally described in Exhibit "A" attached hereto and made a part hereof. The Initial Option Period expires one (1) year from date of execution and may be extended for two (2) additional periods of one (1) year each.
- 2. In the event Lessee exercises the Option, Lessee shall lease the Site from Lessor, together with all easements for ingress, egress and utilities as more particularly described in the Option and Land Lease, all upon the terms and conditions more particularly set forth in the Option and Land Lease for a term of five (5) years, which term is subject to ten (10) additional five (5) year extension periods.

Site Name: Barkhamsted, CT Site No.: CT11709-S

SBA II))

1

- 3. The sole purpose of this instrument is to give notice of said Option and Land Lease and all its terms, covenants and conditions to the same extent as if the same were fully set forth herein. The Option and Land Lease contains certain other rights and obligations in favor of Lessor and Lessee which are more fully set forth therein.
- 4. Right of First Refusal. If at any time during the initial term or renewal term of this Lease, Lessor receives a bona fide written offer from a third person (the "Offer") to sell, assign, convey, lease or otherwise transfer or create any interest in the Leased Space and/or Premises, or any portion thereof, which Lessor desires to accept, Lessor shall first give Lessee written notice (including a copy of the proposed contract) of such Offer prior to becoming obligated under such Offer, with such notice giving Lessee the right to purchase the Leased Space for a pro-rate price based on the size that the Leased Space is to the portion of the Premises described in the Offer. Lessee shall have a period of fifteen (15) business days after receipt of Lessor's notice and terms to accept the Offer or exercise Lessee's right to purchase the Leased Space and exercise this right of first refusal by notifying Lessor in writing. If Lessee has not accepted the Offer or exercised its right to purchase the Leased Space in writing to Lessor within such fifteen (15) business day period, the Offer will be deemed rejected. In addition to the above, Lessor shall not, at any time during the initial term or renewal term of the Lease, grant any interest in any portion of the Leased Space or any portion of the Premises (other than the conveyance of fee simple title to the entire Premises) to any third party without the prior written consent of Lessee, in Lessee's sole and absolute discretion.
- 5. The conditions, covenants and agreements contained in this instrument shall be binding upon and inure to the benefit of the parties hereto, their respective heirs, executors, administrators, successors and assigns for the term of the Option and Land Lease and any extensions thereof. All covenants and agreements of this Option and Land Lease shall run with the land described in <u>Exhibit "A"</u>.

Site Name: Barkhamsted, CT Site No.: CT11709-S IN WITNESS WHEREOF, the parties have executed this Memorandum as of the day and year first above written

LESSOR: RICHARD J. LANGER

| Parulale Gant By: Dihallekyl |
|--|
| Print: Richard / Kanger Title: Owner Date: 4 - 16 - 05 |
| Print Name |
| All hu |
| Rothary L. Worda Print Name |
| |
| STATE OF Connecticut).ss: NewHartford |
| COUNTY OF <u>Litchfild</u>).ss: DewHartford |
| I HEREBY CERTIFY that on this day, before me, an officer duly authorized in the State aforesaid and in the County aforesaid, to take acknowledgments, personally appeared RICHARD J. LANGER, to me known to be the person described in and who executed the foregoing instrument and who acknowledged before me that he executed the same in the capacity aforestated. |
| WITNESS my hand and official seal in the County and State last aforesaid the 16th day of April 2009. |
| Sign Name: |
| Print Name: Norman E. Rogers, Jr. NOTARY PUBLIC |
| Notary Public State of Connecticut My Commission Expires 5/31/2014 |
| My Commission expires on: |
| |

Site Name: Barkhamsted, CT Site No.: CT11709-S

WITNESSES:

| WITNESSES: | LESSOR: KAREN J. LANGER |
|--|--|
| Ormel a Garrel | By: AUCH JUNG Print: Karen J. Langer |
| Print Name | Title: Owner 16 . 89 |
| Dethal | |
| Frint Name Londa | |
| | |
| STATE OF <u>Connecticut</u> }.ss: New COUNTY OF <u>Litch field</u> | Hartford |
| aforesaid and in the County aforesaid, to take a LANGER, to me known to be the person described who acknowledged before me that she executed the | · · · · · · · · · · · · · · · · · · · |
| WITNESS my hand and official seal in the April 2009. | County and State last aforesaid the <u>rbih</u> day of |
| Sign Name: | |
| Print Name: Notary Public NOTARY PUB State of Connec | |
| My Commission expires on:My Commission Expires | ; 5/31/2014 |

Site Name: Barkhamsted, CT Site No.: CT11709-S

My Commission expires on: _

SBA III)

| · | |
|---|--|
| WITNESSES: | LESSEE: SBA TOWERS II LLC, A FLORIDA LIMITED: LIABILITY COMPANY |
| Frint Name Print Name Print Name | By: Print: Alyssa Houlihan Its: Director of Leasing Date: HITIO9 (CORPORATE SEAL) |
| STATE OF FLORIDA } .ss: COUNTY OF PALM BEACH } I HEREBY CERTIFY that on this day, aforesaid and in the County aforesaid, to take as HOULIHAN, AS DIRECTOR OF LEASING OF SBA TO COMPANY, to me known to be the person described in the county aforesaid. | OWERS II LLC, A FLORIDA LIMITED LIABILITY |
| who acknowledged before me that she executed the sai | me in the capacity aforestated. |
| WITNESS my hand and official seal in the Co | ounty and State last aforesaid the 17th day of |
| Sign Name: Windy Carrick | |
| Print Name: Werdy Carried Notary Public | |
| My Commission Expires: 11/20/09 | |
| Commissi | ly Carrick on # DD495151 NOV. 30, 2009 |

Site Name: Barkhamsted, CT Site No.: CT11709-S

SBA III)

EXHIBIT "A"

Legal Description

The Leased Space shall consist of 4,900 (70' x 70') square feet ground space along with easement rights for access to the Leased Space by vehicle or foot from the nearest public way and for the installation of utility wires, poles, cables, conduits and pipes on the Premises in the approximate locations as depicted below:

All of his tight, title and interest in and to a certain piece or parcel of find containing 36 series, more or less, amount on the northerly take of Route 219 in the said Town of Burklannited, and bounded.

SOUTHERLY:

1,000 feet, more or less, by the northerly line of sold State Highway Route

No. 219.

EASTERLY:

by land now or farmerly of Bernice Osliup (formerly of Judson LeGeys), land

formerly of John C. Hankin, partly by each;

NORTHERLY:

by land now or fermenty of Dermice Castup (fermenty of Judson LeCeyt); and

WESTERLY:

by land or John and Phyllis A. Whitnists, by land now or formerly of the

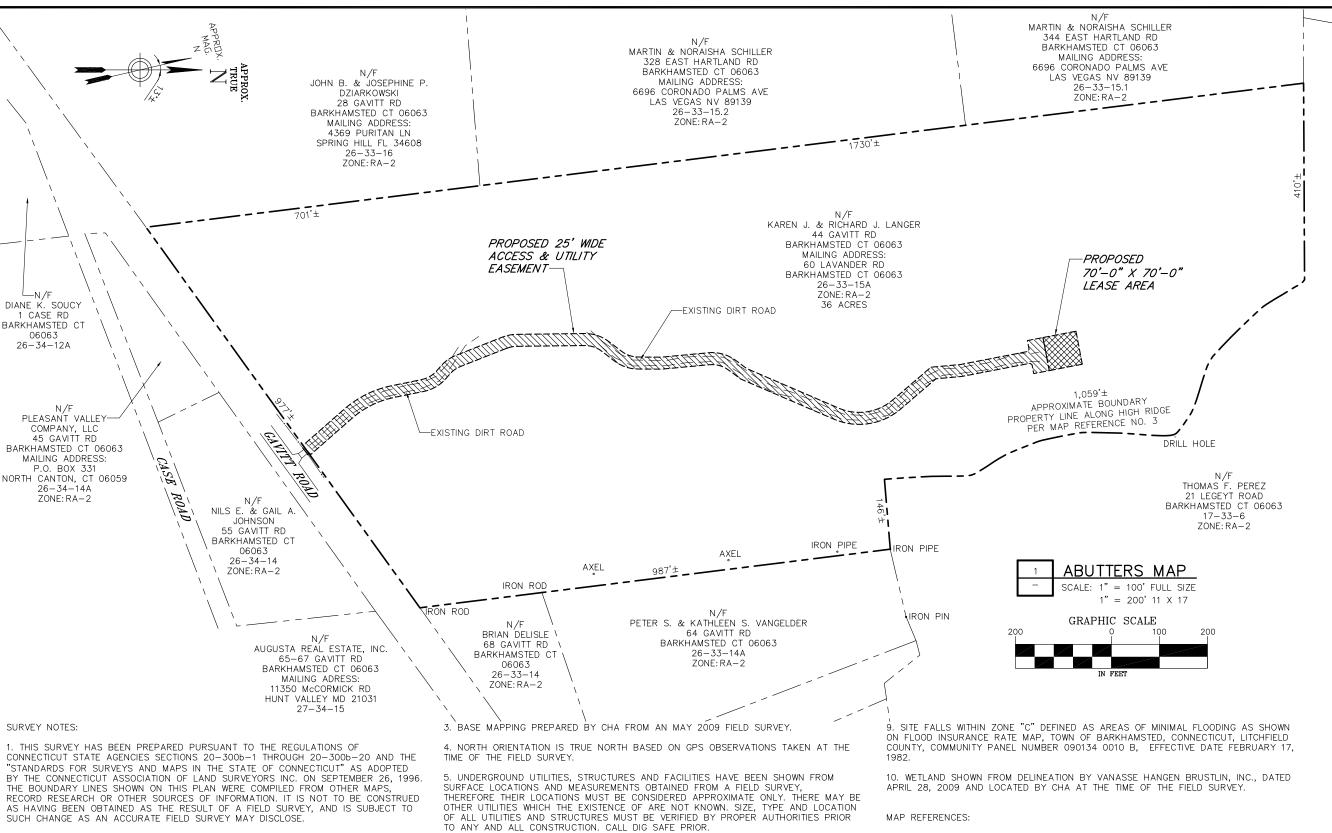
Northesier Corporation, parily by each.

(Lessor and Lessee agree that a leased area legal description and access and utility easement can be substituted with a survey as soon as it becomes available.)

Site Name: Barkhamsted, CT Site No.: CT11709-S

SBA (I)))

| AT _//-55 O'CLOCK _AM RECORDED IN BARKHAMSTED LAND RECORDS VOL/45PAGE227 | , |
|--|---|
| Holly P Krouse asst TOWN CLERK 35- | |



TYPE OF SURVEY: COMPILATION PLAN

BOUNDARY DETERMINATION CATEGORY: NONE

CLASS OF ACCURACY: HORIZONTAL CLASS A-2
VERTICAL CLASS V-2
TOPOGRAPHIC CLASS T-2

2. PROPERTY LINE SHOWN HEREON ARE FROM RECORD MAPPING, DEEDS PLOTS AND TAX MAPS AS OVERLAID ON ANY MONUMENTATION OR OTHER EVIDENCE THAT MAY HAVE BEEN LOCATED DURING THE TOPOGRAPHIC SURVEY. A PROPERTY SURVEY WAS NOT PERFORMED BY CHA AND AS A RESULT THE PROPERTY LINES SHOWN ARE APPROXIMATE AND DO NOT PRESENT A PROPERTY/BOUNDARY OPINION.

- 6. SUBJECT TO ANY STATEMENT OF FACTS THAT AN UP-TO-DATE ABSTRACT OF TITLE WOULD DISCLOSE.
- 7. SUBJECT TO ALL RIGHTS, EASEMENTS, COVENANTS OR RESTRICTIONS OF RECORD.
- 8. LATITUDE/LONGITUDE/ELEVATIONS WERE OBTAINED BY GPS OBSERVATIONS TAKEN AT THE TIME OF THE FIELD SURVEY. LATITUDE/LONGITUDE ARE REFERENCED TO NAD83 CONNECTICUT ZONE. COORDINATES SHOWN, IF ANY, ARE EXPRESSED IN U.S. SURVEY FEET. ELEVATIONS ARE REFERENCED TO NAVD88 REFERENCED TO NGS BENCHMARK K55 (LX2021). TOP OF STRUCTURE HEIGHT AS SHOWN, IF ANY, DETERMINED BY VERTICAL ANGLE OR BY ACTUAL LOCATION.

INFORMATION SHOWN BASED ON FAA 2C CERTIFICATION ACCURACY LEVEL DEFINED AS; HORIZONTAL: ±50 FEET / 15 METERS
VERTICAL: ±20 FEET / 6 METERS

- 1. MAP ENTITLED "PROPERTY OF THOMAS F. & MARCELLA J. PEREZ, 7 LEGEYT ROAD, BARKHAMSTED, CONN" AS PREPARED BY PATRICK TOSCANO, SURVEYOR, DATED AUGUST 10, 1988 AND LAST REVISED JANUARY 5, 1998.
- 2. MAP ENTITLED "RESURVEY & PERIMETER SURVEY PREPARED FOR THOMAS F. & MARCELLA J. PEREZ" AS PREPARED BY CLIFFORD A. WASHBURN JR. AND DATED JUNE 2007.
- 3. MAP ENTITLED "338 EAST HARTLAND ROAD SUBDIVISION (RTE 179) BARKHAMSTED-CONNECTICUT" AS PREPARED BY DICARA LAND SURVEYING SERVICES AND DATED OCTOBER 2005 LAST REVISED 7-14-06 AND FILED IN THE TOWN CLERK OF BARKHAMSTED AS MAP #748.
- 4. TOWN OF BARKHAMSTED ACCESSORS MAP NUMBER 26.



SBA TOWERS, INC. 5900 BROKEN SOUND PARKWAY BOCA RATON, FL 33487-2797 OFFICE: (561) 226-9523 FAX: (561) 226-3572

Drawing Copyright @ 2009



CHA PROJECT NO: 15363 - 1043 - 1601

| П | _ | | | |
|---------|-----|-----------|---------------|---------------|
| | NO. | SUBMITTAL | | |
| | | 05/15/09 | ISSUED FOR CS | C CERTIFICATE |
| | 0 | BY: PAL | CHK: PAL | APP'D: JPS |
| 09/04/0 | | 09/04/09 | REVISED PER C | OMMENTS |
| 1 1 | Ľ | BY: PAL | CHK: PAL | APP'D: JPS |
| | | | | |
| | | | | |
| | l | | | |
| | | | | |
| | | | | |
| | | | | |

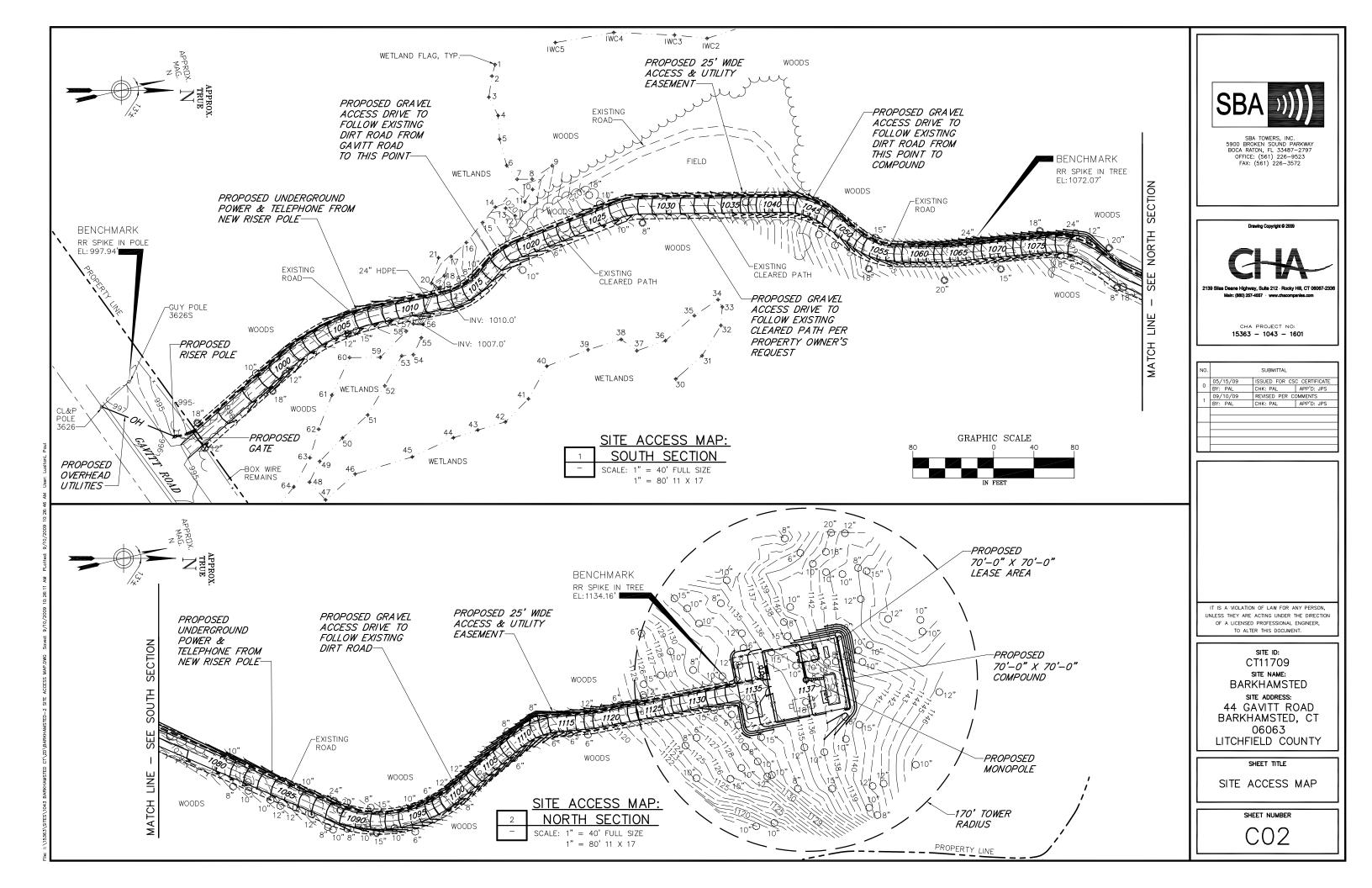
IT IS A VIOLATION OF LAW FOR ANY PERSON, UNLESS THEY ARE ACTING UNDER THE DIRECTION OF A LICENSED PROFESSIONAL ENGINEER, TO ALTER THIS DOCUMENT.

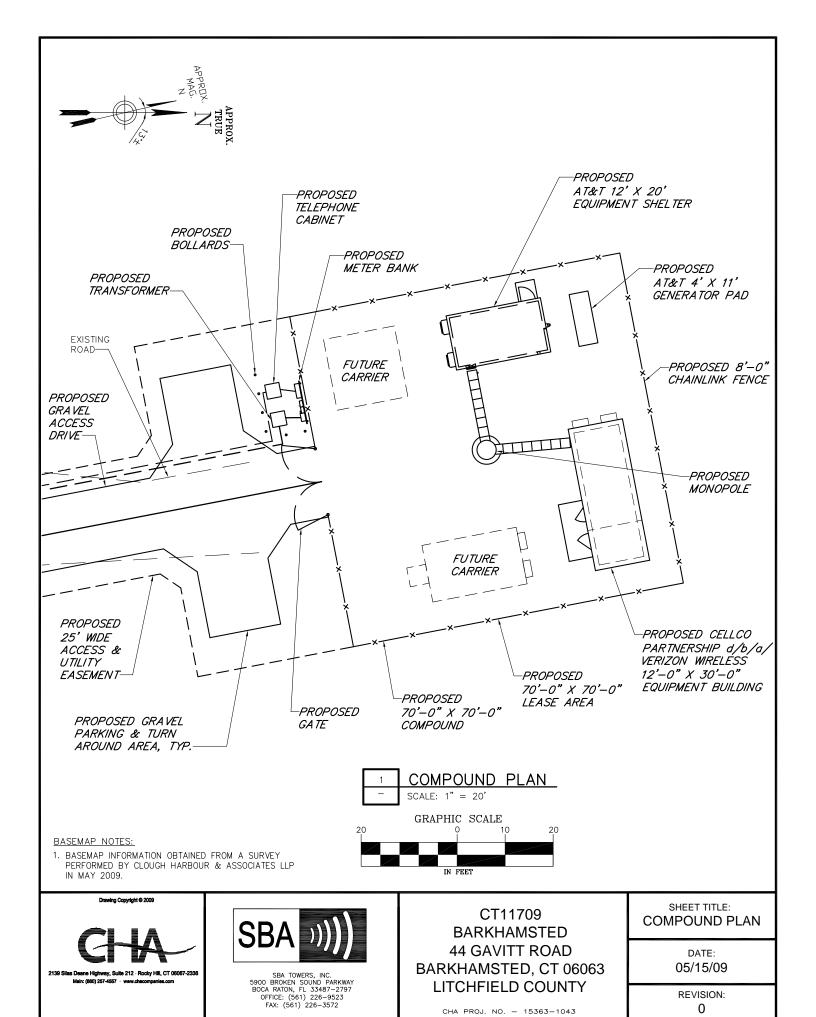
SITE ID:
CT11709
SITE NAME:
BARKHAMSTED
SITE ADDRESS:
44 GAVITT ROAD
BARKHAMSTED, CT
06063
LITCHFIELD COUNTY

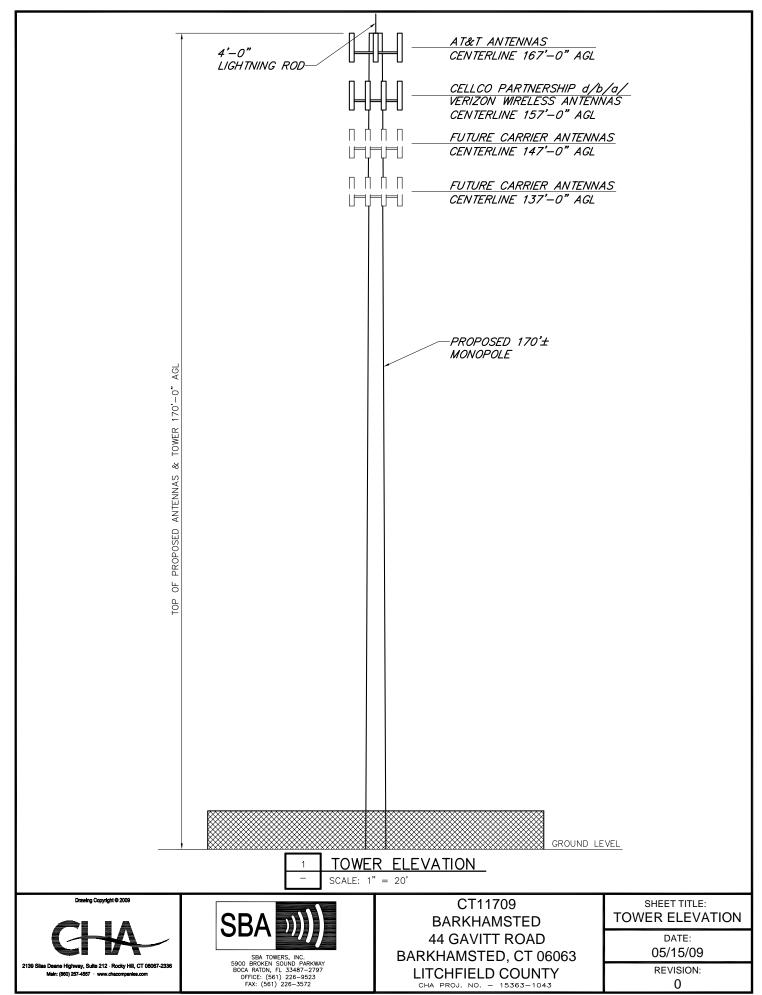
SHEET TITLE
ABUTTERS
MAP

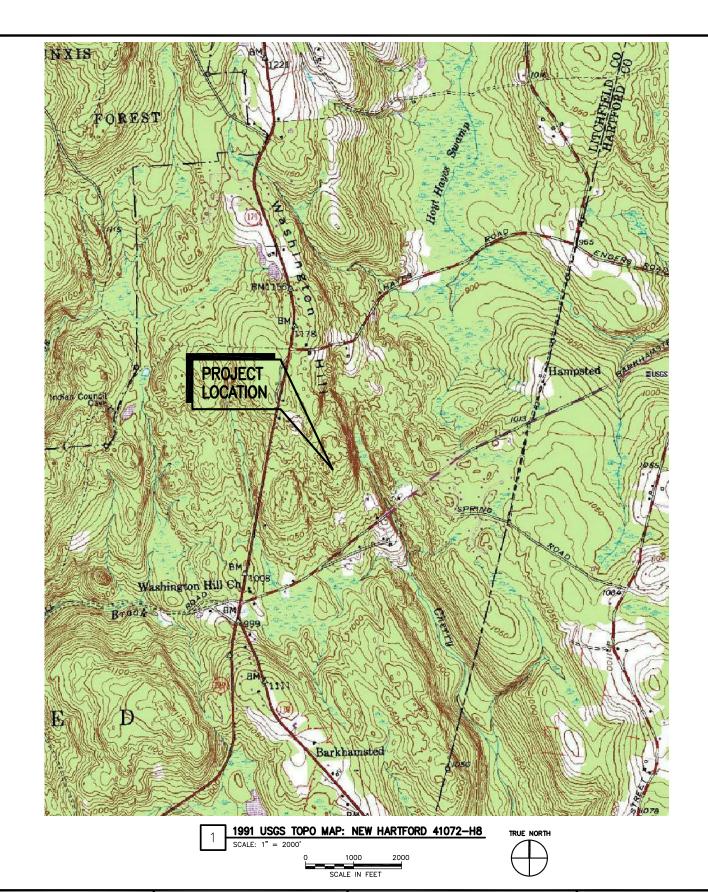
SHEET NUMBER

C01













00 BROKEN SOUND PARKWAY CA RATON, FL 33487-2797 OFFICE: (561) 226-9523 FAX: (561) 226-3572

CT11709 **BARKHAMSTED** 44 GAVITT ROAD BARKHAMSTED, CT 06063 LITCHFIELD COUNTY


CHA PROJ. NO. - 15363-1043

SHEET TITLE: **USGS TOPO MAP**

> DATE: 05/15/09

REVISION: 0







Drawing Copyright © 2009





SBA TOWERS, INC. 900 BROKEN SOUND PARKWAY BOCA RATON, FL 33487-2797 OFFICE: (561) 226-9523 FAX: (561) 226-3572 CT11709
BARKHAMSTED
44 GAVITT ROAD
BARKHAMSTED, CT 06063
LITCHFIELD COUNTY

CHA PROJ. NO. - 15363-1043

SHEET TITLE:
AERIAL PHOTO

DATE: 05/15/09

REVISION:



Site Number: CT11709

Site Name: BARKHAMSTED

Site Address: 44 GAVITT ROAD, BARKHAMSTED, CT 06063

Access distances:

Distance of access over new gravel driveway: 1,700' Total distance of site access: 1,700'

Distance to Nearest Wetlands:

1,033' from nearest compound corner to nearest wetland flag. 7' from nearest road edge to nearest wetland flag.

Distance to Property Lines:

300' to the northern property boundary 1,400' to the southern property boundary 491' to the western property boundary 174' to the eastern property boundary

Residence Information:

There is one residences within 1,000' feet of the tower. The closest residence is 940' to the SE and is owned by Peter and Kathleen Van Gelder and is located at 64 Gavitt Road.

Tree Removal Count:

See tree letter.

Distance to Nearest Town (Must notify town if less than 2,500'):

The nearest town to the proposed tower is Granby. The town boundary is 3,800' to the East.



June 2, 2009

SBA Towers, Inc. 5900 Broken Sound Parkway, NW Boca Raton, FL 33487-2797

RE: **Tree Inventory**

Site: Barkhamsted 44 Gavitt Road

Barkhamsted, CT 06063 CHA # 15363-1043-1601

A site survey was completed at the subject site in May of 2009. A requirement of the survey involved determining the location of all trees within the topographic survey area with a diameter at breast height of 6" or larger. As can be seen on the site access map, there are twenty-five (25) trees with a diameter of 6" or larger within the area of the proposed access road and compound which need to be removed for construction of the facility. The quantity and size of trees being removed is summarized in the below table:

| Tree Diameter | Number of Trees to be Removed |
|---------------|-------------------------------|
| 6" | 3 |
| 8" | 5 |
| 10" | 9 |
| 12" | 4 |
| 15" | 1 |
| 18" | 1 |
| 20" | 2 |
| TOTAL | 25 |

If you have any questions, comments or need further information, please do not hesitate to contact our office.

Very truly yours,

CLOUGH HARBOUR & ASSOCIATES LLP

Paul Lustani

Paul Lusitani **Project Engineer**

I:\15363\Sites\1043 Barkhamsted CT\ZD\BARKHAMSTED-10 TREE INVENTORY.doc

| Application Guideline | Location in Application |
|---|---|
| (A) An Executive Summary on the first page | I.B. Executive Summary, pages 2-3 |
| of the application with the address, proposed | 271 0 |
| height, and type of tower being proposed. A | |
| map show in the location of the proposed site | Exhibit B, Site Plans |
| should accompany the description; | |
| (B) A brief description of the proposed facility, | I.B. Executive Summary, pages 2-3 |
| including the proposed locations and heights of | 371 & |
| each of the various proposed sites of the | V. Facility Design, pages 8-9 |
| facility, including all candidates referred to in | 7 271 3 |
| the application; | Exhibit B, Site Plans |
| (C) A statement of the purpose for which the | I.A. Authority and Purpose, page 1 |
| application is made; | IV.B Tower Sharing, page 8 |
| (D) A statement describing the statutory | I.A. Authority and Purpose, page 1 |
| authority for such application; | |
| (E) The exact legal name of each person | I.C. The Applicant, page 3 |
| seeking the authorization or relief and the | 11 71 6 |
| address or principal place of business of each | |
| such person. If any applicant is a corporation, | |
| trust, or other organized group, it shall also | |
| give the state under the laws of which it was | |
| created or organized; | |
| (F) The name, title, address, and telephone | I.C. The Applicant, page 3 |
| number of the attorney or other person to | |
| whom correspondence or communications in | |
| regard to the application are to be addressed. | |
| Notice, orders, and other papers may be served | |
| upon the person so named, and such service | |
| shall be deemed to be service upon the | |
| applicant; | |
| (G) A statement of the need for the proposed | III.A. Statement of Need, pages 4-5 |
| facility with as much specific information as is | III.C. Technological Alternatives, |
| practicable to demonstrate the need including a | page 6 |
| description of the proposed system and how | |
| the proposed facility would eliminate or | Exhibit F, Radio Frequency Coverage Plots |
| alleviate any existing deficiency or limitation; | from AT&T |
| | |
| (H) A statement of the benefits expected from | III.B. Statement of Benefits, pages 5-6 |
| the proposed facility with as much specific | |
| information as is practicable; | |
| (I) A description of the proposed facility at the | I.B. Executive Summary, pages 2-3 |
| proposed prime and alternative sites including: | III.A. Statement of Need, pages 4-5 |
| (1) Height of the tower and its associated | V. Facility Design, pages 8-9 |
| antennas including a maximum "not to exceed | VI.C. MPE Limits/Power Density |
| height" for the facility, which may be higher | Analysis, pages 11-12; Exhibit L |
| than the height proposed by | |

| Application Guideline | Location in Application |
|--|---------------------------------------|
| the Applicant; | Exhibit L, Power Density Calculations |
| (2) Access roads and utility services; | , , , , , , , , , , , , , , , , , , , |
| (3) Special design features; | Exhibit F, AT&T's Radio Frequency |
| (4) Type, size, and number of transmitters | Coverage Plots |
| and receivers, as well as the signal frequency | - |
| and conservative worst-case and estimated | Exhibit B, Site Plans |
| operational level approximation of electro | |
| magnetic radiofrequency power density levels | |
| (facility using FCC Office of Engineering and | |
| Technology Bulletin 65, August 1997) at the | |
| base of the tower base, site compound | |
| boundary where persons are likely to be | |
| exposed to maximum power densities from the | |
| facility; | |
| (5) A map showing any fixed facilities with | |
| which the proposed facility would interact; | |
| (6) The coverage signal strength, and | |
| integration of the proposed facility with any | |
| adjacent fixed facility, to be accompanied by | |
| multi-colored propagation maps of red, green | |
| and yellow (exact colors may differ depending | |
| on computer modeling used, but a legend is | |
| required to explain each color used) showing | |
| interfaces with any adjacent service areas, | |
| including a map scale and north arrows; and | |
| (7) For cellular systems, a forecast of when | |
| maximum capability would be reached for the | |
| proposed facility and for facilities that would | |
| be integrated with the proposed facility. | E 131's D. Civ. DI |
| (J) A description of the named sites, including: | Exhibit B, Site Plans |
| (1) The most recent U.S.G.S. topographic | WE III D : |
| quadrangle map (scale 1 inch = 2000 feet) | V. Facility Design, pages 8-9 |
| marked to show the site of the facility and any | |
| significant changes within a one mile radius of | |
| the site; | |
| (2) A map (scale not less than 1 inch = 200 | |
| feet) of the lot or tract on which the facility is | |
| proposed to be located showing the showing | |
| the acreage and dimensions of such site, the | |
| name and location of adjoining public roads or | |
| the nearest public road, and the names of | |
| abutting owners and the portions of their lands abutting the site; | |
| (3) A site plan (scale not less than 1 inch = | |
| 40 feet) showing the proposed facility, fall | |
| To rect, showing the proposed facility, fair | |

| Application Guideline | Location in Application |
|---|--|
| zones, existing and proposed contour | |
| elevations, 100 year flood zones, waterways, | |
| and all associated equipment and structures on | |
| the site; | |
| (4) Where relevant, a terrain profile | |
| showing the proposed facility and access road | |
| with existing and proposed grades; and | |
| (5) The most recent aerial photograph (scale | |
| 1 7 | |
| not less than 1 inch = 1000 feet) showing the | |
| proposed site, access roads, and all abutting | |
| properties. | W.E. 11, D. : 0.0 |
| (K) A statement explaining mitigation | V. Facility Design, pages 8-9 |
| measures for the proposed facility including: | MICT 1 1 1 1 1 1 |
| (1) Construction techniques designed to | III.C. Technological Alternatives, |
| specifically minimize adverse effects on | pages 7-8 (antenna requirements) |
| natural areas and sensitive areas; | |
| (2) Special design features made | Exhibit B, Site Plans (driveway design) |
| specifically to avoid or minimize adverse | |
| effects on natural areas and sensitive areas; | Exhibit I, Narrative and Map of Rejected Sites |
| (3) Establishment of vegetation proposed | |
| near residential, recreation, and scenic areas; | |
| and | |
| (4) Methods for preservation of vegetation | |
| for wildlife habitat and screening. | |
| (L) A description of the existing and planned | VII.C. Planned and Existing Land Uses, |
| land uses of the named sites and surrounding | page 16-17 |
| areas; | |
| (M) A description of the scenic, natural, | Exhibit J, Visual Resource Evaluation Report. |
| historic, and recreational characteristics of the | |
| named sites and surrounding areas including | |
| officially designated nearby hiking trails and | |
| scenic roads; | |
| (N) Sight line graphs to the named sites from | Exhibit J, Visual Resource Evaluation Report. |
| visually impacted areas such as residential | Applicants respectfully request a waiver from |
| developments, recreational areas, and historic | the sight line graphs requested in the Council's |
| sites; | guidelines given the extensive and |
| | comprehensive visual analysis, including |
| | viewshed maps and photosimulations from |
| | such visual receptors as included in Exhibit J. |
| (0) A list describing the type and height of all | Exhibit H |
| existing and proposed towers and facilities | |
| within a four mile radius within the site search | |
| area, or within any other area from which use | |
| of the proposed towers might be feasible from | |
| a location standpoint for purposes of the | |

| Application Guideline | Location in Application |
|--|---|
| application; | |
| (P) A description of efforts to share existing towers, or consolidate telecommunications antennas of public and private services onto the proposed facility including efforts to offer tower space, where feasible, at no charge for space for municipal antennas; | IV. Site Selection and Tower Sharing, pages 8-9 |
| (Q) A description of the technological | III.C. Technological Alternatives, |
| alternatives and a statement containing justification for the proposed facility; | page 6 |
| (R) A description of rejected sites with a U.S.G.S. topographic quadrangle map (scale 1 inch= 2,000 feet) marked to show the location | IV. Site Selection and Tower Sharing, pages 7-8 |
| of rejected sites; | Exhibit G, Site Selection and Rejected Sites |
| (S) A detailed description and justification for the site(s) selected, including a description of siting criteria and the narrowing process by | IV. Site Selection and Tower Sharing, pages 7-8 |
| which other possible sites were considered and eliminated, including, but not limited to, | Exhibit H, Surrounding Site Information |
| environmental effects, cost differential, coverage lost or gained, potential interference with other facilities, and signal loss due to geographical features compared to the proposed site(s); | Exhibit G, Site Selection and Rejected Sites |
| (T) A statement describing hazards to human | VI.C. MPE Limits/Power Density |
| health, if any, with such supporting data and | Analysis, pages 11-12 |
| references to regulatory standards; | Exhibit L, Power Density Analysis |
| | Bulk Filing |
| (U) A statement of estimated costs for site acquisition, construction, and equipment for a facility at the various proposed sites of the facility, including all candidates referred to in the application; | IX.A. Overall Estimated Cost, page 16 |
| (V) A schedule showing the proposed program of site acquisition, construction, completion, operation and relocation or removal of existing facilities for the named sites; | IX.B . Overall Scheduling, page 16 |
| (W) A statement indicating that, weather permitting, the applicant will raise a balloon with a diameter of at least three feet, at the sites of the various proposed sites of the facility, including all candidates referred to in the application, on the day of the Council's first hearing session on the application or at a time | VI.A. Visual Assessment, pages 9-11 |

| Application Guideline | Location in Application |
|--|---|
| otherwise specified by the Council. For the | |
| convenience of the public, this event shall be | |
| publicly noticed at least 30 days prior to the | |
| hearing on the application as scheduled by the | |
| Council; and | |
| (X) Such information as any department or | VI.B., page 11 |
| agency of the state exercising environmental | VI.C., pages 11-12 |
| controls may, by regulation, require including: | VI.D., page 12 |
| 1. A listing of any federal, State, regional, | VII., pages 13-14 |
| district, and municipal agencies, including but | VIII., pages 14-15 |
| not limited to the Federal Aviation | |
| Administration; Federal Communications | Exhibit K |
| Commission; State Historic Preservation | Exhibit L |
| Officer; State Department of Environmental | Exhibit N |
| Protection; and local conservation, inland | |
| wetland, and planning and zoning commissions | |
| with which reviews were conducted | Bulk Filing |
| concerning the facility, including a copy of any | |
| agency position or decision with respect to the | |
| facility; and | VII. Consistency with the Town of |
| 2. The most recent conservation, inland | Barkhamsted's Land Use Regulations, pages |
| wetland, zoning, and plan of development | 13-14 |
| documents of the municipality, including a | |
| description of the zoning classification of the | |
| site and surrounding areas, and a narrative | |
| summary of the consistency of the project with | |
| the Town's regulations and plans. | |
| (Y) Description of proposed site clearing for | Exhibit B |
| access road and compound including type of | |
| vegetation scheduled for removal and quantity | |
| of trees greater than six inches diameter at | |
| breast height and involvement with wetlands; | |
| (Z) Such information as the applicant may | |
| consider relevant. | |

CERTIFICATION OF SERVICE

I hereby certify that on this, the 17th of September, 2009, copies of the Application and Attachments were sent by Federal Express to the following:

BARKHAMSTED TOWN OFFICIALS

First Selectman Donald S. Stein Town of Barkhamsted, Town Hall 67 Ripley Hill Road Pleasant Valley (Barkhamsted), CT 06063-0558

Ms. Maria Mullady Office of the Town Clerk Town of Barkhamsted, Town Hall 67 Ripley Hill Road Pleasant Valley (Barkhamsted), CT 06063-0558

Ms. Kathleen D. Cook Chairperson, Conservation Commission Town of Barkhamsted, Town Hall 67 Ripley Hill Road Pleasant Valley (Barkhamsted), CT 06063-0558

Mr. John Greaser Chairman, Inland Wetlands Commission Town of Barkhamsted, Town Hall 67 Ripley Hill Road Pleasant Valley (Barkhamsted), CT 06063-0558

Ms. Christina Lavieri Chairperson, Planning and Zoning Commission Town of Barkhamsted, Town Hall 67 Ripley Hill Road Pleasant Valley (Barkhamsted), CT 06063-0558

Mr. William LeGeyt Chairman, Zoning Board of Appeals Town of Barkhamsted, Town Hall 67 Ripley Hill Road Pleasant Valley (Barkhamsted), CT 06063-0558

STATE OFFICIALS

Office of the Attorney General State of Connecticut Attorney General Richard Blumenthal 55 Elm Street Hartford, CT 06106

Senator Joseph Lieberman One Constitution Plaza, 7th Floor Hartford, CT 06103

Senator Christopher Dodd 30 Lewis St Suite 101 Hartford, CT 06103

Congressman John Larson 221 Main Street, 2nd Floor Hartford, CT 06106

State Representative Maryanne Hornish 53 Whitman Drive Granby, CT 06035

State Senator Kevin Witkos Senate Republican Office Legislative Office Building Room 3400 Hartford, CT 06106

Litchfield Hills Council of Elected Officials 42 North Street P. O. Box 187 Goshen, CT 06756

State of Connecticut Department of Environmental Protection c/o Amey Marrella, Acting Commissioner 79 Elm Street Hartford, CT 06106

Department of Public Health c/o J. Robert Galvin, Commissioner 410 Capitol Avenue, MS#13COM Hartford, CT 06106 State of Connecticut Department of Argriculture c/o F. Philip Prelli, Commissioner 165 Capitol Avenue Hartford, CT 06106

State of Connecticut Department of Public Utility Control c/o Kevin M. DelGobbo, Chairman 10 Franklin Square New Britain, CT 06051

State of Connecticut Office of Policy and Management c/o Secretary Robert L. Genuario 450 Capitol Avenue Hartford, CT 06106

State of Connecticut
Department of Economic and Community
c/o Joan McDonald, Commissioner
505 Hudson Street
Hartford, CT 06106

State of Connecticut Department of Transportation c/o Joseph F. Marie, Commissioner 2800 Berlin Turnpike Newington, CT 06131-7546

State of Connecticut Council on Environmental Quality c/o Karl J. Wagener, Executive Director 79 Elm Street Hartford, CT 06106

Connecticut Commission on Culture & Tourism State Historic Preservation Office c/o David Bahlman, Divison Director One Constitution Plaza, 2nd Floor Hartford, CT 06103

Connecticut Siting Council Ten Franklin Square New Britain, CT 06051

FEDERAL AGENCIES

Federal Communications Commission 445 12th Street, SW Washington, D.C. 20554

Federal Aviation Administration New England Regional Office 12 New England Executive Park Burlington, MA 01803

Dated September 17, 2009

By: Car ou

Attorney For SBA Towers II LLC Carrie L. Larson, Esq. clarson@pullcom.com
Pullman & Comley, LLC
90 State House Square
Hartford, CT 06103-3702
Ph. (860) 424-4312
Fax (860) 424-4370

Hartford/72517.61/CLARSON/387767v1