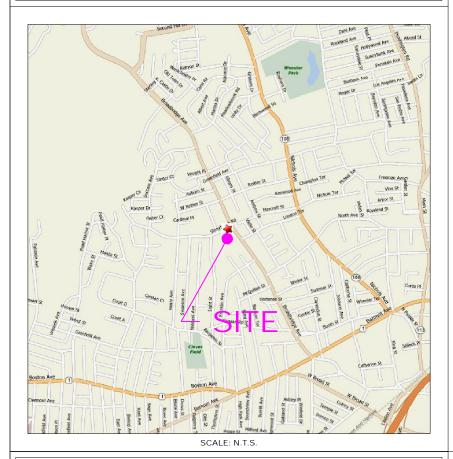
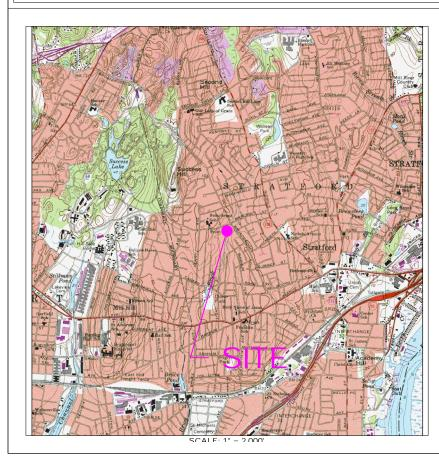
### **LOCATION MAP**



# -T- - Mobile -

35 GRIFFIN ROAD BLOOMFIELD, CT 06002 OFFICE: (860)-692-7100 FAX: (860)-692-7159

## **USGS TOPOGRAPHIC MAP**



## **DRAWING INDEX**

T-1 TITLE SHEET & INDEX

A-1 ABUTTERS MAP

SP-1 SITE PLAN

SP-2 COMPOUND PLAN & TOWER ELEVATION

AE-1 AERIAL MAP

#### 

THIS DOCUMENT IS THE CREATION, DESIGN, PROPERTY AND COPYRIGHTED WORK OF OMNIPOINT COMMUNICATIONS, INC. ANY DUPLICATION OR USE WITHOUT EXPRESS WRITTEN CONSENT IS STRICTLY PROHIBITED. DUPLICATION AND USE BY GOVERNMENT AGENCIES FOR THE PURPOSES OF CONDUCTING THEIR LAWFULLY AUTHORIZED REGULATORY AND ADMINISTRATIVE FUNCTIONS IS SPECIFICALLY ALLOWED.

## ALL-POINTS TECHNOLOGY CORPORATION, P.C. 3 SADDLEBROOK DRIVE

3 SADDLEBROOK DRIVE KILLINGWORTH, CT. 06419 PHONE: (860)-663-1697 FAX: (860)-663-0935 www.allpointstech.com

## **CONTACT PERSONNEL**

#### APPLICANT

OMNIPOINT COMMUNICATIONS, INC.

A WHOLLY OWNED SUBSIDIARY OF T-MOBILE, USA
100 FILLEY STREET BLOOMFIELD, CT 06002

#### LANDLORD

STONYBROOK MANAGEMENT LLC 251 MAIN STREET

#### T-MOBILE PROJECT MANAGER:

JOHN LUISI (860) 680-9104

#### T-MOBILE PROJECT ATTORNEY:

JULIE D. KOHLER, ESQ. COHEN AND WOLF, P.C. 1115 BROAD STREET BRIDGEPORT, CT 06604 203-337-4157

#### POWER PROVIDER:

UNITED ILLUMINATING COMPANY (800) 722-5584 BOB COLLIER/ANDY PUEBLA (203) 926-4464

#### TELCO PROVIDER:

AT&T: (800)-727-8368

#### CALL BEFORE YOU DIG:

(800) 922-4455

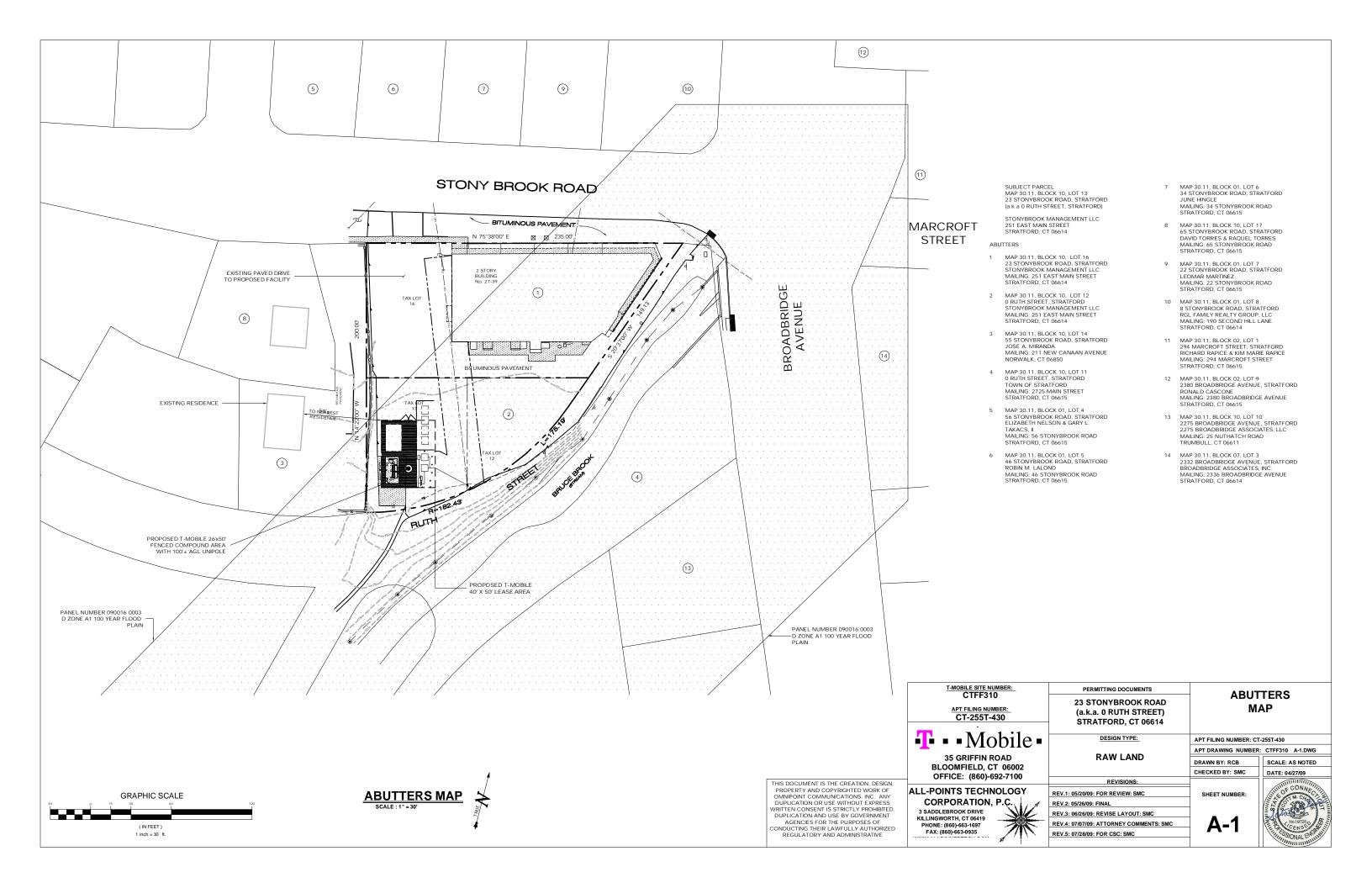
#### GOVERNING CODEs:

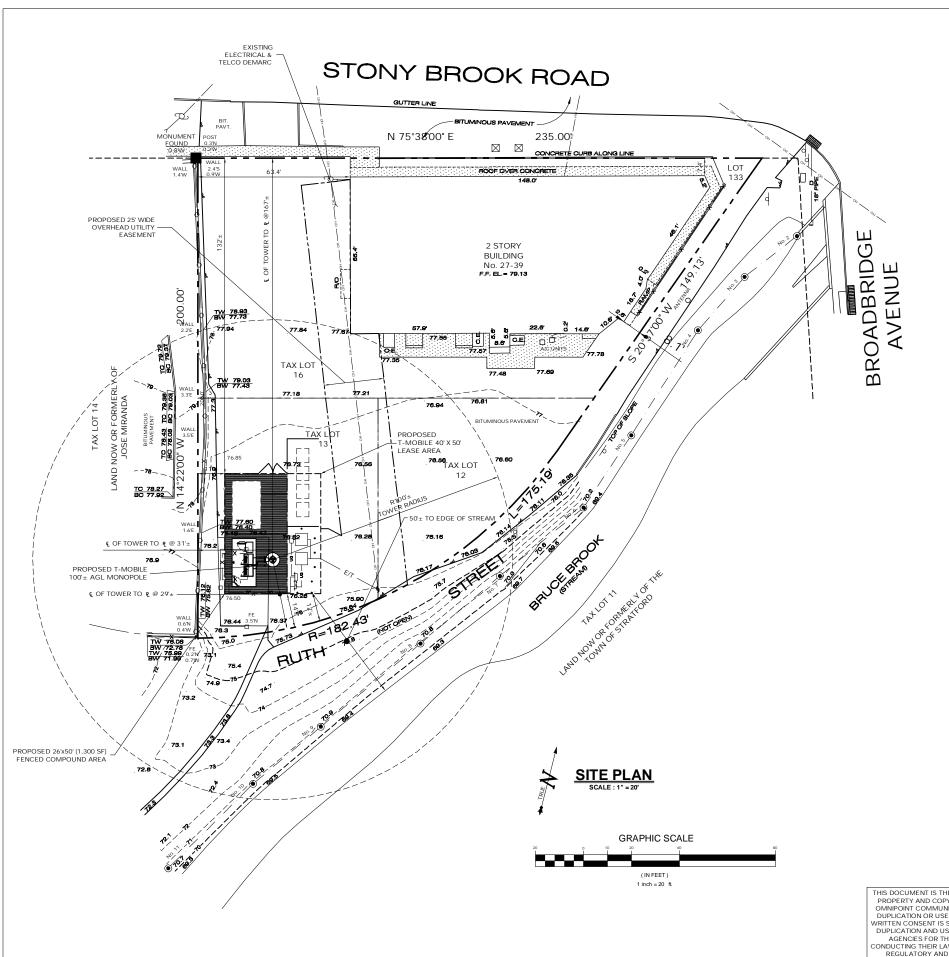
2005 CONNECTICUT BUILDING CODE (2003 IBC BASIS) NATIONAL ELECTRIC CODE EIA/TIA 222F

## SITE INFORMATION

## CTFF310 23 STONYBROOK ROAD (a.k.a. 0 RUTH STREET) STRATFORD, CT 06614

PERMITTING DOCUMENTS	TITLE SHEET AND INDEX	
23 STONYBROOK ROAD (a.k.a. 0 RUTH STREET) STRATFORD, CT 06614		
,		
DESIGN TYPE:	APT FILING NUMBER: CT-255T-430	
RAW LAND	APT DRAWING NUMBER: CTFF310 T-1.DWG	
	DRAWN BY: RCB	SCALE: AS NOTED
	CHECKED BY: SMC	DATE: 04/27/09
REVISIONS:	SHEET NUMBER:	THIRITINIAN TO
REV.1: 05/20/09: FOR REVIEW: SMC		ELLINO CONNECTION
REV.2: 05/26/09: FINAL		EXION
REV.3: 06/26/09: REVISE LAYOUT: SMC		2000
REV.4: 07/07/09: ATTORNEY COMMENTS: SMC	│ <b>T-1</b> │	No.19728
REV.5: 07/28/09: FOR CSC: SMC	I — I	ELLI SSIONAL ENGLIS





LEGEND CURB DRAINAGE INLET / STRUCTURE → □ DROP CURB CATCH BASIN OOO STONE WALL LIGHT POLE FDGE OF PAVEMENT б UTILITY POLE — но — OVERHEAD WIRES STOCKADE FENCE -- 23 ---- 65 --STRUCTURE - MANHOLE ₩ CONTOURS TO 55.00 TOP/BOTTOM OF CURB  $\boxtimes$ GAS VALVE SPOT ELEVATION WATER VALVE 55,43 CONCRETE HANDICAP PARKING PARKING STALL COUNT GUY WIRE

#### **NOTES**

THIS MAP AND SURVEY HAVE BEEN PREPARED PURSUANT TO THE REGULATIONS OF CONNECTICUT STATE AGENCIES SECTIONS 20-300b-1 THROUGH 20-300b-20 AND THE "STANDARDS FOR SURVEYS AND MAPS IN THE STATE OF CONNECTICUT," AS ADOPTED BY THE CONNECTICUT ASSOCIATION OF LAND SURVEYORS, INC. ON SEPTEMBER 26, 1996.

THE TYPE OF SURVEY PERFORMED AND THE MAPPED FEATURES DEPICTED HEREON ARE IN ACCORDANCE WITH THE REQUIREMENTS OF A PROPERTY SURVEY

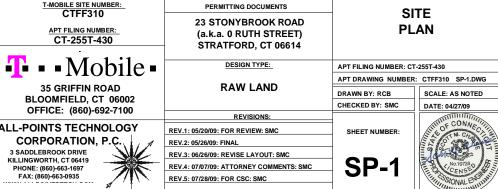
BOUNDARY DETERMINATION CATEGORY: FIRST SURVEY.

HORIZONTAL ACCURACY CLASS: A-2.

- VERTICAL ACCURACY CLASS: T-2. ELEVATIONS REFER TO NATIONAL GEODETIC VERTICAL DATUM 1929. TOPOGRAPHIC INFORMATION IS DEPICTED ONLY FOR A PORTION OF THE PROPERTY
- TOTALPARCEL AREA = 31,652 SQUARE FEET OR 0.73 ACRES. TOWN RECORDS INDICATE THAT THE PARCEL IS ASSESSED AS 3 TAX LOTS, ALL OWNED BY THE SAME
- ALL MONUMENTATION FOUND OR SET ON THE SUBJECT PREMISES IS DEPICTED HEREON.
- NORTH REFERS APPROXIMATELY TO NOTE 6B.
- 6. REFERENCE MAPS:

REFERENCE MAPS:
A) "THE MAP OF EMIL NYITRAY, STORY BROOK PARK, STRATFORD, CONNECTICUT" LAST
DATED JULY 21, 1917, 1"=50.
B) "REVISED MAP OF LOTS 22A, 122, 123, 124 125, 136, 137, 138, 139, STONY BROOK
PARK, 'STRATFORD, CONNECTICUT, FOR MARY H CHARAK, 'DATED SEPT. 2, 1997, REVISED
JAN. 19, 1998, 1"=20, PREPARED BY STEVEN BOMBERO SR., DATED JANLARY 19, 1998.
C) SUBJECT PARCEL APPEARS AS LOTS 126 THRU 133 INCL, AND LOTS 140 THRU 144 INCL. ON THE RECORD FILED MAP AND DEED VOL 2604, PAGE 277

- PARCEL OWNER OF RECOR : STONYBROOK MANAGEMENT, LLC
- THE OFFSETS OR DIMENSIONS SHOWN FROM STRUCTURES TO TH PROPERTY LINES THE OFFSETS OR DIMENSIONS SHOWN FROM STRUCTURES TO THE PROPERTY LINES ARE FOR A SPECIFIC PURPOSE AND USE; THEY ARE NOT INTENDED TO GUIDE IN THE ERECTION OF FENCES, RETAINING WALLS, POOLS, PATIOS, PLANTING AREAS, ADDITIONS TO BUILDINGS, OR ANY OTHER CONSTRUCTION.
- SUBSURFACE AND ENVIRONMENTAL CONDITIONS WERE NOT EXAMINED OR CONSIDERED AS PART OF THIS SURVEY.
- 10. WETLAND FLAGS SET BY VANASSE, HAGEN, BRUSTLIN, INC.



OFFICE: (860)-692-7100 THIS DOCUMENT IS THE CREATION, DESIGN I HIS DOCUMENT IS THE CREATION, DESIGN, PROPERTY AND COPYRIGHTED WORK OF OMNIPOINT COMMUNICATIONS, INC. ANY DUPLICATION OR USE WITHOUT EXPRESS ALL-POINTS TECHNOLOGY CORPORATION, P.C., RITTEN CONSENT IS STRICTLY PROHIBITED. 3 SADDLEBROOK DRIVE DUPLICATION AND USE BY GOVERNMENT KILLINGWORTH, CT 06419 AGENCIES FOR THE PURPOSES OF CONDUCTING THEIR LAWFULLY AUTHORIZED REGULATORY AND ADMINISTRATIVE PHONE: (860)-663-1697

T-MOBILE SITE NUMBER:

APT FILING NUMBER: CT-255T-430

35 GRIFFIN ROAD

