



SBA TOWERS II, LLC 5900 BROKEN SOUND PARKWAY BOCA RATON, FL 33487–2797 OFFICE: (561) 226–9523 FAX: (561) 226–3572

Drawing Copyright © 2009



2139 Silas Deane Highway, Suite 212 · Rocky Hill, CT 06067-2330

CHA PROJECT NO: 15363 - 1037 - 1601

NO.	SUBMITTAL		
	06/05/08	ISSUED FOR REVIEW	
0	BY: PAL	CHK: PAL	APP'D: JPS
	09/12/08	REVISED PER TOWN RESEARCH	
1	BY: PAL	CHK: PAL	APP'D: JPS
	10/23/08	REVISED ABUTTER	
2	BY: PAL	CHK: PAL	APP'D: JPS

IT IS A VIOLATION OF LAW FOR ANY PERSON, UNLESS THEY ARE ACTING UNDER THE DIRECTION OF A LICENSED PROFESSIONAL ENGINEER, TO ALTER THIS DOCUMENT.

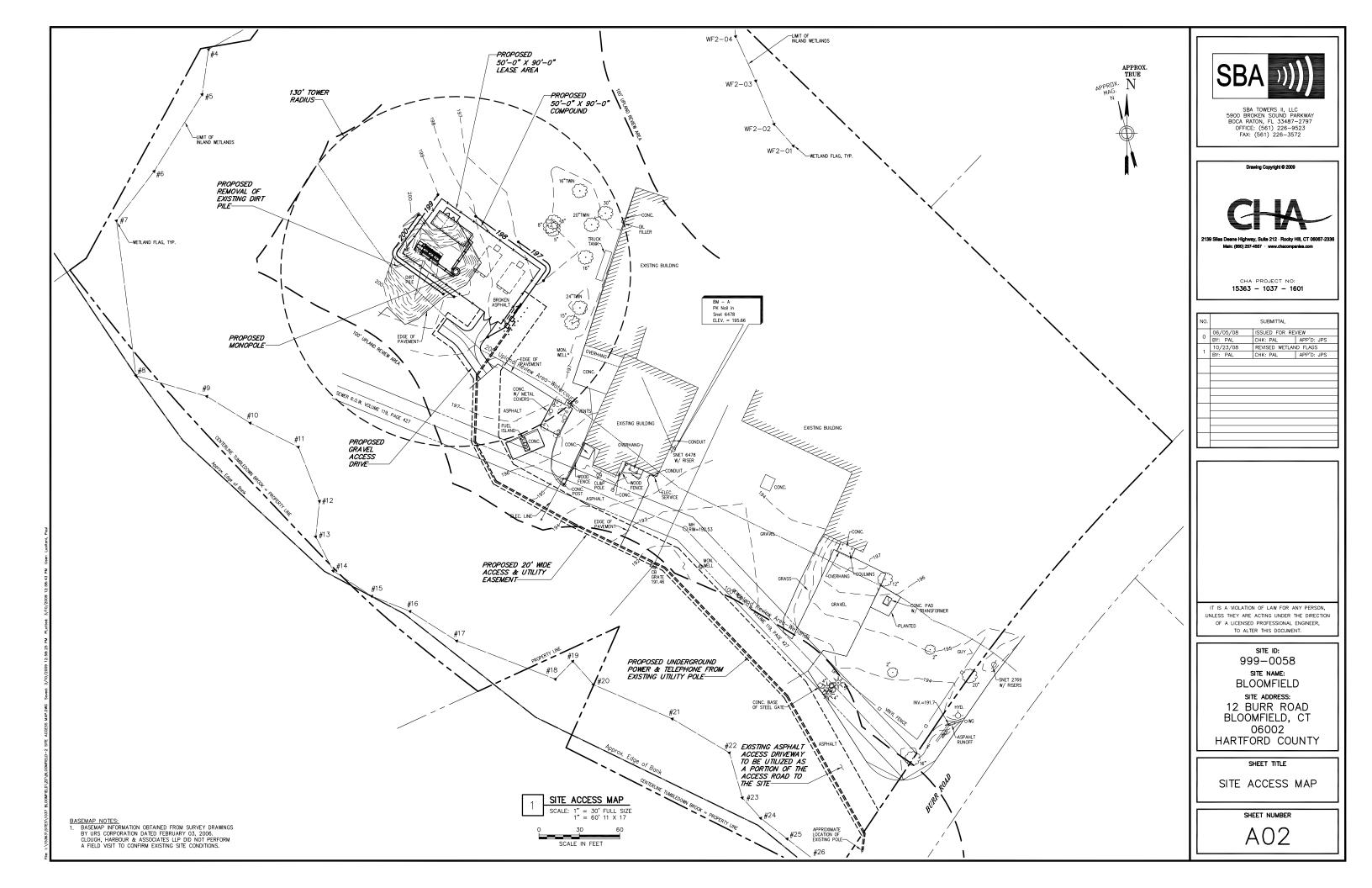
SITE ID:
999-0058
SITE NAME:
BLOOMFIELD
SITE ADDRESS:
12 BURR ROAD
BLOOMFIELD, CT
06002
HARTFORD COUNTY

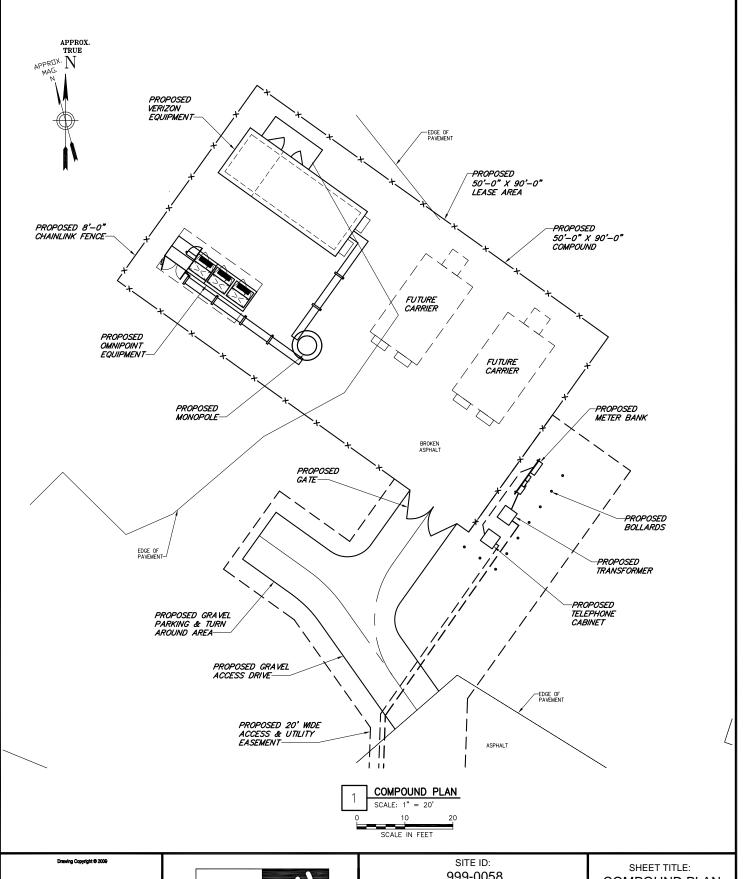
SHEET TITLE

ABUTTERS MAP

SHEET NUMBER

A01







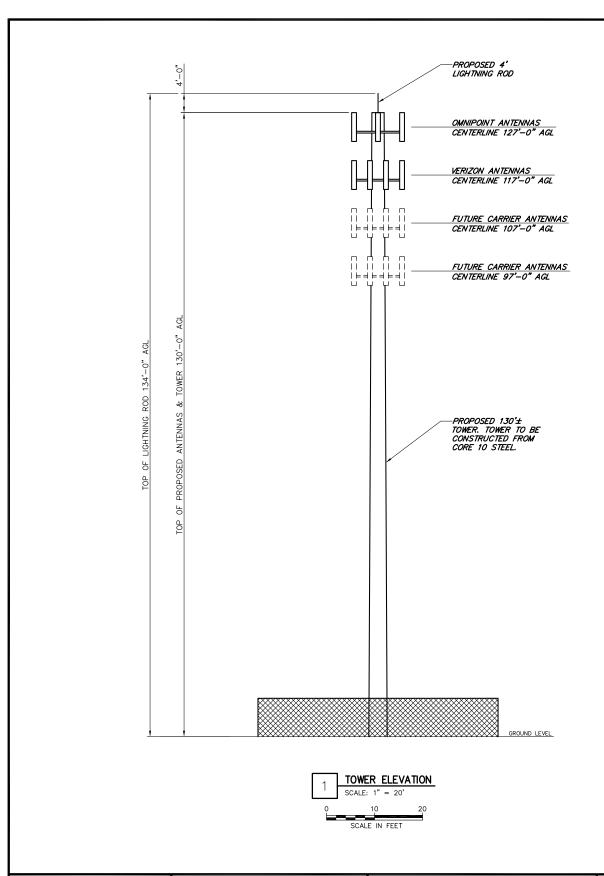
CHA PROJ. NO. - 15363-1037

SBA TOWERS II, LLC 5900 BROKEN SOUND PARKWAY BOCA RATON, FL 33487–2797 OFFICE: (561) 226–9523 FAX: (561) 226–3572

999-0058 SITE NAME: **BLOOMFIELD** SITE ADDRESS: 12 BURR ROAD BLOOMFIELD, CT 06002 HARTFORD COUNTY

COMPOUND PLAN

DATE: 06/05/08



Drawing Copyright © 2009



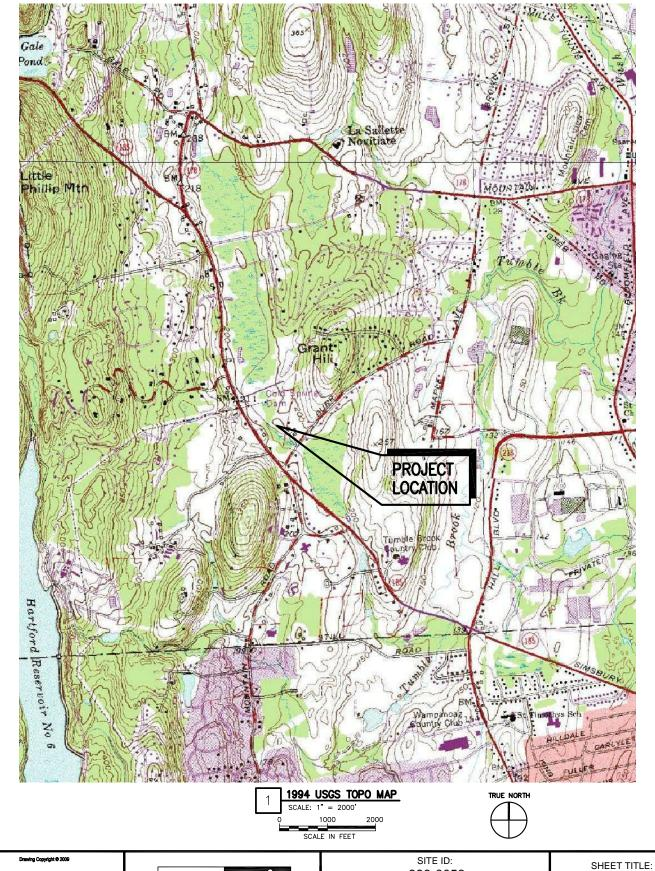
CHA PROJ. NO. - 15363-1037



SBA TOWERS II, LLC 5900 BROKEN SOUND PARKWAY BOCA RATON, FL 33487–2797 OFFICE: (561) 226–9523 FAX: (561) 226–3572 SITE ID:
999-0058
SITE NAME:
BLOOMFIELD
SITE ADDRESS:
12 BURR ROAD
BLOOMFIELD, CT 06002
HARTFORD COUNTY

SHEET TITLE:
TOWER ELEVATION

DATE: 10/23/08



GLA 9 Silas Deane Highway, Sulla 212 - Rody HIII, CT 06067-2336

CHA PROJ. NO. - 15363-1037

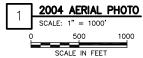
SBA TOWERS II LIC

SBA TOWERS II, LLC 5900 BROKEN SOUND PARKWAY BOCA RATON, FL 33487-2797 OFFICE: (561) 226-9523 FAX: (561) 226-3572 999-0058
SITE NAME:
BLOOMFIELD
SITE ADDRESS:
12 BURR ROAD
BLOOMFIELD, CT 06002
HARTFORD COUNTY

SHEET TITLE: USGS TOPO MAP

DATE: 06/05/08







Drawing Copyright © 200



CHA PROJ. NO. - 15363-1037



SBA TOWERS II, LLC 5900 BROKEN SOUND PARKWAY BOCA RATON, FL 33487-2797 OFFICE: (561) 226-9523 FAX: (561) 226-3572 SITE ID:
999-0058
SITE NAME:
BLOOMFIELD
SITE ADDRESS:
12 BURR ROAD
BLOOMFIELD, CT 06002
HARTFORD COUNTY

SHEET TITLE:
AERIAL PHOTO

DATE: 06/05/08



Site Number: 999-0058 Site Name: Bloomfield

Site Address: 12 Burr Road, Bloomfield, CT 06002

Access distances:

Distance of access over existing asphalt driveway: 460 Distance of access over new gravel driveway: 50 Total distance of site access: 510

Distance to Nearest Wetlands:

180' to the Southwest

Distance to Property Lines:

280' to the northern property boundary 218' to the southern property boundary 245' to the western property boundary 486' to the eastern property boundary

Residence Information:

There are 15 residences within 1,000' feet of the tower. The closest residence is 460' to the Southwest and is owned by Beverly E. Miller, 428 Simsbury Road.

Tree Removal Count:

No trees need to be removed, see attached tree letter.



June 5, 2008

SBA Towers II, LLC 5900 Broken Sound Parkway Boca Raton, FL 33487-2797 Office: (561) 226-9523 FAax (561) 226-3572

RE: **Tree Inventory** Site: Bloomfield 12 Burr Road Bloomfield, CT 06002

CHA # 15363-1037-1601

A site survey was completed at the subject site in February of 2006 by URS Corporation. A requirement of the survey involved determining the location of all trees within the topographic survey area with a diameter at breast height of 6" or larger. As can be seen on the site access map, there are no trees with a diameter of 6" or larger within the area of the proposed access road and compound. Therefore, no trees need to be removed for construction of the facility.

If you have any questions, comments or need further information, please do not hesitate to contact our office.

Very truly yours,

CLOUGH HARBOUR & ASSOCIATES LLP

Paul Lusitam:

Paul Lusitani **Project Engineer**

I:\15363\Sites\1037 Bloomfield\ZD\BLOOMFIELD-10 TREE INVENTORY.doc