

SBA (1))

SBA TOWERS, INC. 5900 BROKEN SOUND PARKWAY BOCA RATON, FL 33487–2797 OFFICE: (561) 226–9523 FAX: (561) 226–3572

Drawing Copyright © 2008 Clough Harbour & Associates LLP



CLOUGH HARBOUR & ASSOCIATES LLP

2139 Silas Deane Highway, Suite 212 · Rocky Hill, CT 060

CHA PROJECT NO: 15363 - 1040 - 1601

BY: PAL CHK: PAL APP'D: JPS	SUBMITTAL			
BY: PAL CHK: PAL APP'D: JP:	12/12/08	ISSUED FOR CO	ISSUED FOR CONSTRUCTION	
BY: PAL CHK: PAL APP'D: JPS 02/19/09 UPDATED ABUTTERS	BY: PAL	CHK: PAL	APP'D: JPS	
02/19/09 UPDATED ABUTTERS	02/05/09	MOVED COMPOU	MOVED COMPOUND	
	BY: PAL	CHK: PAL	APP'D: JPS	
BY: PAL CHK: PAL APP'D: JPS	02/19/09	UPDATED ABUTT	UPDATED ABUTTERS	
	BY: PAL	CHK: PAL	APP'D: JPS	
\neg		BY: PAL 02/05/09 BY: PAL 02/19/09	BY: PAL CHK: PAL 02/05/09 MOVED COMPOU BY: PAL CHK: PAL 02/19/09 UPDATED ABUTT	

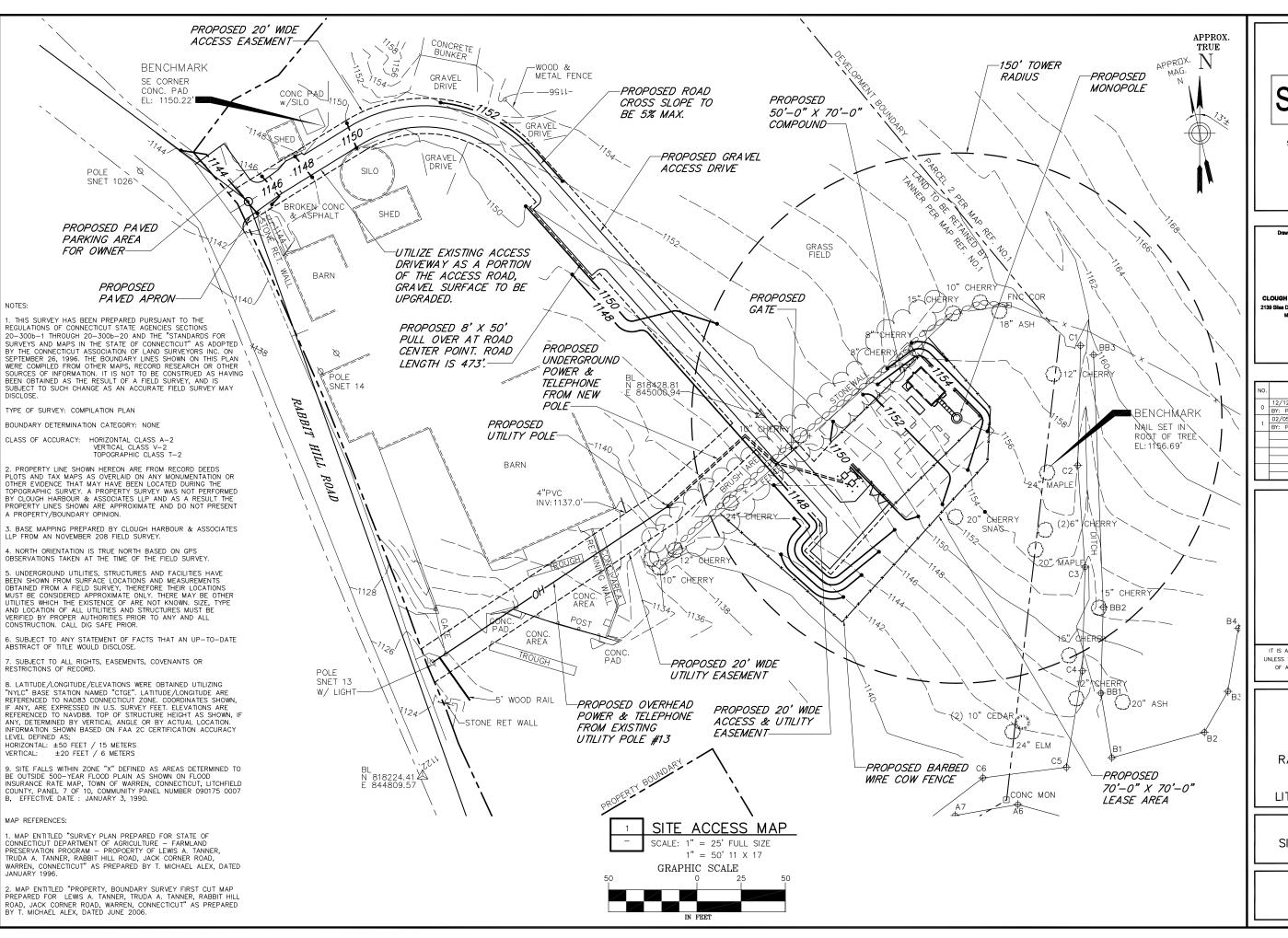
IT IS A VIOLATION OF LAW FOR ANY PERSON, UNLESS THEY ARE ACTING UNDER THE DIRECTION OF A LICENSED PROFESSIONAL ENGINEER, TO ALTER THIS DOCUMENT.

SITE ID:
CT11545—S
SITE NAME:
WARREN
SITE ADDRESS:
RABBIT HILL ROAD
WARREN, CT
06777
LITCHFIELD COUNTY

SHEET TITLE
ABUTTERS
MAP

SHEET NUMBER

C01





SBA TOWERS, INC. 5900 BROKEN SOUND PARKWAY BOCA RATON, FL 33487–2797 OFFICE: (561) 226–9523 FAX: (561) 226–3572

Drawing Copyright © 2008 Clough Harbour & Associates LLP



CLOUGH HARBOUR & ASSOCIATES LLP 2139 Silas Deane Highway, Suite 212 · Rocky Hill, CT 060

Main: (860) 257-4557 · www.cloughharbour

CHA PROJECT NO: 15363 - 1040 - 1601

0 BY: PAL CHK: PAL APP'D: JPS 1 BY: PAL CHK: PAL APP'D: JPS 1 BY: PAL CHK: PAL APP'D: JPS	NO.	SUBMITTAL			
BY: PAL CHK: PAL APP'D: JPS O2/05/09 MOVED COMPOUND	0	12/12/08	ISSUED FOR	ISSUED FOR CONSTRUCTION	
		BY: PAL	CHK: PAL	APP'D: JPS	
BY: PAL CHK: PAL APP'D: JPS		02/05/09	MOVED COMP	MOVED COMPOUND	
	1	BY: PAL	CHK: PAL	APP'D: JPS	
	_				

IT IS A VIOLATION OF LAW FOR ANY PERSON, UNLESS THEY ARE ACTING UNDER THE DIRECTION OF A LICENSED PROFESSIONAL ENGINEER, TO ALTER THIS DOCUMENT.

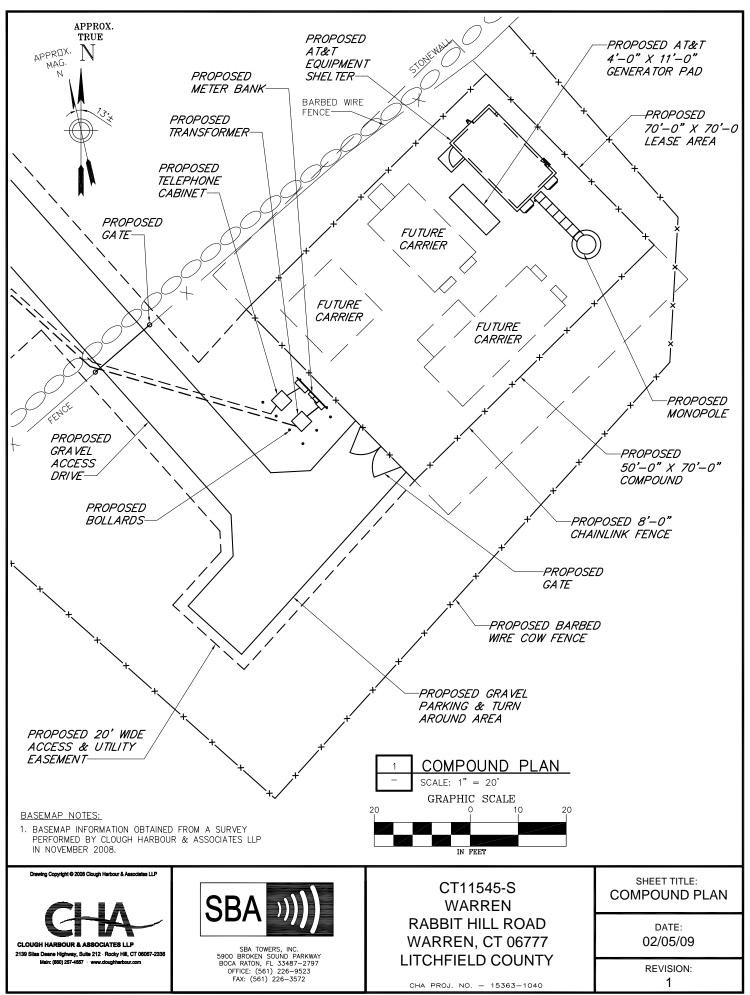
SITE ID:
CT11545—S
SITE NAME:
WARREN
SITE ADDRESS:
RABBIT HILL ROAD
WARREN, CT
06777
LITCHFIELD COUNTY


SHEET TITLE

SITE ACCESS MAP

SHEET NUMBER

C02



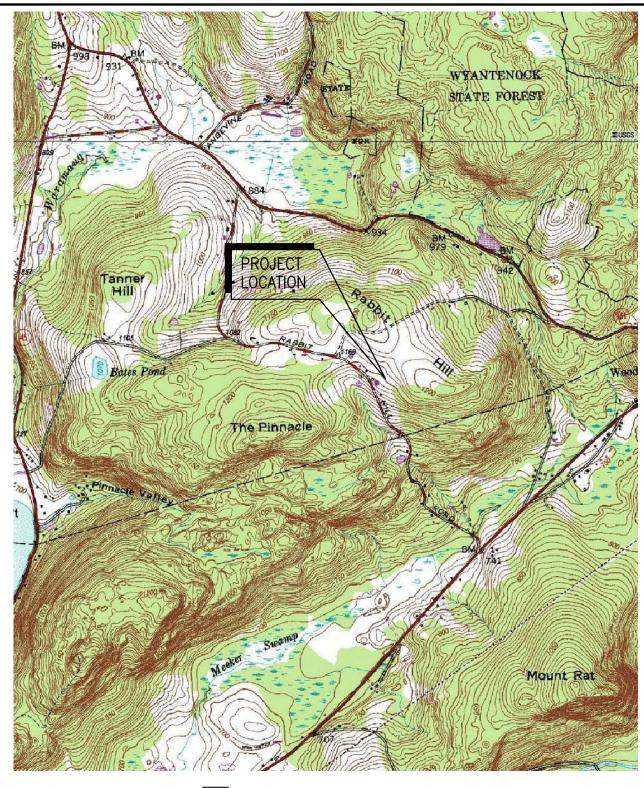


LITCHFIELD COUNTY

CHA PROJ. NO. - 15363-1040

REVISION: 1

DATE: 2/5/2009 11:43 AM FILE: 1:\15363\SITES\1040 WARREN 2\ZD\WARREN2-4 TOWER ELEVATION.DWG







Drawing Copyright © 2008 Clough Harbour & Associates LLI





SBA TOWERS, INC. 5900 BROKEN SOUND PARKWAY BOCA RATON, FL 33487–2797 OFFICE: (561) 226–9523 FAX: (561) 226–3572 CT11545-S WARREN RABBIT HILL ROAD WARREN, CT 06777 LITCHFIELD COUNTY

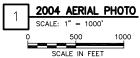
CHA PROJ. NO. - 15363-1040

SHEET TITLE: USGS TOPO MAP

DATE: 12/12/08

REVISION:







Drawing Copyright © 2008 Clough Harbour & Associates LLP





SBA TOWERS, INC. 5900 BROKEN SOUND PARKWAY BOCA RATON, FL 33487-2797 OFFICE: (561) 226-9523 FAX: (561) 226-3572 CT11545-S WARREN RABBIT HILL ROAD WARREN, CT 06777 LITCHFIELD COUNTY

CHA PROJ. NO. - 15363-1040

SHEET TITLE: AERIAL PHOTO

DATE: 12/12/08

REVISION:



Site Number: CT11545-S Site Name: WARREN

Site Address: RABBIT HILL ROAD, WARREN, CT 06777

Access distances:

Distance of access over existing asphalt driveway: 176' Distance of access over new gravel driveway: 297' Total distance of site access: 473'

Distance to Nearest Wetlands:

55' from nearest wetland to nearest compound corner. 50' from nearest wetland to nearest grading limit.

Distance to Property Lines:

1,002' to the northern property boundary 856' to the southern property boundary 329' to the western property boundary 760' to the eastern property boundary

Residence Information:

There are three residences within 1,000' feet of the tower. The closest residence is 310' to the Southwest and is owned by Josephine & Williard Jr. Vaill.

Tree Removal Count:

No trees need to be removed.



December 12, 2008

SBA Towers, Inc. 5900 Broken Sound Parkway Boca Raton, FL 33487-2797

RE: **Tree Inventory**

Site: Warren Rabbit Hill Road Warren, CT 06777 CHA # 15363-1040-1601

A site survey was completed at the subject site in November of 2008. A requirement of the survey involved determining the location of all trees within the topographic survey area with a diameter at breast height of 6" or larger. As can be seen on the site access map, no trees with a diameter of 6" or larger are within the area of the proposed access road and compound. Therefore, no trees need to be removed to construct the facility.

If you have any questions, comments or need further information, please do not hesitate to contact our office.

Very truly yours,

CLOUGH HARBOUR & ASSOCIATES LLP

Paul Lustam

Paul Lusitani **Project Engineer**

I:\15363\Sites\1040 Warren 2\ZD\WARREN2-10 TREE INVENTORY.doc