
Optasite

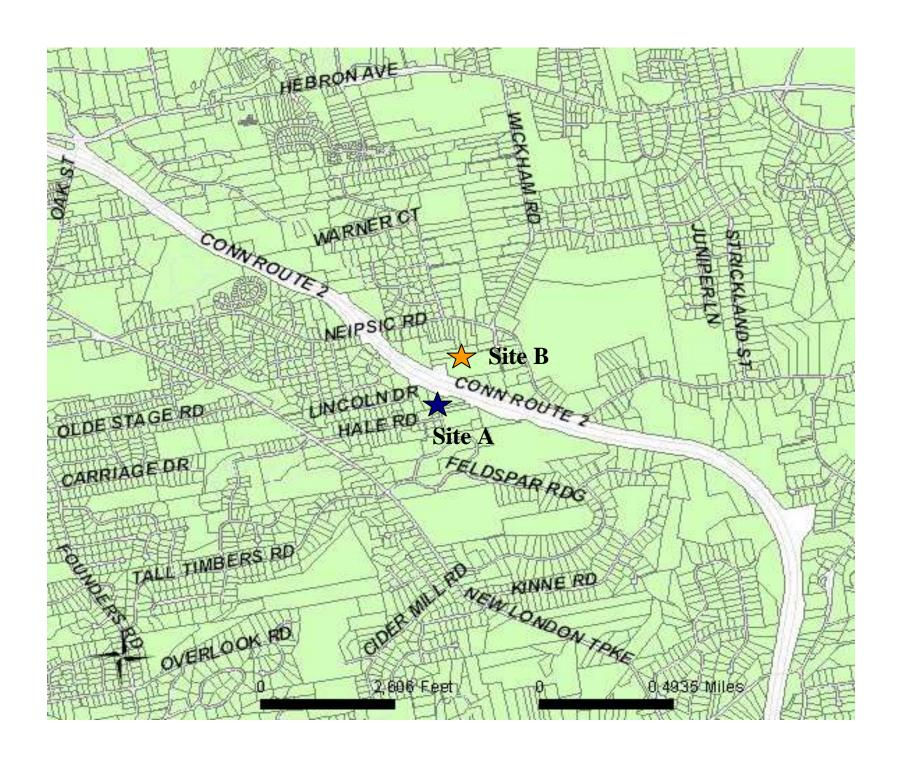
T··Mobile·

Docket No. 359

58 Montano Road / 618 Neipsic Road Glastonbury, Connecticut


Presented by:





SITE "A"

58 Montano Road Glastonbury, CT



Optasite

OPTASITE TOWERS LLC
1 RESEARCH DRIVE, SUITE 200C
WESTBOROUGH, MA 01581

Drawing Copyright © 2007 Clough Harbour & Associates LLP



CLOUGH HARBOUR & ASSOCIATES LLP
2139 Sitas Deane Highway, Suite 212 · Rocky Hill, CT 08067-2336
Main: (860) 257-4557 · www.cloughharbour.com

CHA PROJ. NO. - 15363-1024

SITE ID:

CT-999-0101

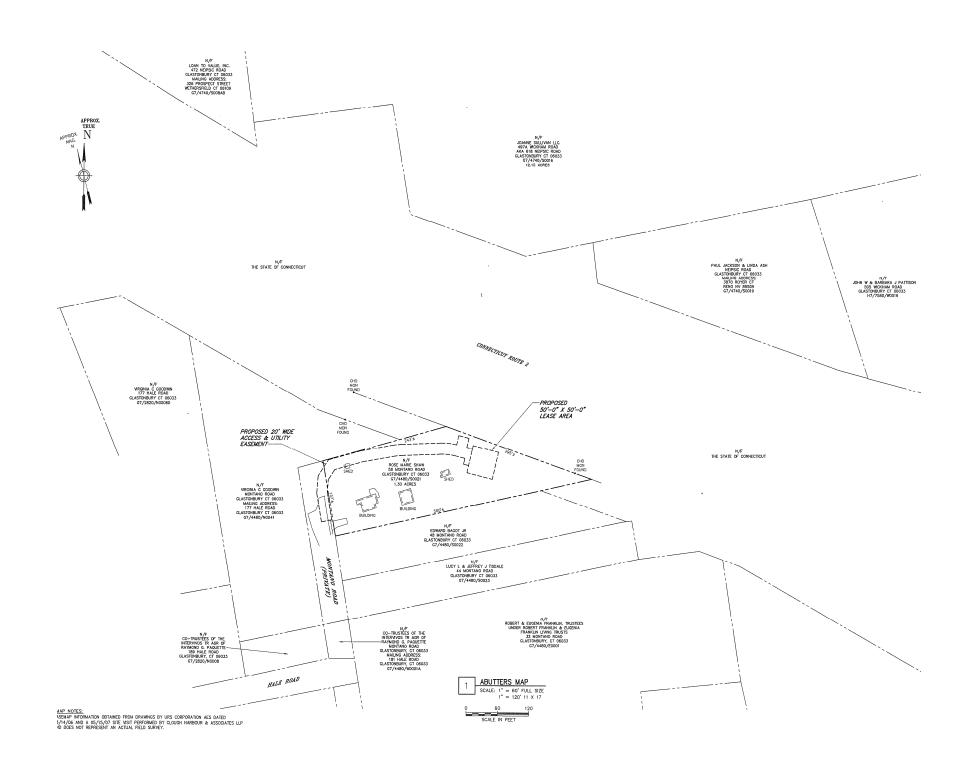
SITE NAME:

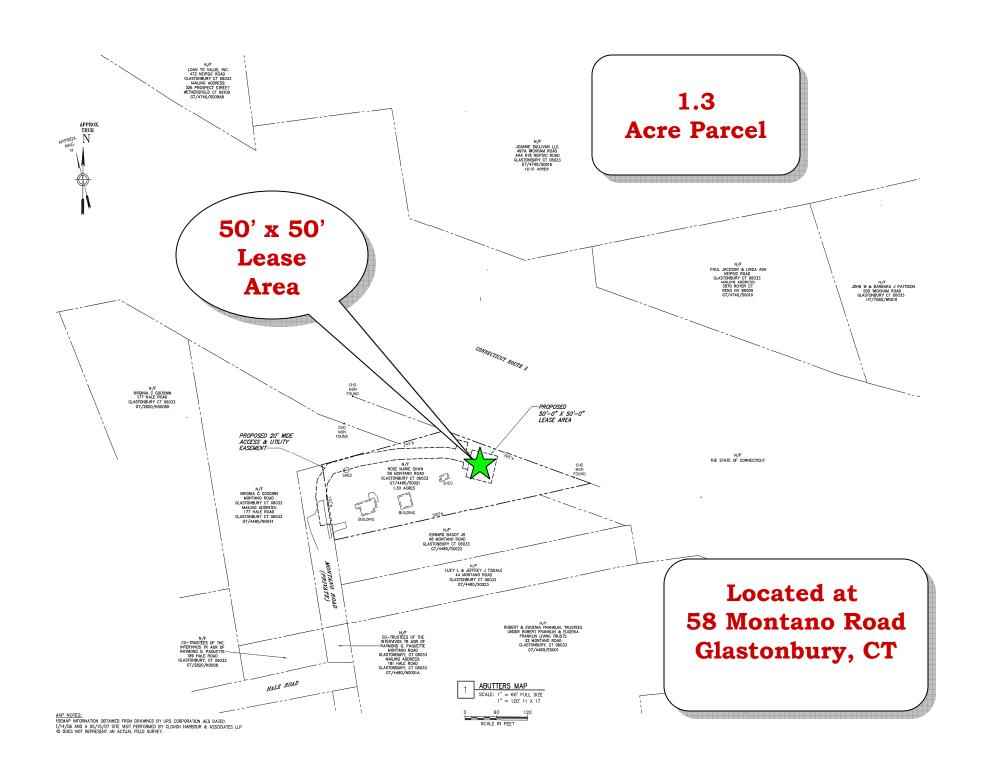
MONTANO

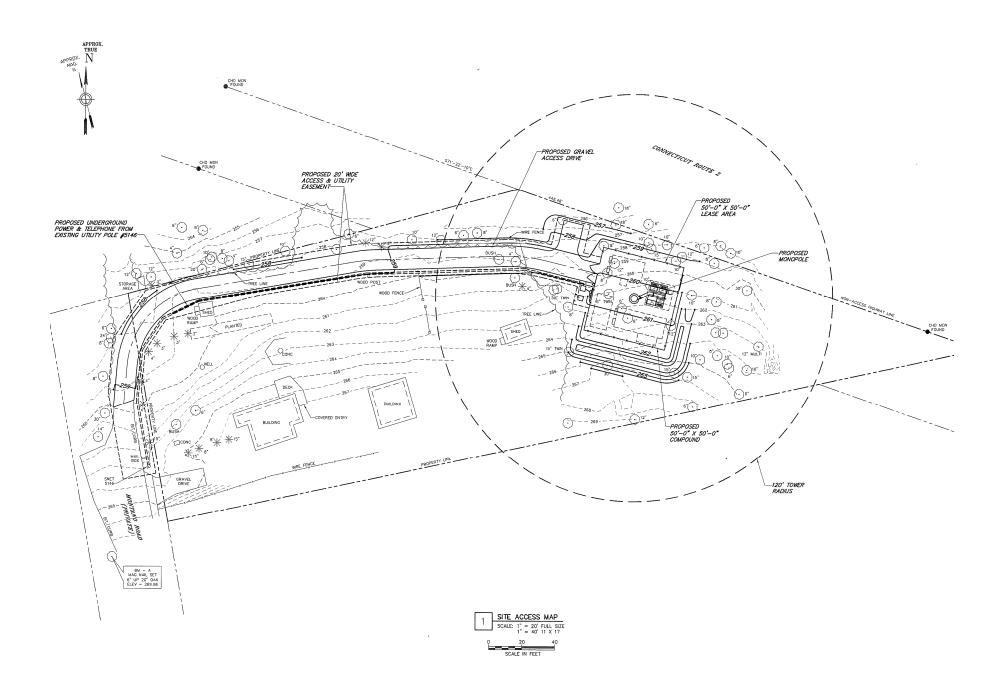
SITE ADDRESS:

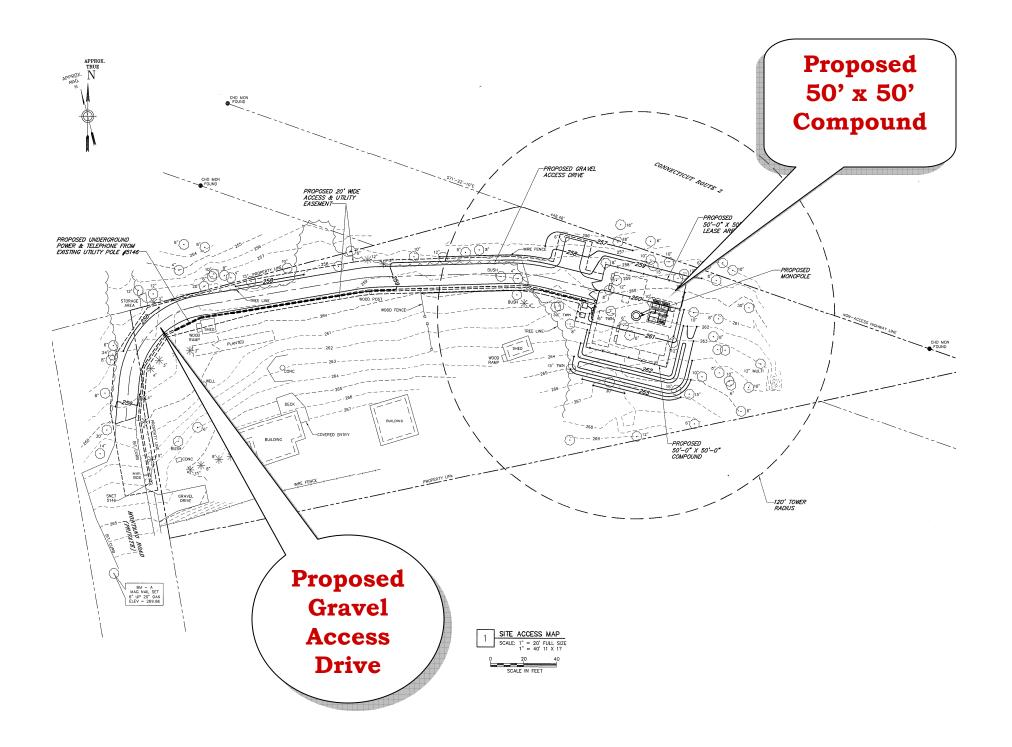
58 MONTANO ROAD GLASTONBURY, CT 06033 HARTFORD COUNTY

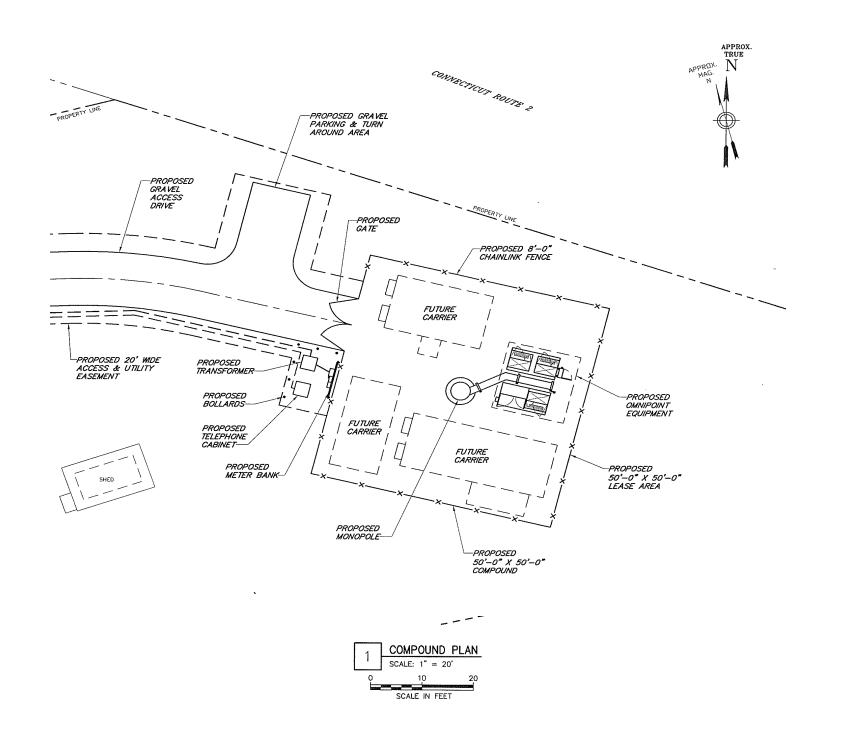


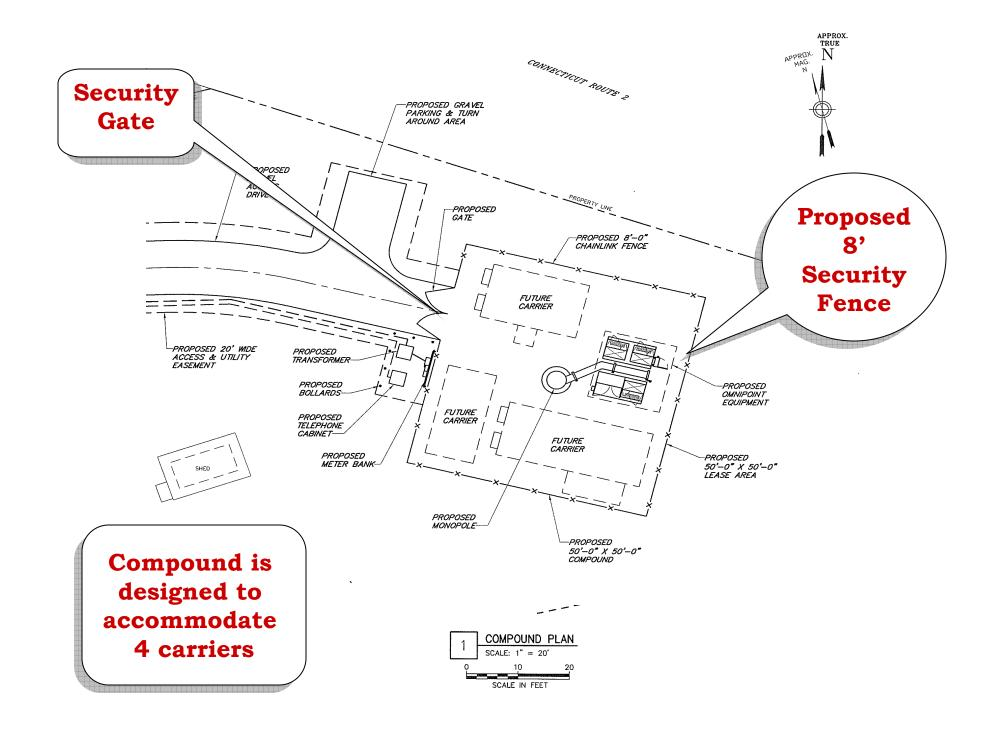


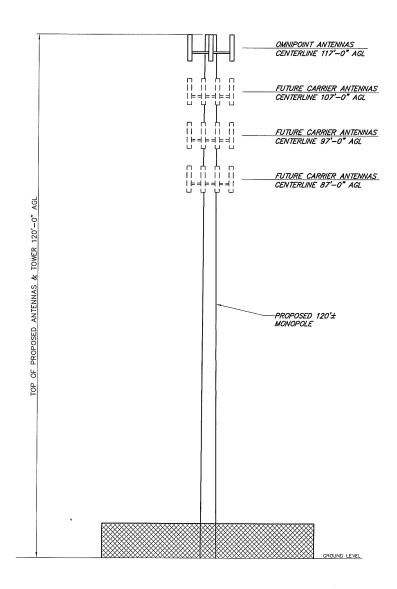


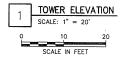




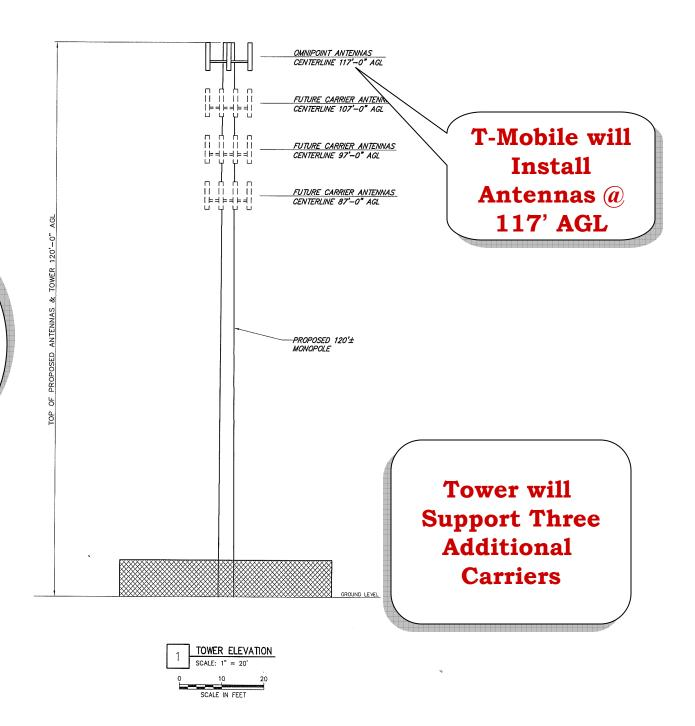


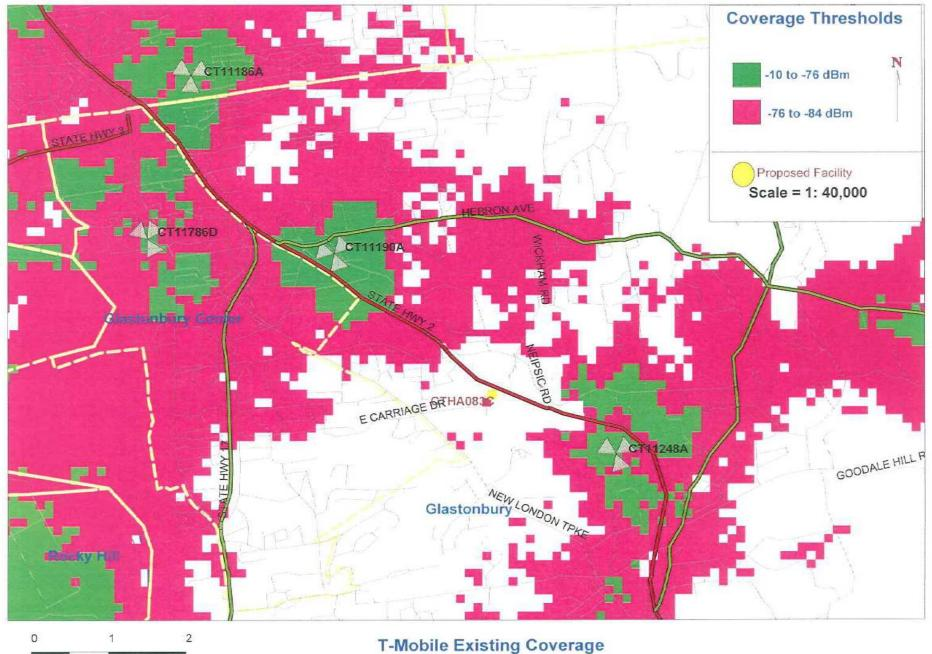




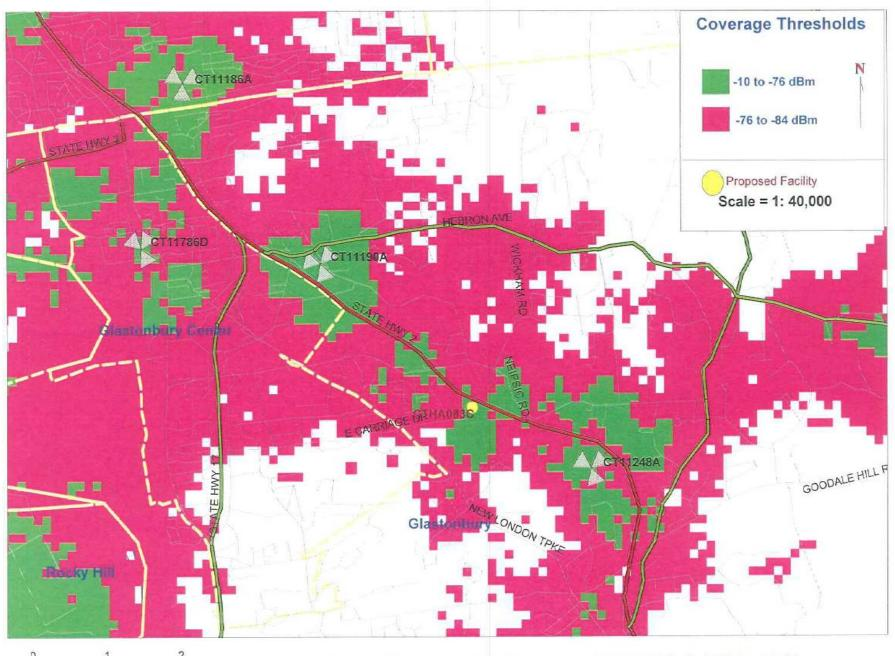


Glastonbury
Volunteer Fire
Department has
expressed interest
in co-locating
on Tower





miles



0 1 2 miles

T-Mobile Existing Coverage With Proposed CTHA083C @ 117 feet AGL

Site "A" No Adverse Environmental Impact

- No wetlands impacted by access road or compound area
- No species of concern on Site
- The Site is not located in a designated wilderness or wildlife preserve area
- No listed species or designate critical habitats occur on or near the site
- No adverse impact on cultural resources, including historic areas, according to the State Historic Preservation Office
- The Site is not located on lands belonging to any federally recognized Indian tribe in Connecticut
- The Facility will be located outside of the 100 year flood zone
- The tower will not be lit

SITE "B"

618 Neipsic Road Glastonbury, CT





OPTASITE TOWERS LLC
1 RESEARCH DRIVE, SUITE 200C
WESTBOROUGH, MA 01581

Drawing Copyright @ 2007 Clough Harbour & Associates LLP



CLOUGH HARBOUR & ASSOCIATES LLP
2139 Sitas Deane Highway, Suite 212 · Rocky Hill, CT 08067-2336
Main; (860) 257-4557 · www.cloughharbour.com

CHA PROJ. NO. - 15363-1024

SITE ID: CT-999-0101

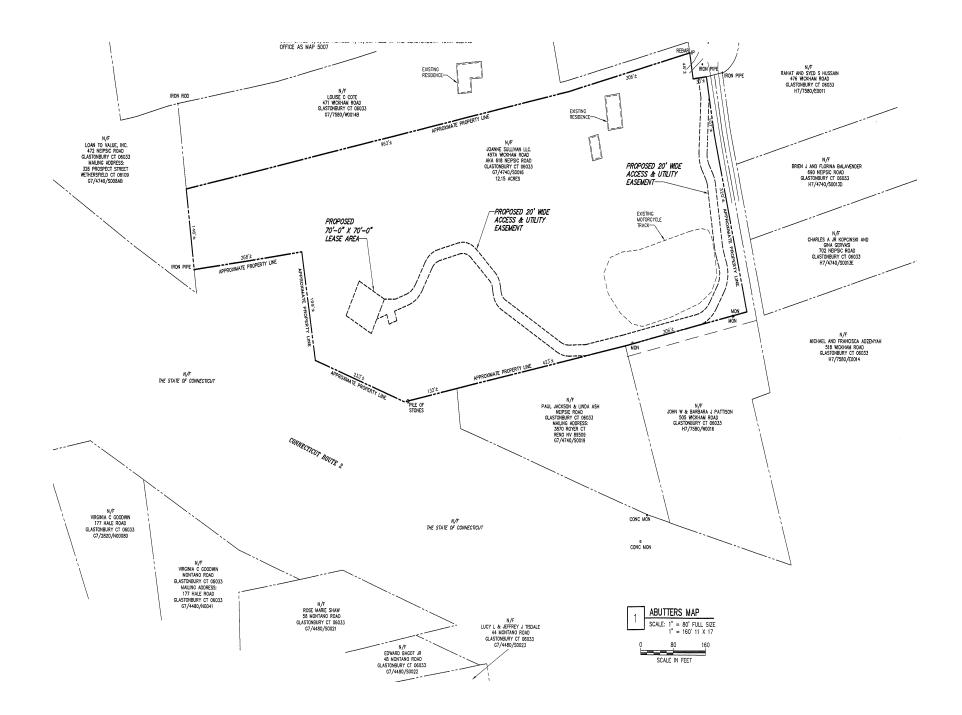
SITE NAME:

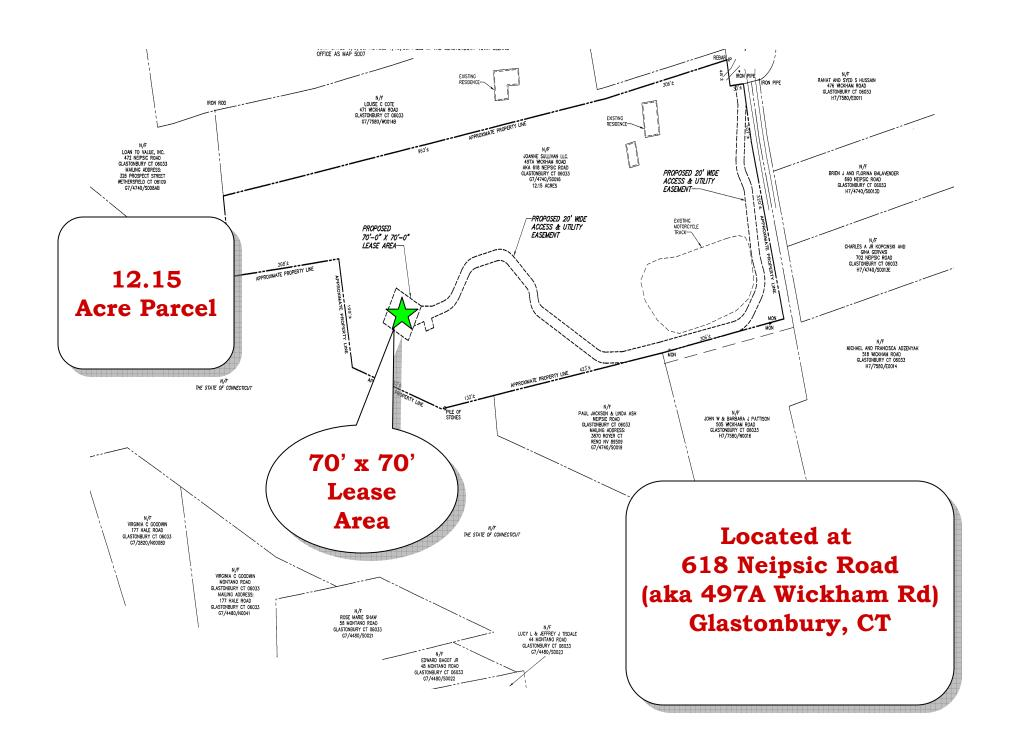
MONTANO

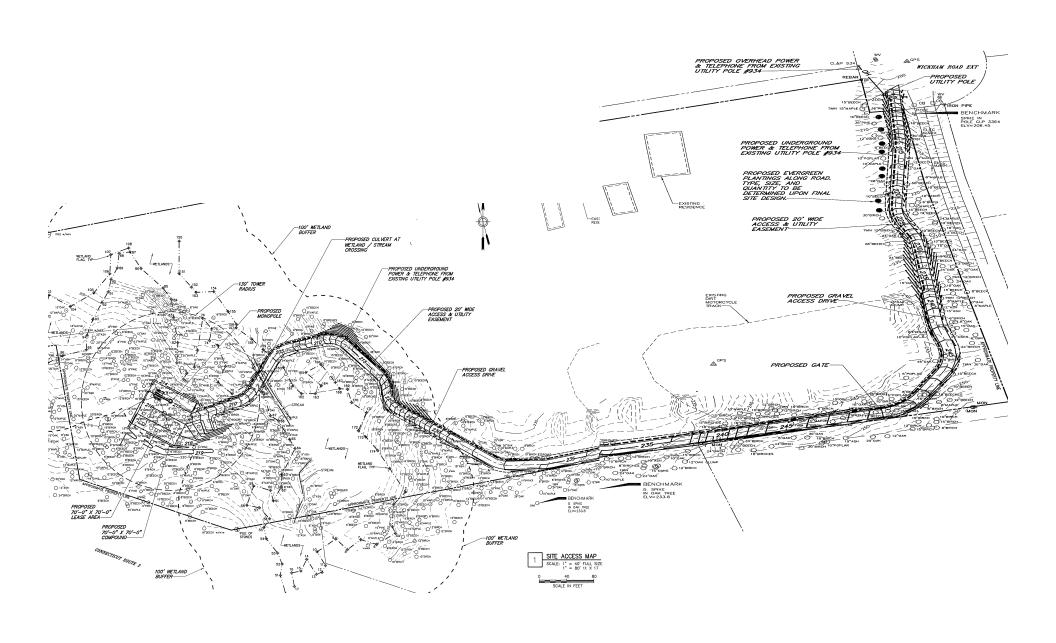
SITE ADDRESS:

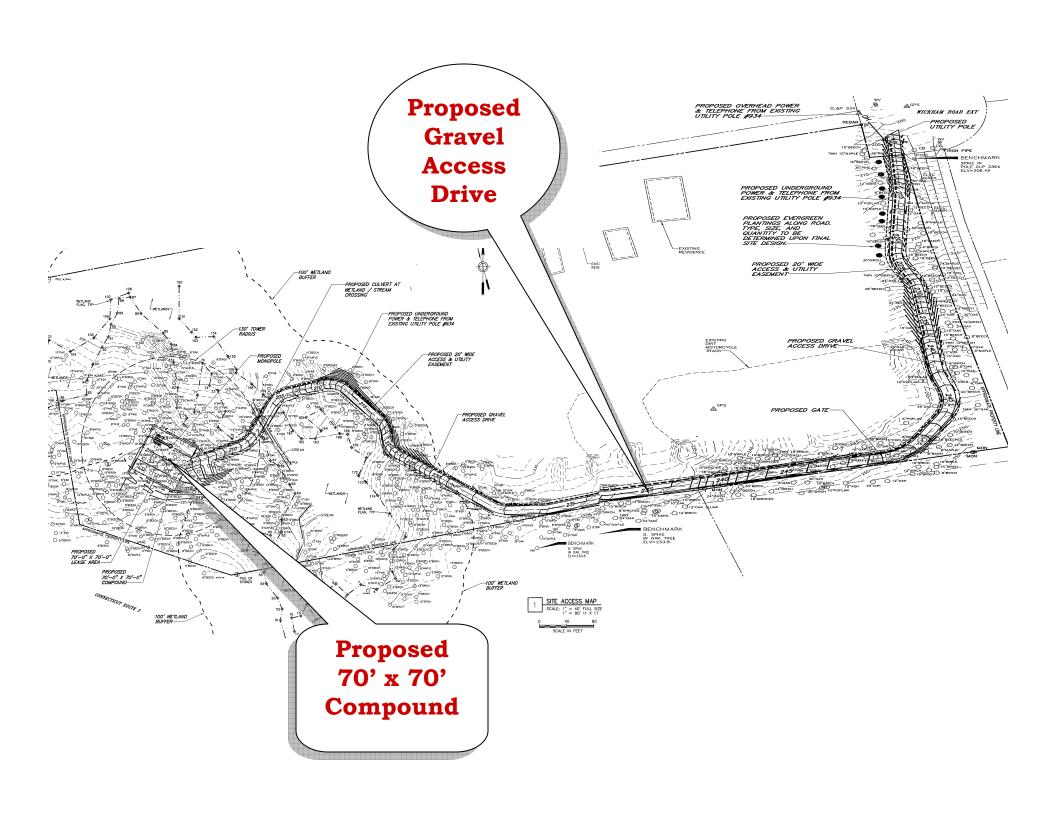
497A WICKHAM ROAD GLASTONBURY, CT 06033 HARTFORD COUNTY

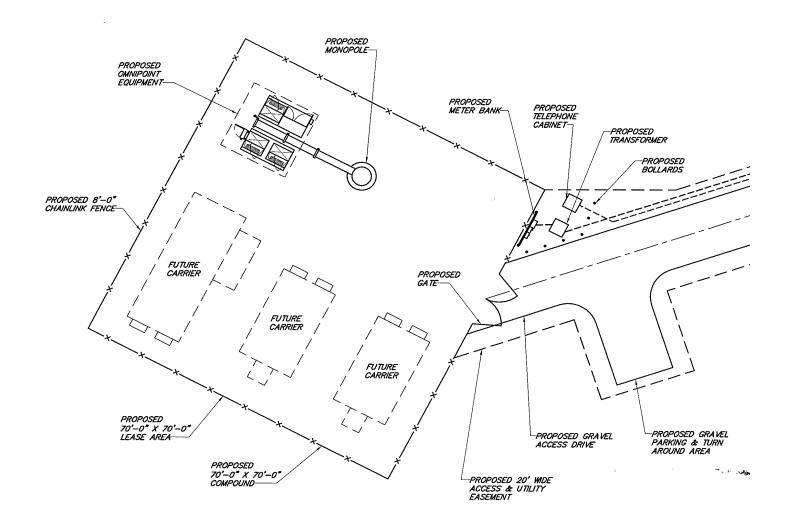


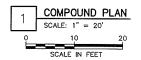


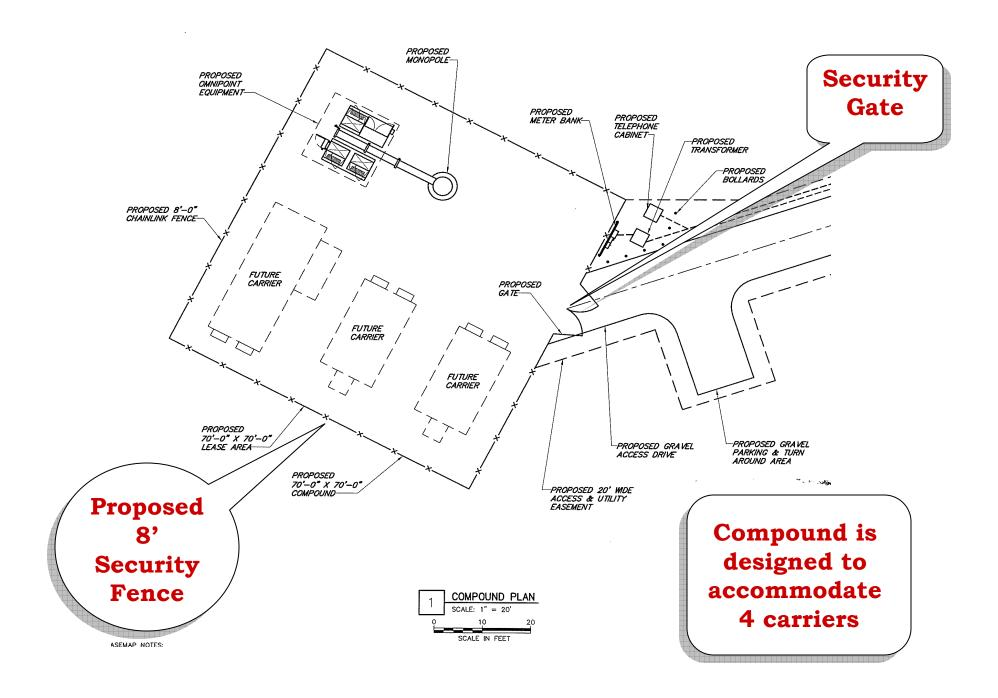


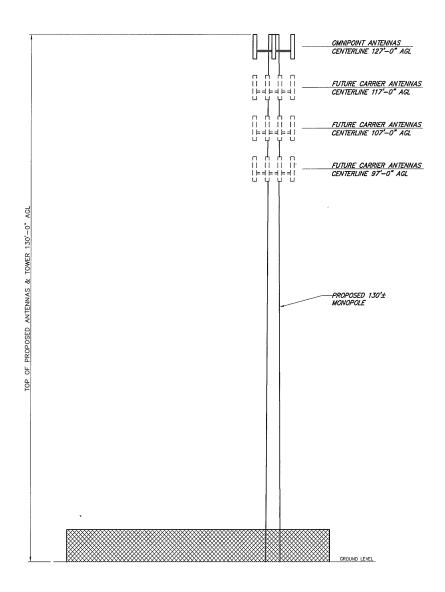


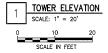


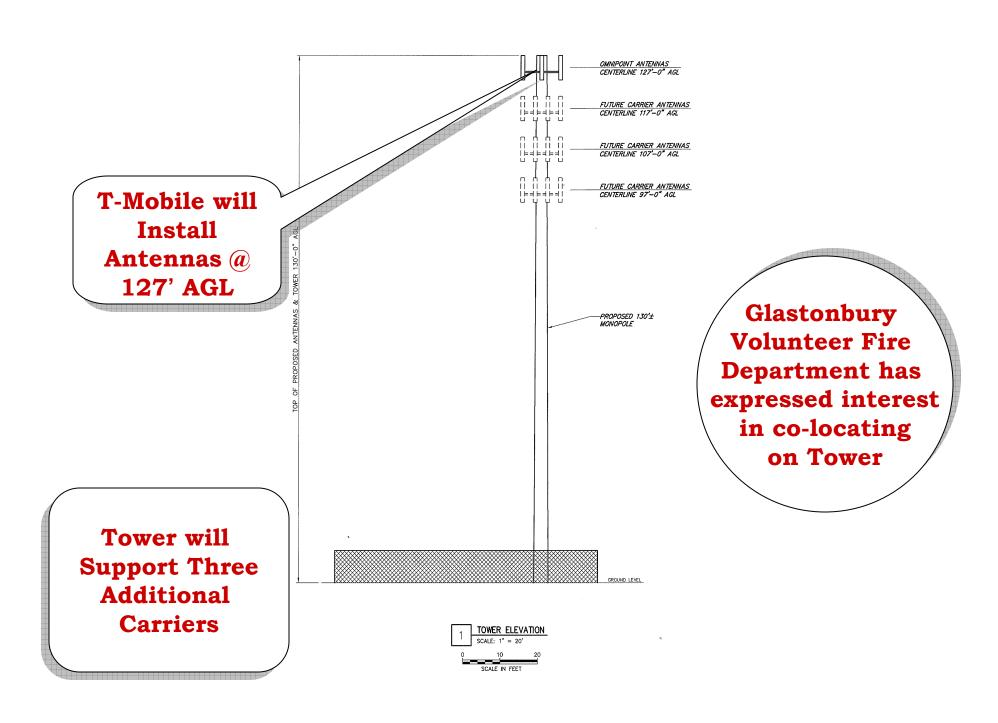


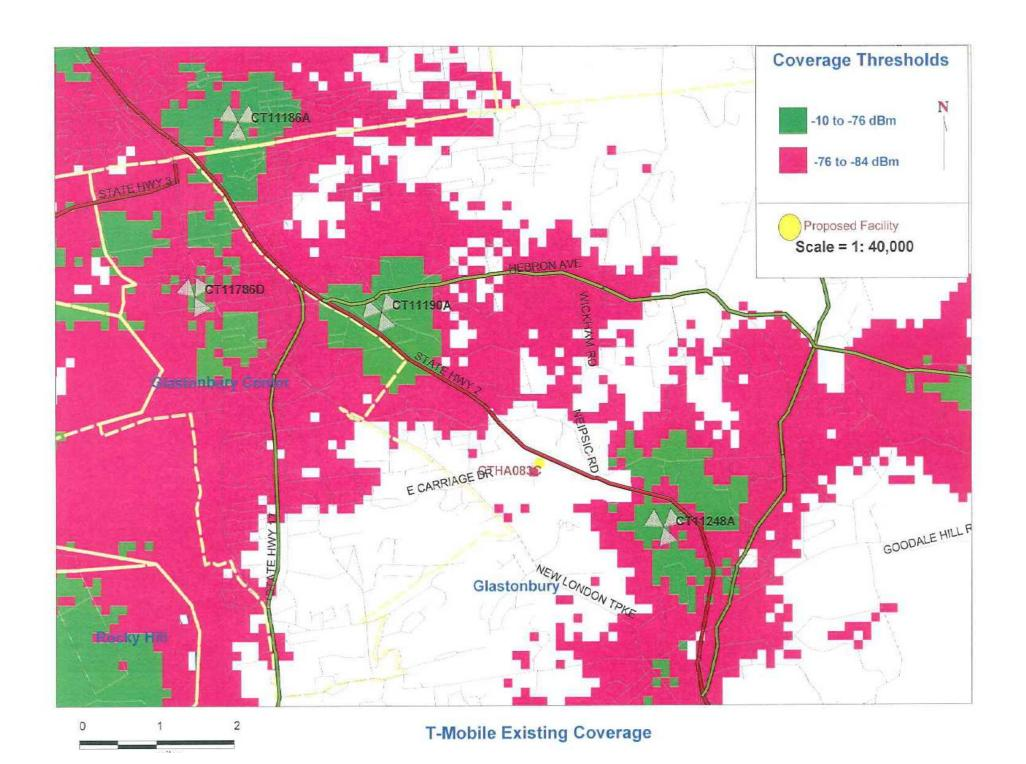


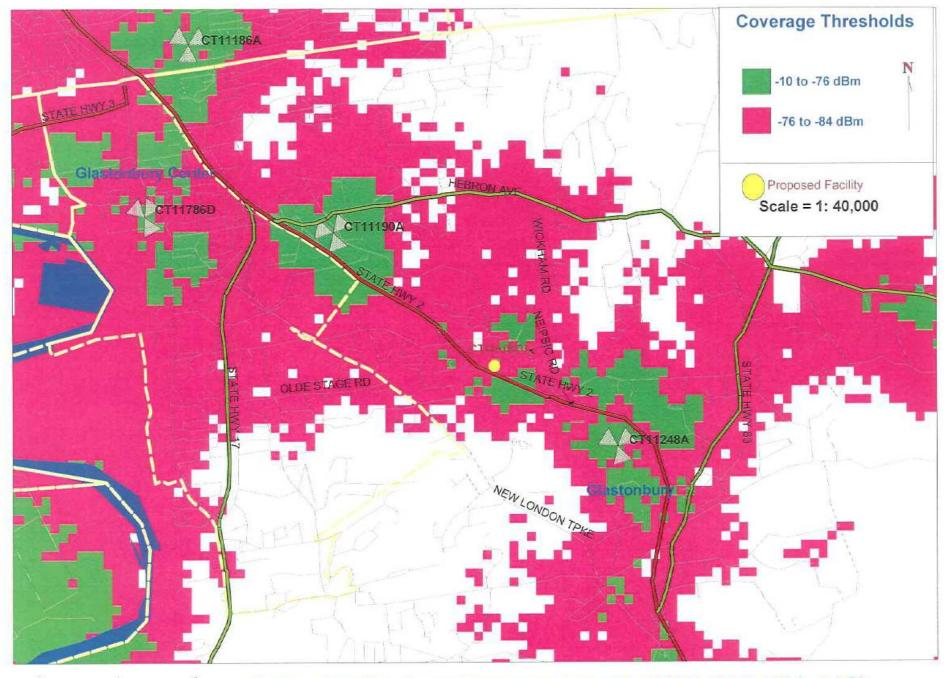






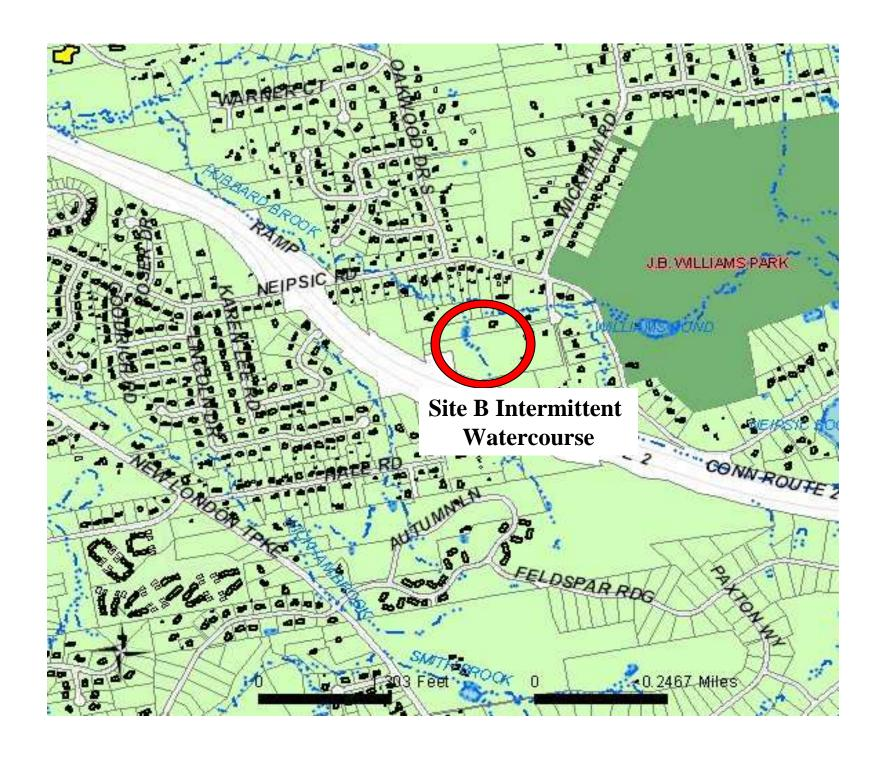






0 1 2

Existing T-Mobile Coverage With Alternate Site CTHA083E @ 127 feet AGL



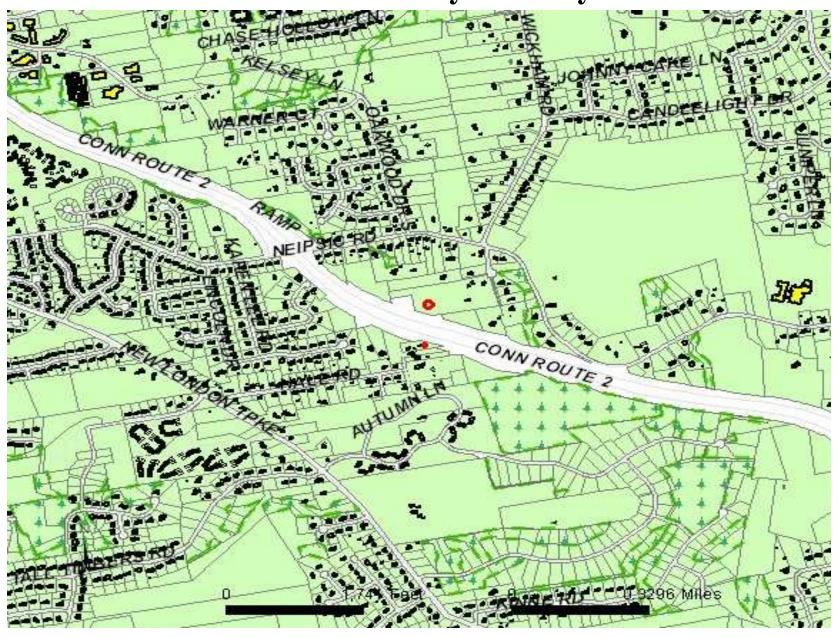
Site "B" No Adverse Environmental Impact

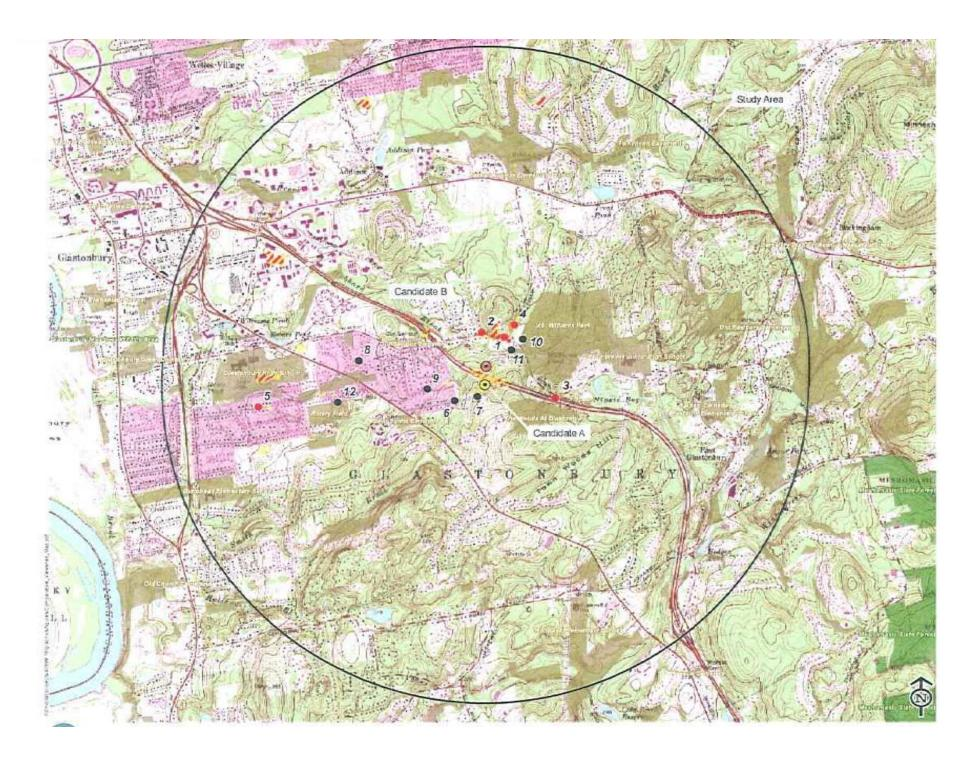
- Minimal wetlands impacted by access road or compound area
- No species of concern on Site
- The Site is not located in a designated wilderness or wildlife preserve area
- No listed species or designate critical habitats occur on or near the site
- No adverse impact on cultural resources, including historic areas, according to the State Historic Preservation Office
- The Site is not located on lands belonging to any federally recognized Indian tribe in Connecticut
- The Facility will be located outside of the 100 year flood zone
- The tower will not be lit

Site Comparison

	Site A	Site B
Height of Tower	120 ft	130 ft
Size of Compound	50 ft x 50 ft	70 ft x 70 ft
Number of Trees Removed	9	53
Length of Access Drive	334 ft	1,412 ft
Number of Residences within 1000 feet	20	19
Distance to Nearest Residence	277 ft	427 ft
Number of Homes with Year Round Views	6	9
Number of Homes with Seasonal Views	4	6
Wetlands Impact	None	2852 sq. ft of wetlands disturbed

Conservation Easement Areas per Town of Glastonbury's GIS System





```
ERROR: syntaxerror
OFFENDING COMMAND: --nostringval--
STACK:
/Title
()
/Subject
(D:20080627082732-04'00')
/ModDate
()
/Keywords
(PDFCreator Version 0.9.5)
/Creator
(D:20080627082732-04'00')
/CreationDate
(mulcahyc)
/Author
```