
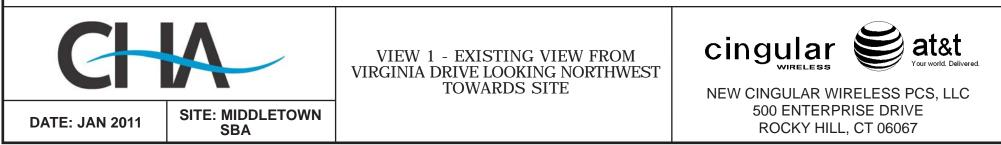



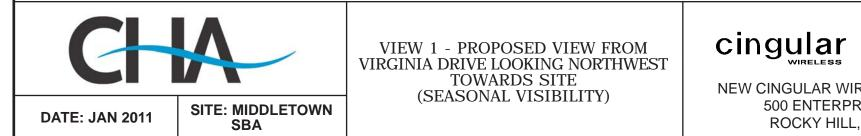
DATE: 1/17/2011 9:01 AM FILE: W:\SAI CINGULAR\18301\SITES\1072 MIDDLETOWN SBA 1185B\PHOTOS\01_05_10\MIDDLETOWN VEWSHED MAP.DWG



Photosim for conceptual purposes only - actual antenna and equipment locations to be determined based on final engineering design







NEW CINGULAR WIRELESS PCS, LLC **500 ENTERPRISE DRIVE** ROCKY HILL, CT 06067

at&t



Photosim for conceptual purposes only - actual antenna and equipment locations to be determined based on final engineering design



VIEW 2 - EXISTING VIEW FROM HIGHMEADOW LANE LOOKING NORTHWEST TOWARDS SITE






Photosim for conceptual purposes only - actual antenna and equipment locations to be determined based on final engineering design



VIEW 2 - PROPOSED VIEW FROM HIGHMEADOW LANE LOOKING NORTHWEST TOWARDS SITE (SEASONAL VISIBILITY)





SOUTHEAST TOWARDS SITE NEW CINGULAR WIRELESS PCS, LLC

SITE: MIDDLETOWN SBA


DATE: JAN 2011





VIEW 3 - PROPOSED VIEW FROM STATE VETERAN'S CEMETERY LOOKING SOUTHEAST TOWARDS SITE





VETERAN'S CEMETERY LOOKING EAST TOWARDS SITE



NEW CINGULAR WIRELESS PCS, LLC 500 ENTERPRISE DRIVE ROCKY HILL, CT 06067

SITE: MIDDLETOWN SBA

DATE: JAN 2011



VETERAN'S CEMETERY LOOKING EAST TOWARDS SITE


SITE: MIDDLETOWN

SBA

DATE: JAN 2011

NEW CINGULAR WIRELESS PCS, LLC **500 ENTERPRISE DRIVE** ROCKY HILL, CT 06067

at&t



SITE: MIDDLETOWN SBA


DATE: JAN 2011



SITE: MIDDLETOWN

SBA

DATE: JAN 2011



SITE: MIDDLETOWN SBA

DATE: JAN 2011

NEW CINGULAR WIRELESS PCS, LLC 500 ENTERPRISE DRIVE ROCKY HILL, CT 06067

at&t



DATE: JAN 2011

SBA

500 ENTERPRISE DRIVE ROCKY HILL, CT 06067

at&t



SITE: MIDDLETOWN

SBA

DATE: JAN 2011



DATE: JAN 2011

SBA



