ATTACHMENT 8



WETLAND INSPECTION

May 14, 2019	APT Project No.: CT283180
Prepared For:	Homeland Towers
	9 Harmony Street
	Danbury, CT 06810
HLT Site Name:	CT757 Kent
Site Address:	Bald Hill Road
	Kent, Connecticut
Date(s) of Investigation:	4/22/2019
Field Conditions:	Weather: cloudy, low 60's
	Soil Moisture: moist
Wetland/Watercourse Delineati	on Methodology*:
	☑Connecticut Inland Wetlands and Watercourses
	☐Connecticut Tidal Wetlands
	☐U.S. Army Corps of Engineers

Enclosures: Wetland Inspection Field Form & Wetland Inspection Map

The wetlands inspection was performed by :

Matthew Gustafson, Registered Soil Scientist

Mutchen Sustay

This report is provided as a brief summary of findings from APT's wetland investigation of the referenced study area that consists of proposed development activities and areas generally within 200 feet.[‡] If applicable, APT is available to provide a more comprehensive wetland impact analysis upon receipt of site plans depicting the proposed development activities and surveyed location of identified wetland and watercourse resources.

 $[^]st$ Wetlands and watercourses were delineated in accordance with applicable local, state and federal statutes, regulations and guidance.

 $^{^{\}dagger} \textit{All established wetlands boundary lines are subject to change until officially adopted by local, state, or federal regulatory agencies.}$

[‡] APT has relied upon the accuracy of information provided by Homeland Towers regarding proposed lease area and access road/utility easement locations for identifying wetlands and watercourses within the study area.

Attachments

- Wetland Inspection Field Form
- Wetland Inspection Map

Wetland Inspection Field Form

Wetlands Identified within Study Area:	Yes □ No ⊠			
Nearest Wetland Resource:	±580 feet to the west			
Identification Method:	Remote sensing ⊠ Type: CTDEEP Wetland Mappin	g	Field identifie	d□
SITE CONDITIONS:				
DEVELOPED □				
Paved	Gravel □	N	Maintained Lawr	ı 🗆
Agriculture	Cultivated □	Н	layfield/Pasture	
Comments: None		•	-	
UNDEVELOPED UPLAND		T		
Forest 🗵	Scrub/Shrub □	Fi	eld 🗆	
Other:	1. 1. 1		. 1'	1
Comments: Upland forest with	surrounding light residential develo	pmen	t on adjacent pai	ceis.
SOILS:				
	stent with NRCS mapped soils?		Yes ⊠	No 🗆
If no, describe field identified s	soils			
NEAREST WETLAND TYP	DE.			
NEAREST WEILAND IT	E.			
SYSTEM:				
Estuarine	Riverine	Palustrine ⊠		
Lacustrine □	Marine □			
Comments: None				
CLASS:				
Emergent	Scrub-shrub □	Fore	ested 🗵	
Open Water □	Disturbed □	Wet Meadow □		
Comments: None				
WATERCOURSE TYPE:	Tr	TE: 1	1 🗆	
Perennial N. N. N. N.	Intermittent	Tida	al 🗆	
Watercourse Name: None				
Comments: None				

Wetland Inspection Field Form (Cont.)

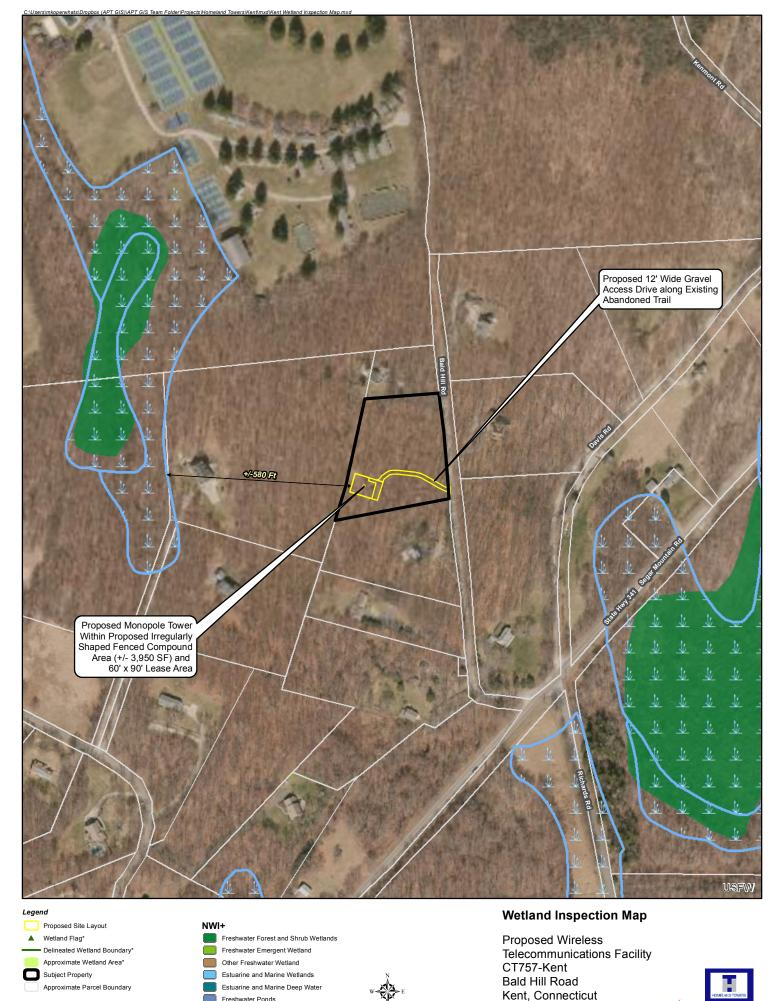
SPECIAL AC	DUA	TIC	HA	BITA	T:
------------	------------	-----	----	------	----

Vernal Pool Yes □ No ☒ Potential □	Other	
Vernal Pool Habitat Type: None		
Comments: None		

GENERAL COMMENTS:

Homeland Towers is proposing to construct a monopole telecommunications tower within an irregularly shaped fenced compound area totaling approximately 3,950 sf. This telecommunications facility is proposed to be accessed off Bald Hill Road via a new gravel access road. The entire proposed facility would be located within mature upland forest. The proposed tower/compound location is sited within an existing clearing therefore minimizing the need for mature tree clearing.

No wetlands or watercourses are located on the subject property. The nearest wetland to the proposed facility appears to be located off-property ± 580 feet to the west as identified by remote sensing techniques. Therefore, the proposed development would not result in a likely adverse impact to wetland resources.



Map Notes: "Legend item not located in mapped area Base Map Source: 2016 CT Aerial Imagery (CTECO) Map Scale: 1 inch = 300 feet Map Date: April 2019

Lakes



WETLAND INSPECTION

November 8, 2019	APT Project No.: CT283180			
Prepared For:	Homeland Towers 9 Harmony Street Danbury, CT 06810			
HLT Site Name:	CT757 Kent			
Site Address:	93 Richards Road South Kent, Connecticut			
Date(s) of Investigation:	10/23/2019			
Field Conditions:	Weather: sunny, high 60's Soil Moisture: moist			
Wetland/Watercourse Delineation Methodology*:				
	☑Connecticut Inland Wetlands and Watercourses☐Connecticut Tidal Wetlands☐U.S. Army Corps of Engineers			
The wetlands inspection was perfe	ormed by [†] :			

Enclosures: Wetland Inspection Field Form & Wetland Inspection Map

This report is provided as a brief summary of findings from APT's wetland investigation of the referenced study area that consists of proposed development activities and areas generally within 200 feet.[‡] If applicable, APT is available to provide a more comprehensive wetland impact analysis upon receipt of site plans depicting the proposed development activities and surveyed location of identified wetland and watercourse resources.

^{*} Wetlands and watercourses were delineated in accordance with applicable local, state and federal statutes, regulations and guidance.

[†] All established wetlands boundary lines are subject to change until officially adopted by local, state, or federal regulatory agencies.

[‡] APT has relied upon the accuracy of information provided by Homeland Towers regarding proposed lease area and access road/utility easement locations for identifying wetlands and watercourses within the study area.

Attachments

- Wetland Inspection Field Form
- Wetland Inspection Map

Wetland Inspection Field Form

Wetlands Identified within Study Area:	Yes □ No ⊠				
Nearest Wetland Resource:	±500 feet to the north				
Identification Method:	Remote sensing ⊠ Type: CTDEEP Wetland M	-			
SITE CONDITIONS:					
DEVELOPED ⊠					
Paved □	Gravel ⊠	N	laintained Lawn	\boxtimes	
Agriculture	Cultivated □	Н	Hayfield/Pasture □		
	is developed as a residence and that includes a residential hom naterial storage areas.				
UNDEVELOPED UPLAND	HABITAT □				
Forest	Scrub/Shrub □	Scrub/Shrub □ Field □			
Other:					
Comments: None					
	istent with NRCS mapped soils	;?	Yes ⊠	No 🗆	
If no, describe field identified	soils				
NEAREST WETLAND TYPE	PE:				
SYSTEM: Estuarine □	Riverine	Palu	ıstrine 🗵		
Lacustrine	Marine □	1 ard	1 alusume 🖂		
Comments: None	Warne 🗆				
CLASS:					
Emergent	Scrub-shrub □	Fore	Forested		
Open Water □	Disturbed		Wet Meadow □		
Comments: None		I			
WATERCOURSE TYPE:					
Perennial	Intermittent	Tida	ıl 🗆		
Watercourse Name: None	·	•			
Comments: None					

Wetland Inspection Field Form (Cont.)

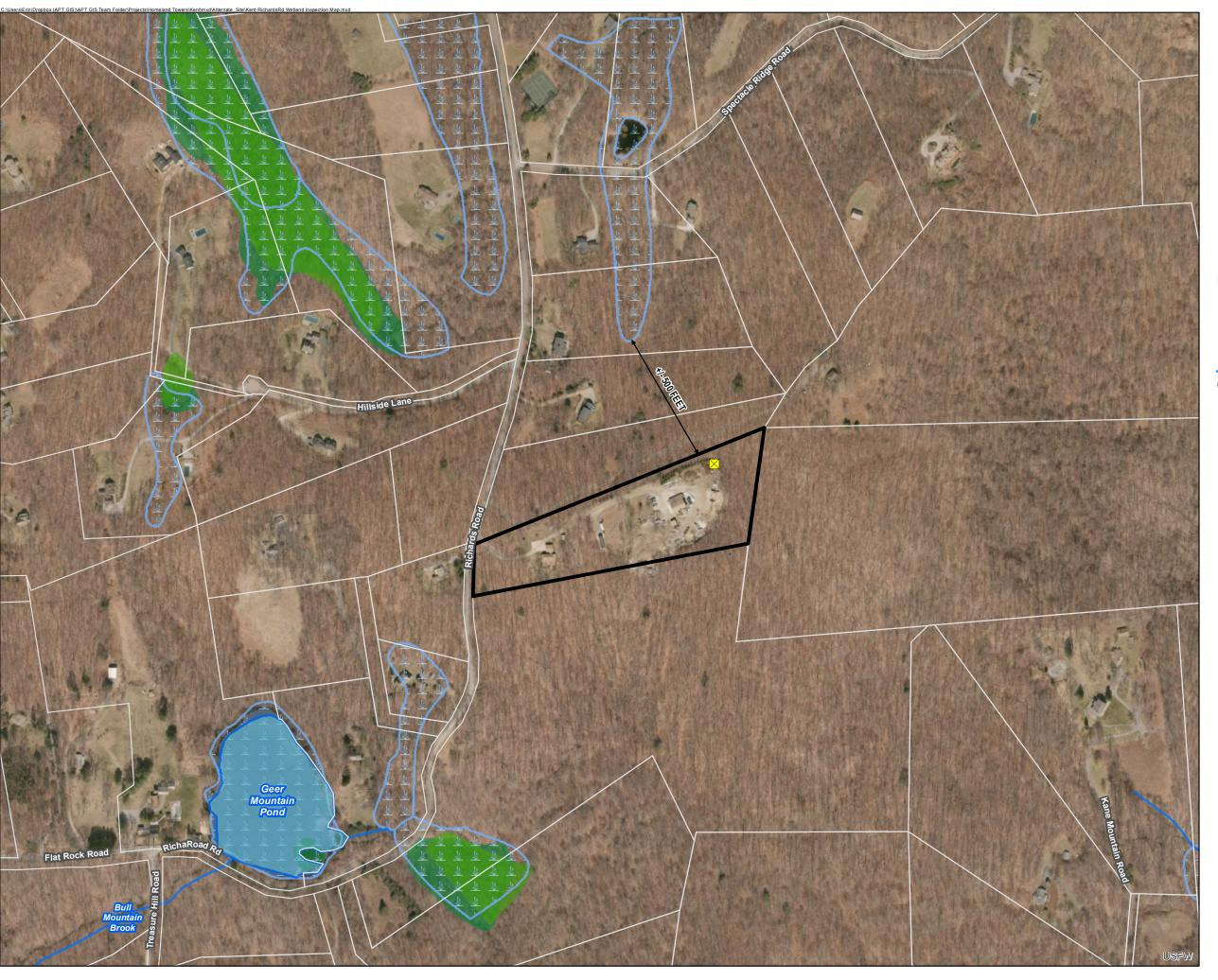
SPECIAL AQUATIC HABITAT:

Vernal Pool Yes □ No ☒ Potential □	Other
Vernal Pool Habitat Type: None	
Comments: None	

GENERAL COMMENTS:

Homeland Towers is proposing to construct a monopole telecommunications tower within a 60 ft. by 60 ft. fenced compound ("Facility") in the northeast corner of the subject property within an existing cleared upland area near a construction material storage area. This telecommunications facility is proposed to be accessed off the existing access drive that serves the construction buisness.

No wetlands or watercourses are located on the subject property. The nearest wetland to the proposed Facility appears to be located off-property ± 500 feet to the north as identified by remote sensing techniques. Therefore, the proposed Facility development activities would not result in an adverse impact to wetland or watercourse resources.



Wetland Inspection Map Proposed CT757-Kent Wireless Telecommunications Facility 93 Richards Road Kent, Connecticut



Legend

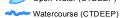
Proposed Telecommunications Facility

Site


Approximate Parcel Boundary (CTDEEP)

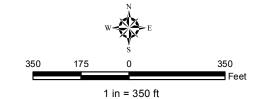


Open Water (CTDEEP)



Bioscience/CT NWI Wetland Functions 2010









Map Sources

Ortho Base Map: State of Connecticut 2016 aerial imagery with 0.5-foot ground resolution provided by CTECO Map Service

NWI+ wetland data provided by CTECO

CTDEEP's data library (http://www.ct.gov/deep)
Data layers are maintained and updated by CTDEEP and represent
the most recent publications.

Wetland Inspection performed by Dean Gustafson, Professional Soil Scientist; APT; October 23, 2019 (No wetlands found on site)

Map Date: October 2019