Table of Contents	
Asnuntuck Community Technical College—Page 2	
Anthem Blue Cross Blue Shield North Haven– Page 3	
Central Connecticut State University– Page 4-5	
Charter Oak State College– Page 6	
Connecticut Fire Academy– Page 7	
Connecticut Police Academy– Page 8	
Department of Transportation- Page 9	
Dulles Airport From NETC/NETC Dulles Airport-Page 10	
Earthplace, The Nature Discovery Center-Page 11	
Manchester Community-Technical College-Page 12	
Mass Fire Academy-Page 13-14	
Rowland State Government Center-Page 15	
The Travelers Education Center-Page 16	
University of Connecticut-Page 17	
University of Maryland-Page 18	

Asnuntuck Community

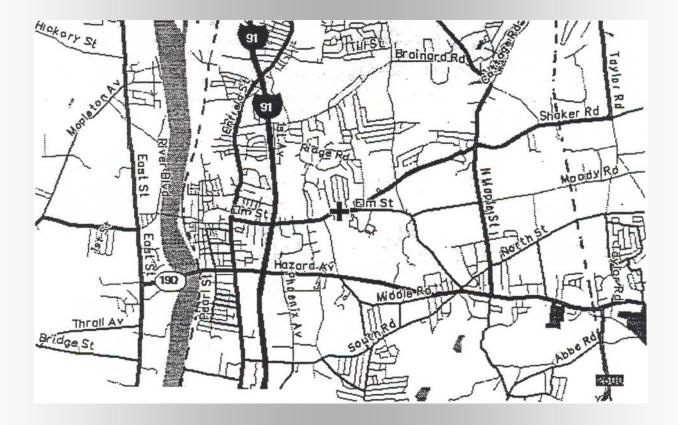
Technical College

170 Elm Street, Enfield, CT 06082

(860) 253-3000

From I-91 North or Southbound:

From I-91 take Exit 48, Route 220 which is marked as Elm Street/Thompsonville. Turn right onto Elm Street and proceed approximately 3/4 mile. The college is located on the right shortly past Palomba Drive



ANTHEM Blue Cross Blue Shield North Haven

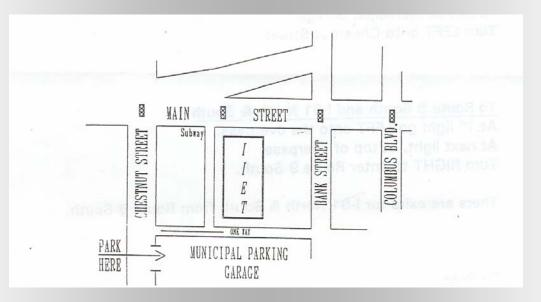
I-91 North or South to Exit 13. Left off the exit onto Route 5. Follow Route 5 to Bradley Street (Citgo Gas Station on left corner). Make left on Bradley Street. Follow into complex. Visitor entrance and parking area available as you enter area.

Route 15 North to Exit 63. Right off the Exit onto Route 22. Continue to Route 5. Left on Route 5. Follow Route 5 to Bradley Street. (Citgo Gas Station is on the right). Right onto Bradley Street. Follow into complex. Visitor entrance and parking area available as you enter area.

Route 15 South to Exit 63. Left off Exit and 1st left onto Route 22. Continue to Route 5. Follow Route 5 to Bradley Street. (Citgo Gas Station is on the right). Right onto Bradley Street. Follow into complex. Visitor entrance and parking area available as you enter area. **Central Connecticut State University**

185 Main Street

New Britain, CT. 06051



From I-84 (Waterbury—East)

Exit 35 (left exit) to Route 72 East. Take third exit, marked Main Street. At the end of the exit take a right. Go right on to Chestnut Street. Municipal Parking Garage is located on right. Sign indicates parking here for IIET.

From I-84 (Hartford—West)

Exit 39A to Route 9 South. Take Exit 27—Chestnut Street (left exit). At the end of the exit take a right onto Chestnut Street and proceed through the second light. Municipal Parking Garage is located on right. Sign indicates parking her for IIET.

From the South: Route 9, 91 or 15

Go North on Route 9 to Exit 26—Downtown New Britain. Go Straight at the end of the exit and left at the second traffic light onto Chestnut Street. Go through one traffic light, Municipal Parking Garage is located on right. Sign indicates parking here for IIET.

Parking:

All parking is in the Municipal Parking Garage located directly behind the IIET building. *Please park here for all workshops and conferences. (Cont'd on Page 5)*

Returning to Highways from Central Connecticut State University

For All— At exit of Municipal Garage, Turn Left onto Chestnut Street.

To Route 9 South and I-91 North & South

At 1st light go Left onto the overpass. At next light, at top of overpass, turn right to enter Route 9 South. There are exits for I-91 North & South from Route 9 South.

To Route 9 North and I-84 East

Go through two (2) traffic lights on Chestnut Street. Route 9 North is a Left turn past shopping plaza. There is an exit for I-84 East from Route 9 North.

To Route 72 and I-84 East & West

At 2nd light at bottom of overpass, turn Left onto E. Main Street. At next light, go Left onto Route 72. There are exits for I-84 East and West from Route 72.

Charter Oak State College

55 Paul J. Manafort Drive, New Britain, CT + 860-832-3800

From Springfield, MA and Points North

- I-91 South to I-84 West to Exit 39A (Rt. 9 South)
- Continue to second exit (Exit 29)
- At end of ramp, turn right onto Ella Grasso Blvd
- At next major intersection, turn left at signal onto Stanley St.
- At next traffic signal, turn left onto Paul J. Manafort Drive
- Charter Oak parking lot is 100 yards on right at traffic signal

From Southern Connecticut and New York City

- I-95 North to I-91 North to Exit 22 North (Rt 9 North)
- Continue to Exit 29 (Cedar Street/Rt 175)
- At end of ramp, turn left onto Rt. 175
- At second traffic signal, turn right onto Paul J. Manafort Drive
- At next traffic signal, turn left into Chart Oak parking lot

From Boston and Points East

- I-84 West to Exit 39A (Rt. 9 South)
- Continue to second exit (Exit 29)
- At end of ramp, turn right onto Ella Grasso Blvd
- At next traffic signal, turn left onto Paul J. Manafort Drive
- Chart Oak Parking lot is 100 yards on right at traffic signal

From Danbury, Waterbury and Points West

- I-84 East to Exit 39A (Rt. 9 South)
- Continue to second exit (Exit 29)
- At end of ramp, turn right onto Ella Grasso Blvd
- At next major intersection, turn left at signal onto Stanley Street
- At next traffic signal, turn left onto Paul J. Manafort Drive
- Charter Oak parking lot is 100 yards on right at traffic signal

Connecticut Fire Academy

Connecticut Fire Academy 34 Perimeter Road, Windsor Locks, CT 06096 (860) 627-6363



From I-91 north or south:

I-91 north or south to exit 40 (Route 20, Bradley Connector). Follow Route 20 west 1.7 miles to the exit for Route 75. Take a right off the exit onto Route 75 North and follow 2.5 miles. Take a left onto Perimeter Road (see sign for the CT Fire Academy and the New England Air Museum). Continue 1.4 miles to the Academy which will be on your right. Parking is available at the rear of the building.

Connecticut Police Academy

285 Preston Avenue

Meriden, Connecticut 06450

From North:

Interstate I-91 South to Exit 19 (Preston Avenue). Take a left at stop sign at end of exit ramp. Follow Preston Avenue to Connecticut Police Academy approximately one (1) mile Academy is on the left.

From South:

Interstate I-95 to I-91 North to Exit 18 (Route 66 East). Take Exit 12 (Preston Avenue). Take a left at stop sign at end of exit ramp. Academy is on the right just after the bridge.

From West:

Connecticut Route 691 East to Exit 12 (Preston Avenue). Take a left at stop sign at end of exit ramp Academy is on the right just after the bridge.

From East:

Connecticut Route 66 West to East Main Street Exit take a right onto Preston Avenue at traffic light Academy is on the right just after the bridge.

Department of Transportation

Training Center

2780 Berlin Turnpike

Newington, CT 06111

Phone: 860-594-3600

The DOT Training Center is located on the Northbound side of Routes 5 & 15 on the Berlin Turnpike, Newington. It is a one-story beige building just north of the large four story DOT Administration Building.

From the North:

I-91 South take exit # 28 to Rt. 5 & 15 (Berlin Turnpike). Go south on Route 5 & 15 approximately 6.5 miles. (Landmark: We are one mile south of McDonald's, on the left across from Bond Dinettes). At first set of traffic lights, take a left into driveway and another left to Training Center.

From the South:

I-91 North take exit # 22 to Route 9 North: then take exit # 21 to Rt. 5 & 15 North (Berlin Turnpike). Go north on Route 5 & 15 for approximately 3 miles. (Landmark: Lowe's Home Improvement Center) From Lowe's, at 5th traffic light, take a right into driveway past large 4-story headquarters; then quick left to Training Center.

From the East:

I-84 West take exit # 57 to Rt. 5 & 15 (Berlin Turnpike). Go south in Route 5 & 15 for approximately 9.5 miles. (See I-91 South above from Landmark).

From the West:

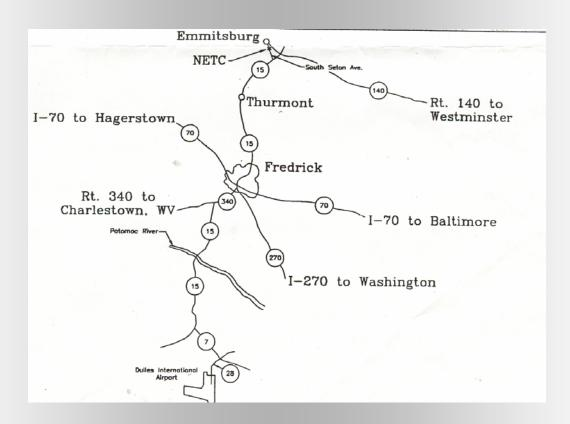
I-84 East take exit # 52 to Route I-91 South. (See I-91 South above)

Dulles Airport From NETC

Take Rt. 15 South to 340 Exit Approx. 25 miles MAMSI on Right. Continue on Route 15 South; Make Left at Leesburg Exit Approx. 21 Miles. Bear Left at Leesburg Bypass Approx. 17 Miles. Bear right just after road becomes Dual highway Approx. 2.5 Miles you will see Blue Dulles Airport signs. Go to stop and make Left onto Route 7. Turn Right on Rt. 28 Approx. 7.8 Miles. Go through three (3) Traffic Lights and Turn Right before the 4th Traffic Light

NETC From Dulles Airport

Exit Terminal area onto Dulles Access Road to First Exit, Rt. 28. Turn Left on Rt. 28, Continue on Rt. 28 to Rt. 7. Take Rt. 7 West to Rt. 15 Approx. 7.8 Miles at Leesburg, VA Take Rt. 15 North Approx. 63 Miles at Emmitsburg, MD Take Business Rt. 15 North NETC will be on Right Approx. 0.5 Miles.



Earthplace, The Nature Discovery Center

10 Woodside Lane, Westport, CT 06880

From I-95 (Connecticut Turnpike)

Exit 17, turn left at the end of the ramp onto Route 33 North. Go 1.5 mils to the Intersection with Route 1. Turn left onto Rte 1. go 5 Miles to the second traffic light. Turn right onto King's Highway North. Take the first left onto Woodside Avenue (becomes Woodside Lane). Go .9 Miles to Earthplace.

From Merritt Parkway (Rte. 15)

From Norwalk/Stamford-Exit 41—Turn left at the end of the ramp at the traffic light by the Red barn Restaurant.

From Fairfield/Bridgeport—Turn right at the end of the ramp at the traffic light, go under the Parkway to the traffic light at The Red Barn Restaurant.

Follow Rte. 33 South 1.2 Miles to the next traffic light. Turn right onto King's Highway North. Go .6 miles past two (2) stop signs and three (3) speed bumps to a right onto Woodside Avenue (becomes Woodside Lane). Go .9 miles to Earthplace.

From Route 1

From Norwalk—Turn Left at the second traffic light after the town line onto King's Highway North.

From Fairfield—Turn right at the second traffic light after the intersection with Rte. 33 onto King's Highway North. Take first left off King's Highway North onto Woodside Avenue (becomes Woodside Lane). Go .9 Miles to Earthplace.

From Wilton/Ridgefield/Danbury

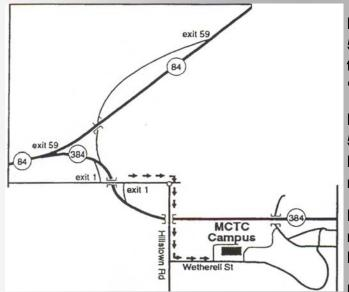
Follow Rte. 7 South to Rte. 33 South. Follow Rte. 33 South for 1.5 Miles to third traffic light after the Merritt Parkway intersection. Turn right onto King's Highway North. To .5 Miles past Two (2) stop signs and three (3) bumps to a right turn onto Woodside Avenue (become Woodside Lane). Go .9 Miles to Earthplace.

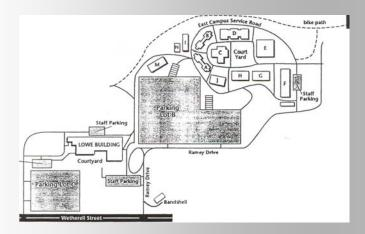
From Easton/Monroe

Follow Rte. 136 South to intersection with Rte. 57 (blinking red light) in Westport. Follow Rte. 57 South for 1.3 miles past three (3) traffic lights, over the Saugatuck River to the traffic light at the intersection with Rte. 33. Go straight onto King's Highway North for .5 miles past two (2) stop signs

Manchester Community—Technical College

60 Bidwell Street, Manchester, CT 06040 (860) 647-6000





Lowe Building (L)

Admissions	East Campus
Campus Police	A-D Classrooms
College Learning Center	D. Instructional Media
College Dining Facilities	Center/TV Studio
Community Services	E Art Depar1mentl
Financial Aid Veteran Affairs	Bookstore
library	F Continuing Education
Program Center	Division
Registrar	G Faculty East
Student Activities	H Faculty West

From Hartford—I-84 East, take exit 59 to I-384, immediately take exit 1, take left onto Spencer St. follow 'From Spencer St' directions.

From Boston I-84 West, take exit 59 onto I-384 to Spencer St, take left, follow 'From Spencer St.' directions.

From I-384 West, take exit 1, take right at light onto Spencer St, follow 'From Spencer St.' directions.

From 291 South, follow direction to VI-384, take Spencer Street, exit, take left, follow 'From Spencer St.' directions.

From Spencer St: Turn right onto Hillstown Rd. at Sunoco Station; take first left onto Wetherell St. (a 4-way stop). First left off Wetherell is West Campus Drive & brings you to lots B & A.

Mass Fire Academy

Department of Fire Services

From Route 128:

Take Route 20 West; follow Route 20 to the intersection of Route 27 in Wayland. Turn right onto Route 27 and continue until Route 27 makes a right toward Maynard. DO NOT TURN RIGHT. Continue straight for approximately three miles and DFS will be on your right.

From Route 290:

Follow 290 to the end (do not take 495 North or South). When you are on the 290 extender... At the second traffic light, take a left onto Route 85. Take a right onto Broad Street (first street on right next to Tuck's GMC Trucks). When you get down toward the bottom of the hill you will note that the bridge is out. There is a detour sign that directs you to take a right onto Wheeler Road just before the bridge. Wheeler Road is a narrow winding road along the river. Take that to the end. You will note that the detour sign directs you to turn left. DO NOT TURN LEFT. Turn Right. This is Forest Ave. Stay on Forest Avenue until the end. You will pass through one set of lights (may be blinking as they are just installing). At the second set of lights take a right. Follow for about 3 miles and you will see us on the left. Brick building. This comes up fast right after a major curve in the road and with a pond on the right.

From Route 495 North:

Take the exit for Route 85 toward Hudson (exit 25) (look for the DFS sign). At the second traffic light, take a left onto Route 85. Take a right onto Broad Street (first street on right next to Tuck's GMC Trucks). When you get down toward the bottom of the hill you will note that the bridge is out. There is a detour sign that directs you to take a right onto Wheeler Road just before the bridge. Wheeler Road is a narrow winding road along the river. Take that to the end. You will note that the detour sign directs you to turn left. DO NOT TURN LEFT. Turn Right. This is Forest Ave. Stay on Forest Avenue until the end. You will pass through one set of lights (may be blinking as they are just installing). At the second set of lights take a right. Follow for about three (3) miles and you will see us on the left. Brick building. This comes up fast right after a major curve in the road and with a pond on the right. (continue on next page)

Mass Fire Academy—(Continued)

From Route 495 South:

Take Route 62 East (exit 26) into Hudson Center. Continue halfway around the rotary and continue on Route 62 East. Continue straight until Route 62 turns left toward Stow. DO NOT TURN LEFT. Continue straight for approximately five miles and DFS will be on your left.` Rowland State Government Center 55 West Main Street Waterbury, CT 06702 Telephone: 203-805-6600 Fax: 203-805-6599

Directions From The West:

Take I-84 east to exit 21 (Meadow Street). Take right onto Meadow Street and go under highway overpass. Take right onto Field Street at traffic light. Continue straight at stop sign on Field Street. Go straight across intersection at traffic light onto Leavenworth Street. Leavenworth Street runs into West Main Street. Rowland State Government Center is on the right at the intersection of Leavenworth Street and West Main Street.

Directions From The East:

Take I-84 West to exit 21 (Field Street). Take right onto Field Street at the bottom of the exit ramp. Go straight across intersection at traffic light onto Leavenworth Street. Leavenworth Street runs into West Main Street. Rowland State Government Center is on the right at the intersection of Leavenworth Street and West Main Street.

Parking:

There is metered street parking and parking garages nearby

The Travelers Education Center **General Directions**

200 Constitution Plaza

Hartford, CT 06103

(860) 277-0917 Reservation Information

(860) 277-0911 Fax

The Travelers Education Center is located at the North end of Constitution Plaza in downtown Hartford, between Market Street and Columbus Boulevard.

Constitution Plaza North Garage:

I-91 South 1. Take exit 32B, Trumbull Street

- Bound: 2. Turn left at light onto Market Street
 - 3. At 3rd light, turn left onto Talcott Street
 - 4. First right to Constitution Plaza North Garage
 - 5. From garage, proceed to Plaza level from elevator
- I-91 North 1. See directions for I-91 South

Bound:

- I-84 East 1. Take exit 50, Main Street
- Bound: 2. At 3rd light, make right onto Market Street
 - 3. At 1st light, turn right onto Kinsley Street
 - 4. Constitution Plaza North garage will be on the left
 - 5. From garage, proceed to Plaza level from elevator

East Campus

Constitution Plaza North located beneath the Education Center. After parking car, take elevators to Plaza Pever ut the Elevation Center is adjacent to garage. Center IV Studio Daily parkers must exit on Kinsley Street \$10.00 per day for Early bird special-Bookstore subject to change. F Continuing Education

- Division
- G..... Faculty East H.... Faculty West
- I Music Building Fitness Center
- J Alumni Auditorium:
- M Athletic Department Classroom
- N..... Locker Rooms

Parking and Building Information University of Connecticut At the Travelers Education Center 200 Constitution Plaza Downtown Hartford

You will be parking in the North Plaza Parking Garage. Directions are attached as a separate email document. When entering the garage on Talcott Street (Clearance is 6`7") you will receive a yellow parking ticket. Please bring this ticket with you. We will validate this for you. Parking is free at this garage only. You will note that some of the parking spaces are reserved. Please do not park in these spaces. Also, please note that the elevator, which brings you up to the Plaza, is located in the South end of the garage (the opposite end of the garage you will be entering on Talcott Street). For your convenience, we recommend parking in the South end of the garage. Once in the elevator, press "P" for Plaza. When you are out of the elevator you will see a lobby through a glass partition (this is 200 Constitution Plaza). Proceed through the glass doors on your right. Take a left on to the Plaza). A few feet ahead of you will be the entrance to 200 Constitution Plaza. Enter here. Stop at the receptionist desk and pick up your pass to enter the building. Just after the lobby (quick left, right, right) you will come to a set of elevators. Please come up to the 5th floor. Once you come out of the elevators take a left, go through the glass doors and take a right. Go all the way down the hallway. Office is the last door (has a UConn logo on it) on your left.

The University of Maryland College Park (Maryland Fire and Rescue Institute)

Continue I-95 South for 10 Miles. Take Exit 27-25 for I-495 West (Silver Spring) - (College Park). Get in your left lane take Exit 25 U.S. Route 1 (College Park). Continue ½ Mile take Exit 25B U.S. Route 1 South is Baltimore Avenue which will take you to the University of Maryland College Park.

OR.....

Continue I-95 South for 8 miles. Take Exit 29A Route 212 East (Beltsville) is Powder Mill Road. Continue for about 1 to 2 Miles and Turn Right onto U.S. Route 1 South is Baltimore Avenue which will take you to the University of Maryland College Park.