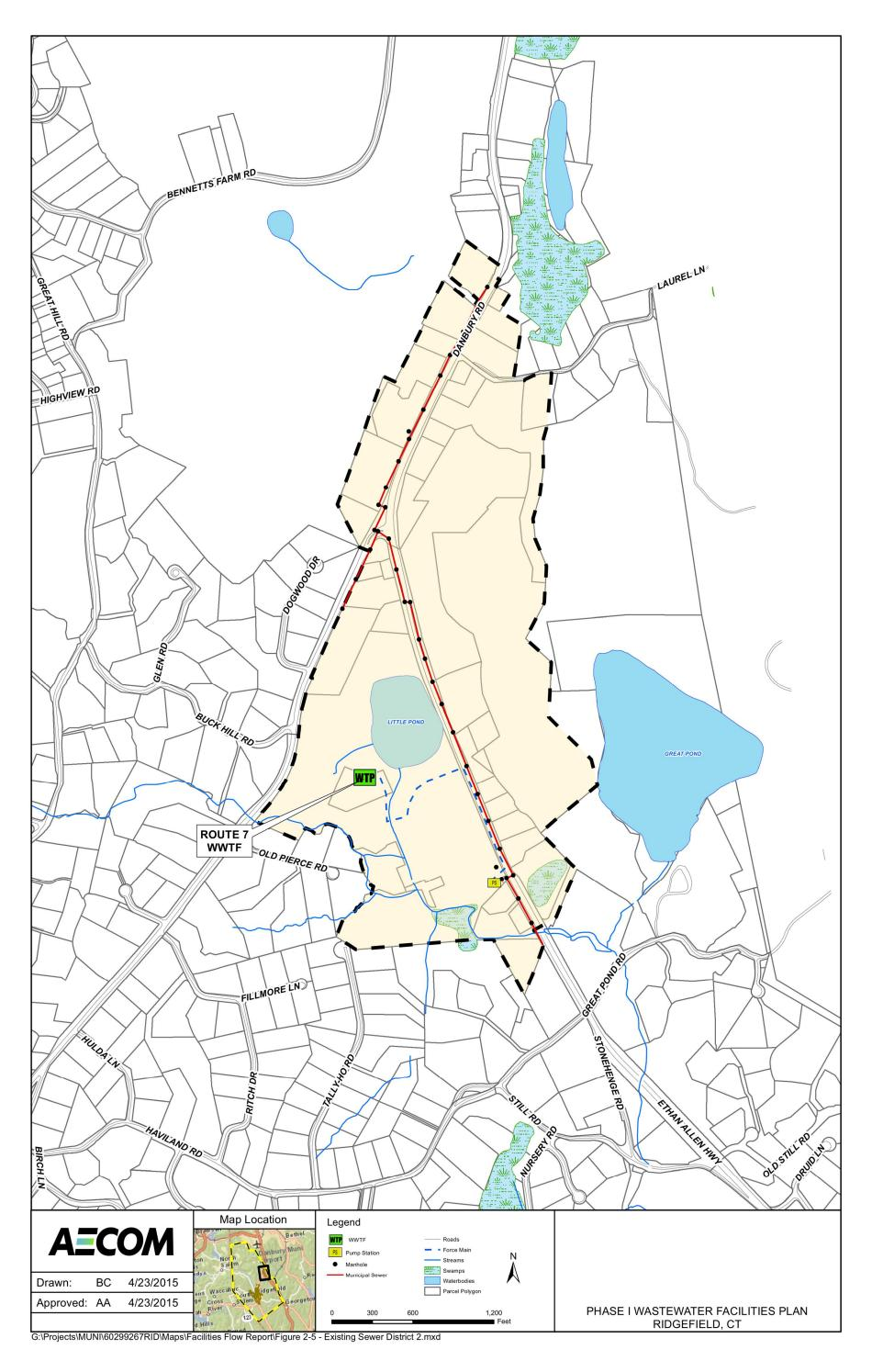


FIGURE 1 - RIDGEFIELD SOUTH STREET WWTF, SEWER DISTRICT 1, AND ADDITIONAL SEWER NEEDS AREAS



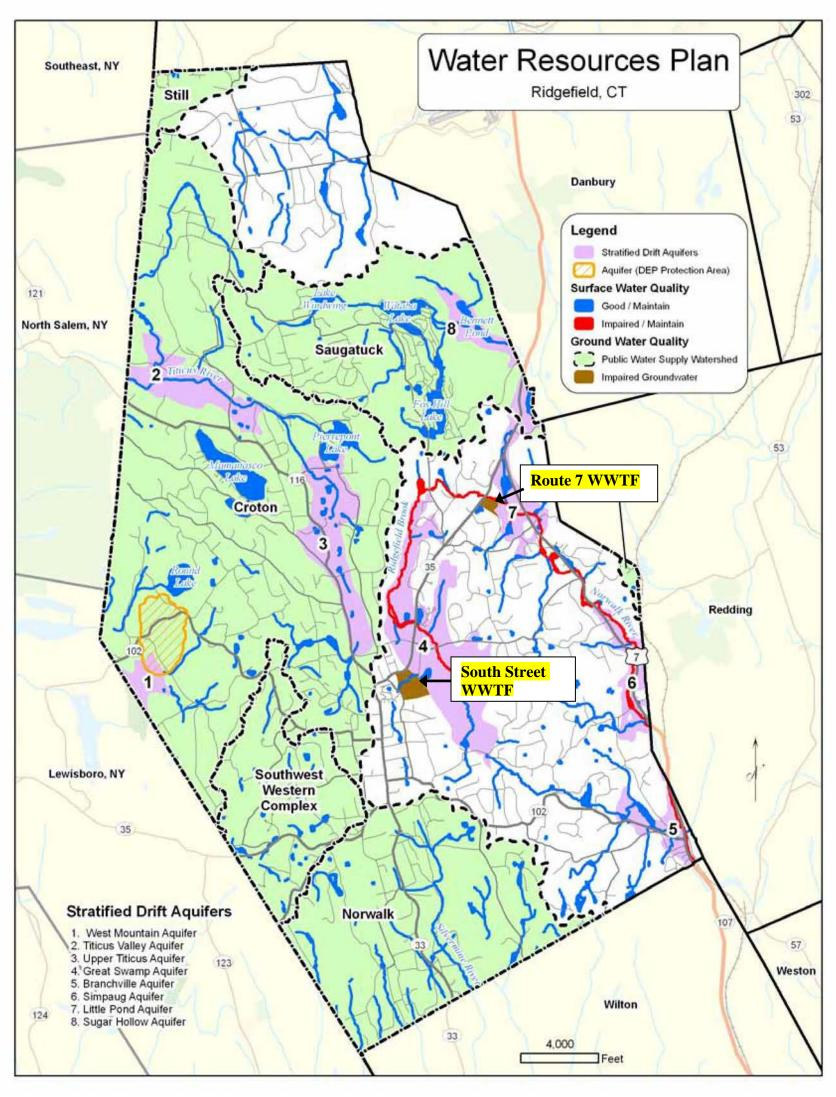
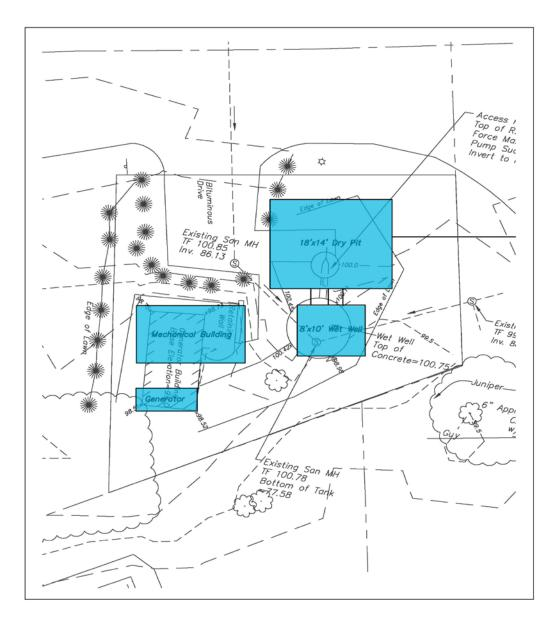


FIGURE 3 - WATER RESOURCES PLAN (FROM RIDGEFIELD'S 2010 PLAN OF CONSERVATION AND DEVELOPMENT)



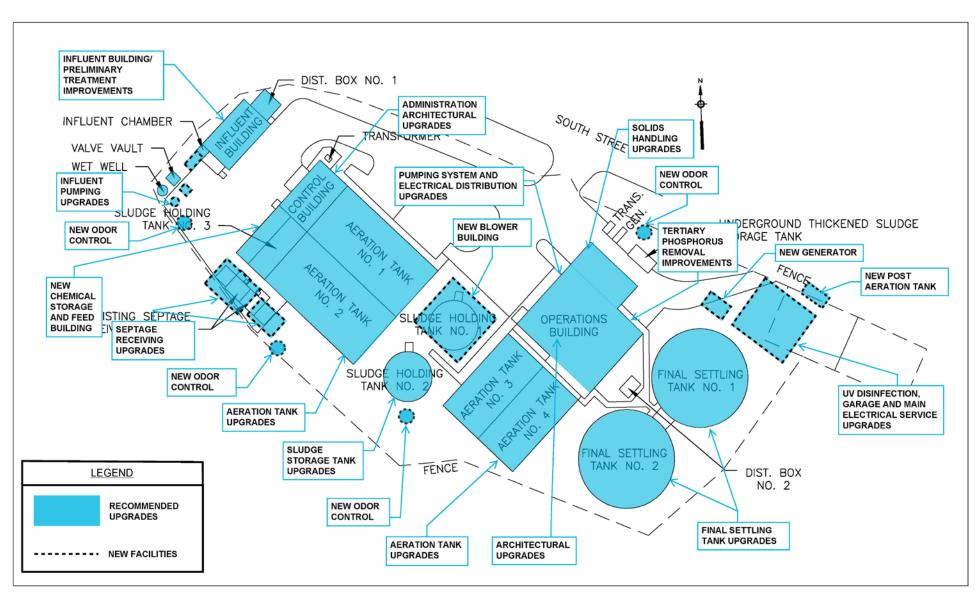


FIGURE 4 - RECOMMENDED REPLACEMENT ROUTE 7 PUMP STATION

FIGURE 5 - RECOMMENDED SOUTH STREET WWTF UPGRADES

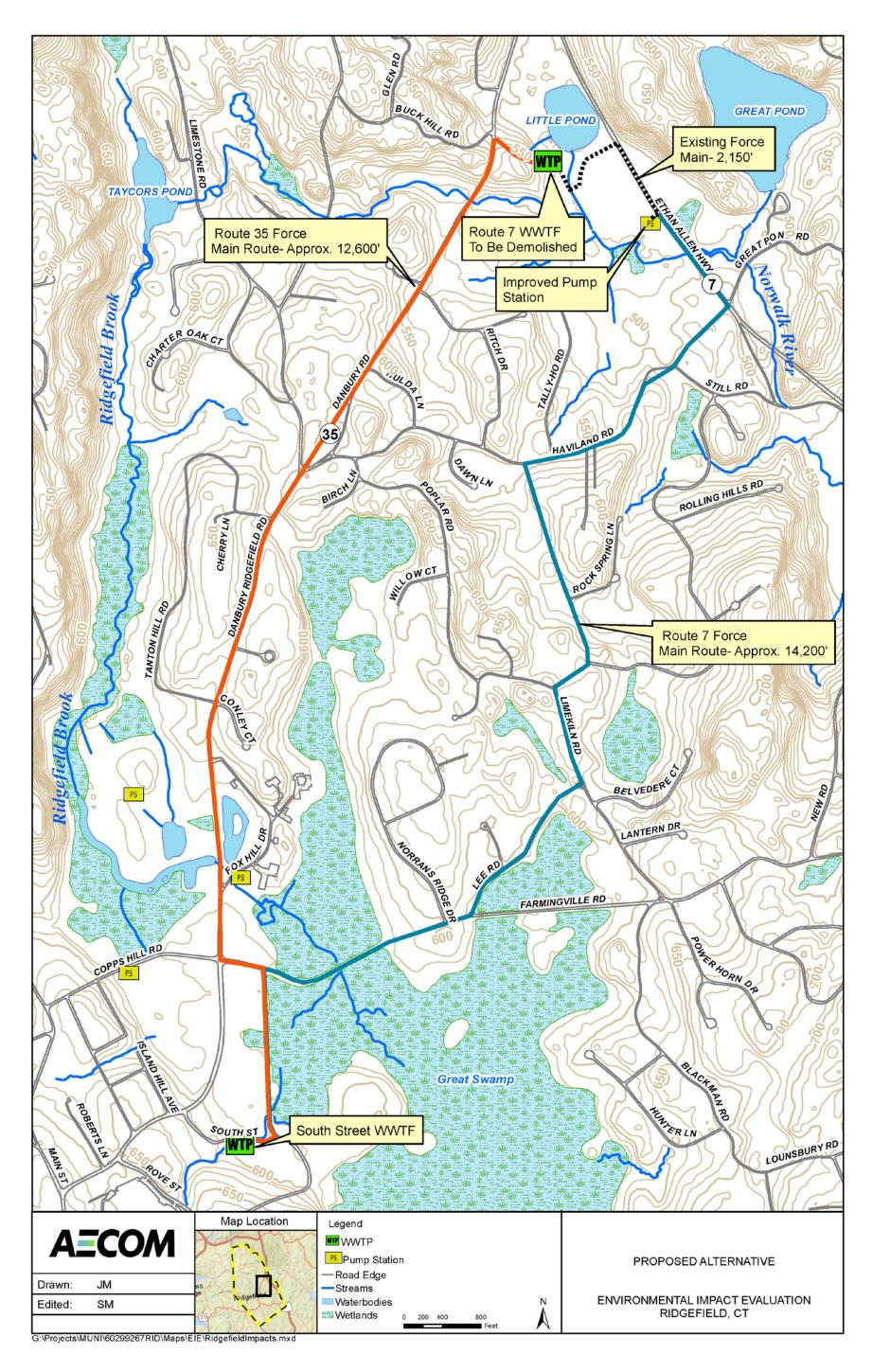


FIGURE 6 - RECOMMENDED RIDGEFIELD WASTEWATER FACILITIES UPGRADES FORCE MAIN ALTERNATIVES

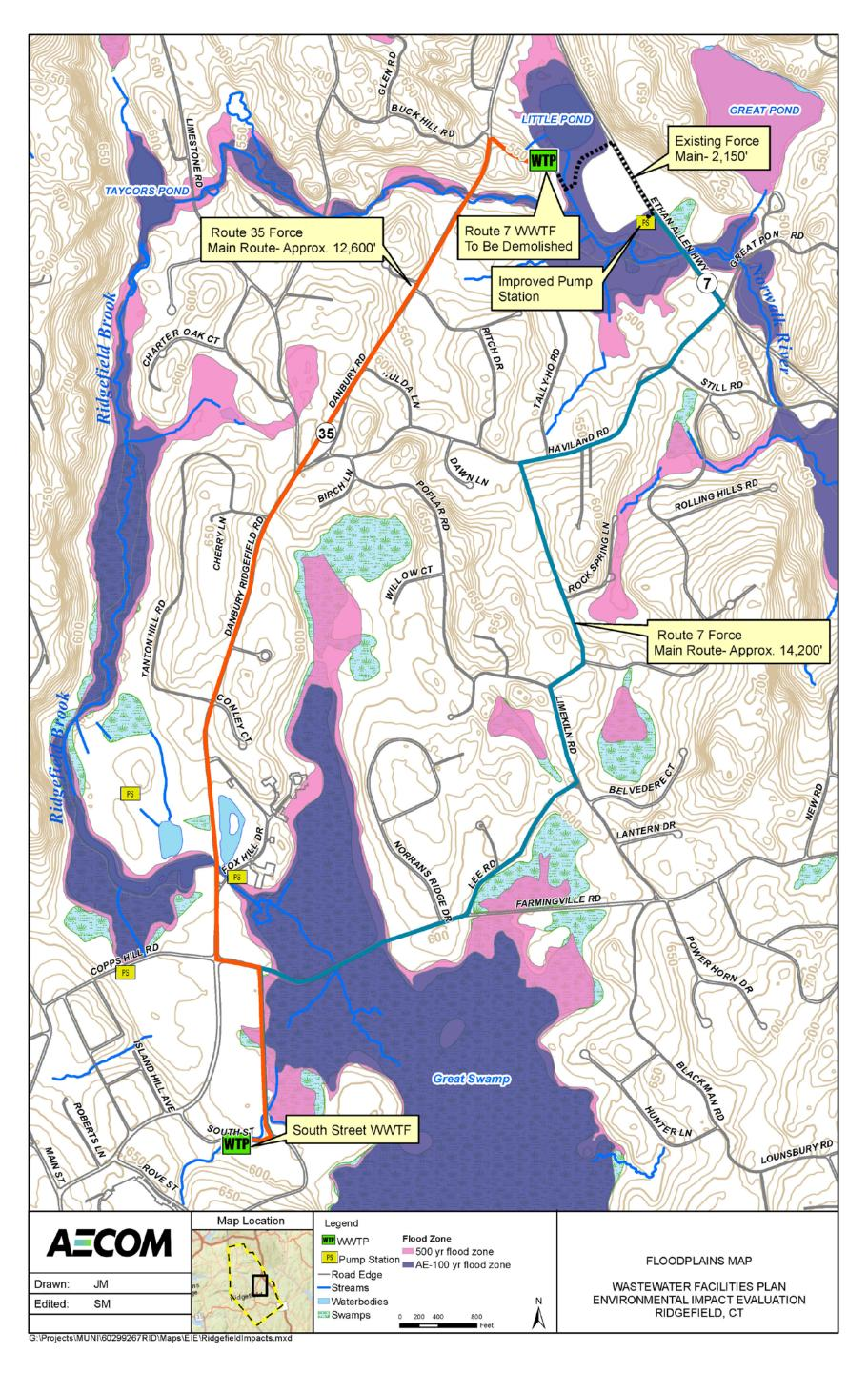


FIGURE 7 - PROJECT AREA FLOODPLAIN MAP (SOURCE: CT DEEP GIS DATA, FEMA DFIRM: MAP 09001C0236F)

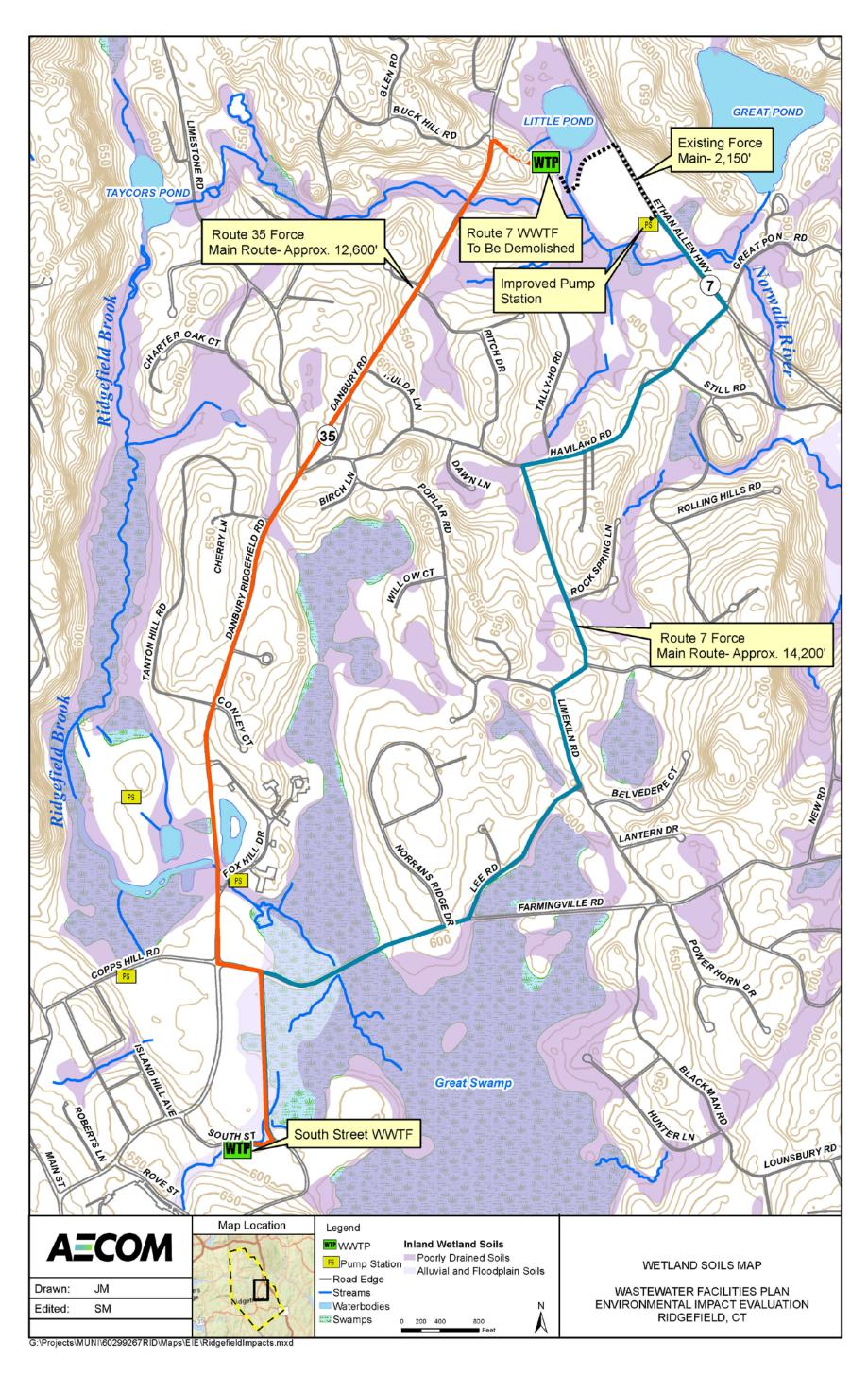


FIGURE 8 - PROJECT AREA MAPPED WETLAND SOILS (SOURCE: CT DEEP GIS DATA, WETLAND SOILS)

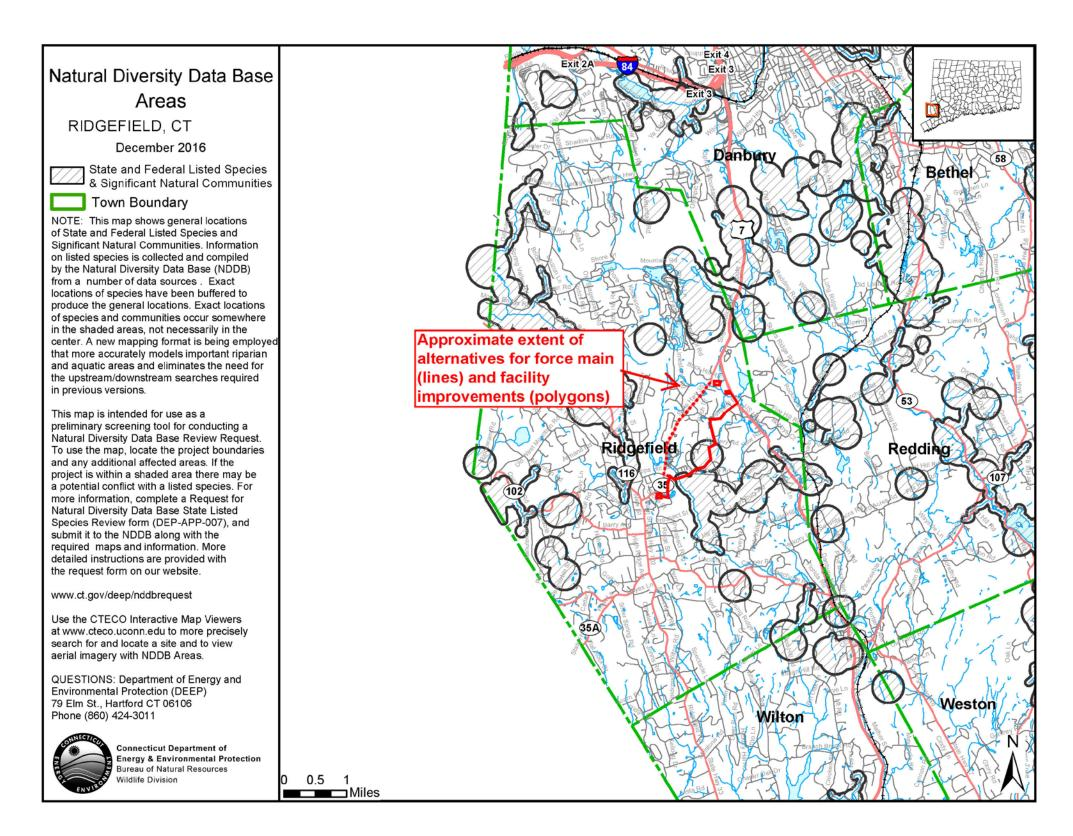


FIGURE 9 – CONNECTICUT NATIONAL DIVERSITY DATA BASE MAP FOR THE TOWN OF RIDGEFIELD WITH SUPERIMPOSED PROJECT AREA (SOURCE: CT DEEP NDDB,

HTTP://WWW.DEPDATA.CT.GOV/NATURALRESOURCES/ENDANGEREDSPECIES/NDDBPDFS.ASP)

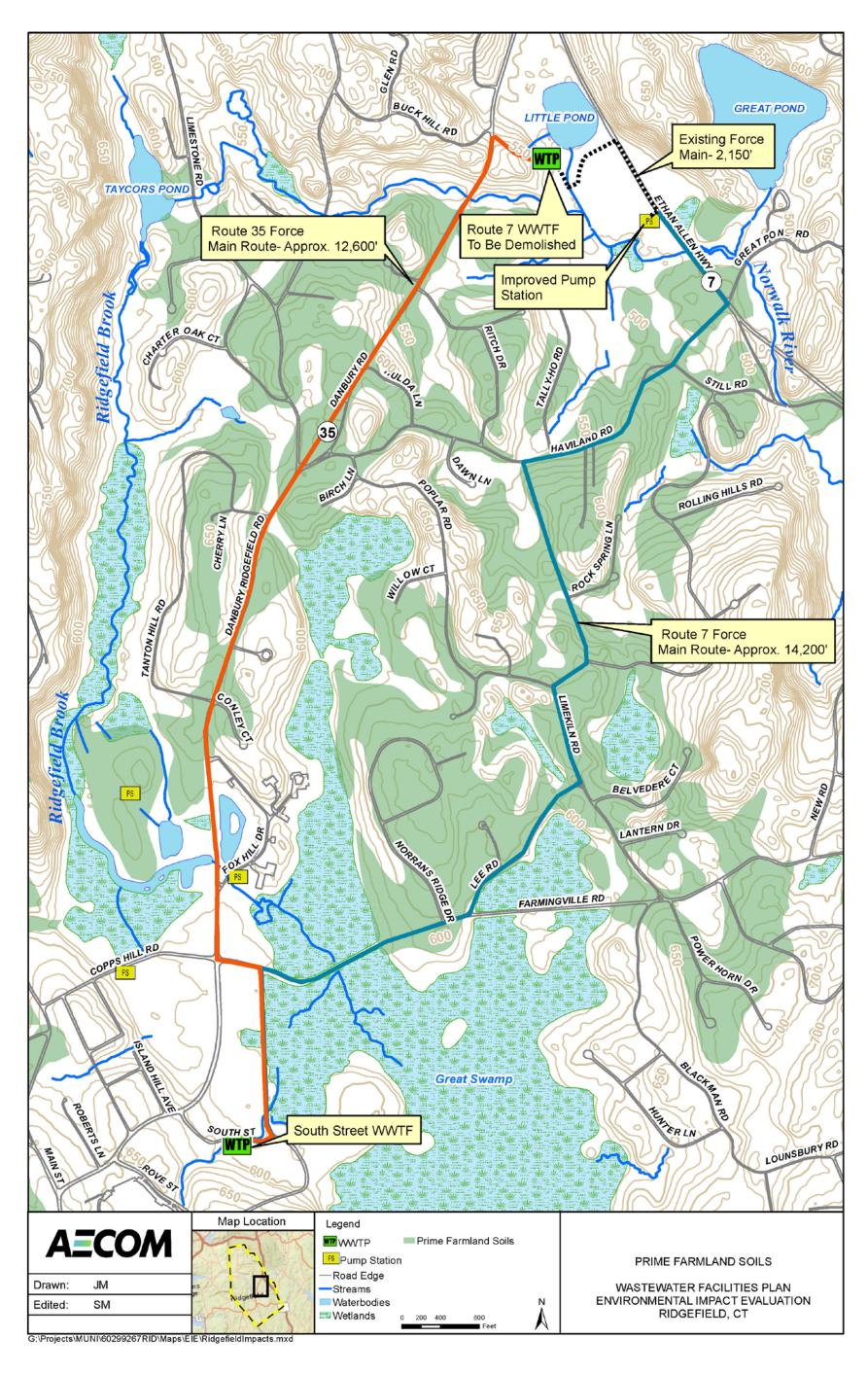


FIGURE 10 - PROJECT AREA PRIME FARMLAND SOILS MAP (SOURCE: CT DEEP GIS DATA, PRIME FARMLAND SOILS)

