# The Connecticut Agricultural Experiment Station

123 Huntington Street New Haven, CT 06511

*June 2, 2023* 





# Amos Lake Preston, CT

Aquatic Vegetation Survey
Water Chemistry
Aquatic Plant Management Options

2022

Summer E. Stebbins Riley S. Doherty Gregory J. Bugbee

Department of Environmental Science & Forestry

The Connecticut Agricultural Experiment Station was founded in 1875. It is chartered by the General Assembly to make scientific inquiries and conduct experiments regarding plants and their pests, insects, soil and water, and to perform analyses for state agencies. Station laboratories are in New Haven and Windsor, and research farms in Hamden and Griswold.



Equal employment opportunity means employment of people without consideration of age, ancestry, color, criminal record (in state employment and licensing), gender identity or expression, genetic information, intellectual disability, learning disability, marital status, mental disability (past or present), national origin, physical disability (including blindness), race, religious creed, retaliation for previously opposed discrimination or coercion, sex (pregnancy or sexual harassment), sexual orientation, veteran status, and workplace hazards to reproductive systems unless the provisions of sec. 46a-80(b) or 46a-81(b) of the Connecticut General Statutes are controlling or there are bona fide occupational qualifications excluding persons in one of the above protected classes. To file a complaint of discrimination, contact Dr. Jason White, Director, The Connecticut Agricultural Experiment Station, 123 Huntington Street, New Haven, CT 06511, (203) 974-8440 (voice), or Jason.White@ct.gov (e-mail). CAES is an affirmative action/equal opportunity provider and employer. Persons with disabilities who require alternate means of communication of program information should contact the Chief of Services, Michael Last at (203) 974-8442 (voice), (203) 974-8502 (FAX), or Michael.Last@ct.gov (e-mail).

# **Table of Contents**

Introduction:	4
Objectives:	5
Materials and Methods:	6
Aquatic Plant Surveys and Mapping:	6
Water Analysis:	7
Results and Discussion:	8
General Aquatic Plant Surveys and Transects:	8
Water Chemistry:	12
Conclusions:	15
Acknowledgments:	15
Funding:	15
References:	16
Appendix	18
Invasive Plant Descriptions	19
Previous Years Aquatic Plant Survey Maps	22
Transect Data	26

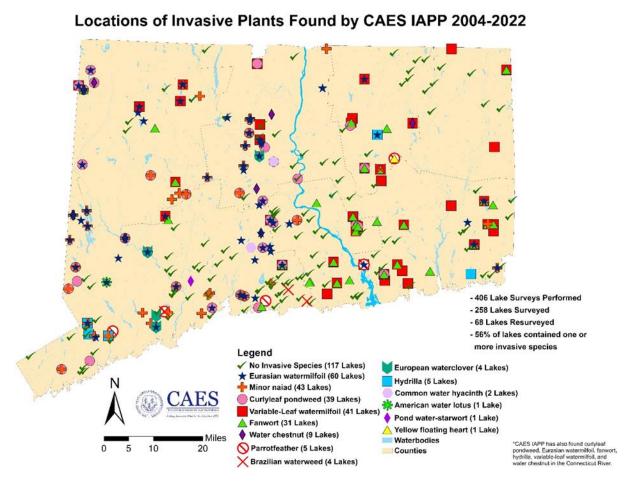


Figure 1. Locations of invasive aquatic plants found by CAES IAPP from 2004 - 2022.

#### **Introduction:**

Since 2004, the Connecticut Agricultural Experiment Station (CAES) Invasive Aquatic Plant Program (IAPP) has surveyed or resurveyed aquatic vegetation and monitored the water chemistry of nearly 300 Connecticut lakes, ponds, and rivers (Figure 1). Approximately 56% of the lakes and ponds contain invasive (non-native) plant species that can cause rapid deterioration of aquatic ecosystems, recreational opportunities, and real estate values. The presence of invasive species is related to water chemistry, public boat launches, random events, and climate change (Rahel and Olden, 2008). CAES IAPP provides an online database where stakeholders can view digitized vegetation maps, detailed transect data, temperature and dissolved

oxygen profiles, and water test results for clarity, pH, alkalinity, conductivity, total phosphorus, and total nitrogen (portal.ct.gov/caes-iapp). This information allows citizens, government officials, and scientists to view past conditions, compare them with current conditions, and make educated management decisions. In 2022, CAES IAPP performed the fourth survey of Amos Lake and updated the CAES IAPP database.

Amos Lake is a 112-acre waterbody located in Preston, CT. A public state boat ramp is located along the middle of the western shoreline. There is an 8 MPH limit with no water-skiing except for June 15 to the first Sunday after Labor Day between 11am and 6pm. A campground with lake access is located at the southern end of the lake, while various homes are scattered around much of the remaining shoreline. It has a maximum depth of approximately 45 feet and an average depth of about 20 feet

Nuisance aquatic vegetation in Amos Lake has been actively managed by The Pond and Lake Connection since 2021. On August 31, 2021, a total of four acres of Amos Lake was treated with ProcellaCOR EC at a rate of 3-4 PDU/acre ft for variable-leaf watermilfoil, following all guidelines from CT DEEP. On June 27, 2022, 9.5 acres of Amos Lake was treated again with ProcellaCOR EC at the same rate.

## **Objectives:**

- Perform a fourth survey of Amos Lake for aquatic vegetation and quantify water chemistry. Previously surveyed by CAES IAPP in 2006, 2013, and 2018.
- Compare with previous surveys and add vegetation maps and water chemistry information to the CAES IAPP website.
- o Update aquatic plant management options.
- Provide a report to the Amos Lake Association

#### Materials and Methods:

Aquatic Plant Surveys and Mapping:

We surveyed Amos Lake for aquatic vegetation on August 23 & 24, 2022. The survey utilized methods established by CAES IAPP. Surveys were conducted from 16 and 18-foot motorized boats traveling over areas that supported aquatic plants (Figure



Figure 2. Performing visual aquatic plant survey.

2). Plant species were recorded based on visual observation or collections with a long-handled rake or grapple. Lowrance Hook 5 and HDS 5 sonar systems ground truthed with grapple tosses were used to identify vegetated areas in deep water. Quantitative information on plant abundance was obtained by resurveying 12 transects that were initially positioned perpendicular to the shoreline in 2006. Transect locations represented the variety of habitats in the lake. Transects were located using a Trimble® R1 GNSS global positioning system with sub-meter accuracy. Sampling data points were taken along each transect at points 0, 5, 10, 20, 30, 40, 50, 60, 70, and 80 m from the shore. We measured depth with a rake handle, drop line, or digital depth finder, and sediment type was estimated. Abundances of species present at each point were ranked on a scale of 1 - 5 (1 = very sparse,  $2 = \frac{1}{2}$ sparse, 3 = moderately abundant, 4 = abundant, 5 = very abundant). When field identifications of plants were questionable, samples were brought back to the lab for review using the taxonomy of Crow and Hellquist (2000a, 2000b). One specimen of each species collected was dried and mounted in the CAES IAPP aquatic plant herbarium. Digitized mounts can be viewed online (portal.ct.gov/caes-iapp).

Plant species are referred to by common name in the text of this report. Scientific names can be found in Table 1. We post-processed the GPS data in Pathfinder® 5.85 (Trimble Navigation Limited, Sunnyvale, CA) and then imported it into ArcGIS® Pro 3.0.3 (ESRI Inc., Redlands, CA). Data were then overlaid onto recent high-resolution aerial imagery for the continental United States made available by the USDA Farm Services Agency.

#### Water Analysis:

Water was analyzed from a deep part of the lake (approximately 33 feet) in the same place



Figure 3. Checking water clarity with Secchi disk.

as our previous surveys. Water temperature and dissolved oxygen were measured 1.5 feet beneath the surface and at 3-foot intervals to the bottom. Water was tested for temperature and dissolved oxygen using an YSI 58° meter. Water clarity was measured by lowering a six-inch diameter black and white Secchi disk into the water and determining to what depth it could be viewed (Figure 3).

Water samples for pH, alkalinity, conductivity, total phosphorus, and total nitrogen testing were obtained from 1.5 feet beneath the surface and 1.5 feet above the bottom. The samples were stored at 38°F until testing. A Fisher AR20° meter was used to determine pH and conductivity, and alkalinity (expressed as mg/L CaCO<sub>3</sub>) was quantified by titration with 0.016 N H<sub>2</sub>SO<sub>4</sub> to an end point of pH 4.5. We determined total phosphorus using the ascorbic acid method preceded by digestion with potassium persulfate (APHA, 1995). Phosphorus was quantified using a Milton Roy Spectronic 20D° spectrophotometer with a light path of 2 cm and a wavelength of 880 nm. Total Nitrogen was determined with a O-I Analytical 080® Total Organic Carbon Analyzer.

Table 1. Plants present in Amos Lake during CAES IAPP surveys in 2006, 2013, 2018, and 2022. Present indicates the species was present in the lake while Frequency of Occurrence (FOQ) indicates presence of a species on transects.

8	А	mos L	ake	(a) - 2	Št		100	15	(e)
Species (inva	sives in bold)	20	006	20	13	20	18	20	22
Common Name	Scientitic Name	Present	FOQ (%/point)	Present	FOQ (%/point)	Present	FOQ (%/point)	Present	FOQ (%/point)
Arrowhead	Sagittaria species	X	4.2%	X	0.8%	X	8.3%	X	2.5%
Berchtold's pondweed	Potamogeton berchtoldii							X	2.5%
Bur-reed	Sparganium species	1100	7000000					X	0.8%
Common bladderwort	Utricularia macrorhiza	X	2.5%	X	3.3%	X	8.3%		
Coontail	Ceratophyllum demersum	X	0.8%					X	0.8%
Eelgrass	Vallisneria americana	X	5.0%	X	4.2%	X	9.2%	X	10.0%
Eurasian watermilfoil	Myriophyllum spicatum							X	0.0%
Golden hedge-hyssop	Gratiola aurea			X	0.0%	X	0.0%		100000000000000000000000000000000000000
Great duckweed	Spirodela polyrhiza							X	1.7%
Humped bladderwort	Utricularia gibba	X	0.8%	X	2.5%	X	12.5%		
Large-leaf pondweed	Potamogeton amplifolius					X	20.0%	X	9.2%
Leafy pondweed	Potamogeton foliosus	X	0.0%	X	0.0%	1000		700	
Little floating heart	Nymphoides cordata	A 5-		X	0.8%			X	0.0%
Mudmat	Glossostigma cleistanthum	X	4.2%	X	1.7%	X	3.3%	X	3.3%
Pickerelweed	Pontederia cordata			X	0.0%	X	2.5%	X	0.8%
Primrose-willow	Ludwigia species			X	0.8%	5.5)	-11-11-	17.5	
Purple bladderwort	Utricularia purpurea	X	2.5%	X	1.7%	Х	7.5%		
Quillwort	Isoetes species	X	0.8%	X	0.0%				
Ribbon-leaf pondweed	Potamogeton epihydrus	X	0.0%		10000				
Robbins' pondweed	Potamogeton robbinsii	X	36.7%	X	46.7%	X	53.3%	X	49.2%
Slender naiad	Najas flexilis	X	0.8%	X	0.0%			X	1.7%
Slender watermilfoil	Myriophyllum tenellum	X	2.5%	X	0.8%	X	0.0%	X	1.7%
Small pondweed	Potamogeton pusillus		2.070		0.0.0	X	0.0%	- "	
Snailseed pondweed	Potamogeton bicupulatus	X	0.8%	X	0.0%	X	2.5%		
Spikerush	Eleocharis species		0.070	X	2.5%	X	0.0%	X	0.0%
Spotted pondweed	Potamogeton pulcher	X	4.2%	X	6.7%	X	1.7%	X	7.5%
Swamp loosestrife	Decodon verticillatus	X	1.7%	X	0.0%	X	0.8%	X	3.3%
Variable pondweed	Potamogeton gramineus	X	1.7%	X	0.8%	X	1.7%	X	3.3%
Variable-leaf watermilfoil	Myriophyllum heterophyllum	X	0.8%	x	0.8%	x	20.8%		3.370
Watershield	Brasenia schreberi	X	1.7%	X	5.0%	x	5.0%	X	0.0%
Waterwort	Elatine species	^	1.770	X	0.0%	_^	3.070	^	0.070
Water starwort	Callariche species			x	0.0%				
White water lily	Nymphaea odorata	X	11.7%	x	17.5%	X	33.3%	X	30.8%
Yellow water lily	Nuphar variegata	X	0.0%	x	4.2%	x	9.2%	x	10.0%
		21	18		17	21	9.2%	21	17
Total Species Richness	34	20	2 07	26 25	10000	20	17.00		A
Total Native Species Richnesss	32		17		16		16	20	17
Total Invasive Species Richness	2	1	1	1	1	1	1	1	0

#### **Results and Discussion:**

General Aquatic Plant Surveys and Transects:

In 2022, Amos Lake was home to a diverse aquatic plant community comprising 20 native species and one invasive (Eurasian watermilfoil) (Table 1). Much of the lake is too deep for plants to grow; however, most of the area at depths less than 10 feet contained dense vegetation (Figure 4). Eurasian watermilfoil was found for the first time in one location. It was hand pulled by the CAES IAPP surveyors and hopefully will not reappear. Invasive variable-leaf watermilfoil was not found in

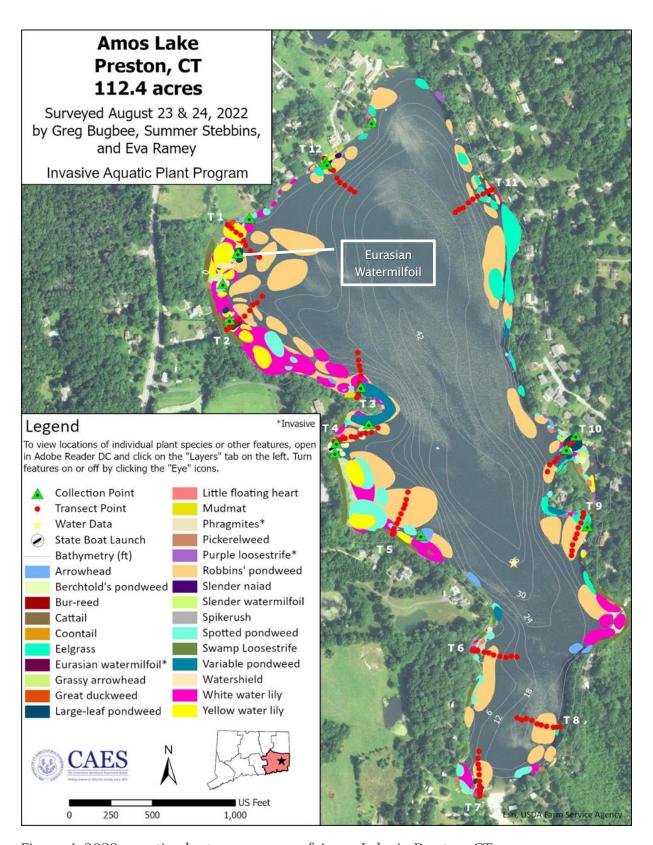


Figure 4. 2022 aquatic plant survey map of Amos Lake in Preston, CT.

2022 likely due to the ProcellaCOR® treatments in 2021 and 2022. Phragmites and purple loosestrife, two invasive wetland species, were observed inshore from the lake. Because they are not true aquatic plants, they are not included in our aquatic plant analysis. Waterlilies and other emersed vegetation were common along the shoreline as well as eelgrass



Figure 5. Water lilies and pondweeds mixed with a filamentous alga (*Lyngbia* sp.).

and Robbins' pondweed. Detailed information on all the native plants is beyond the scope of this report but is available at USDA "About PLANTS" (<a href="https://plants.usda.gov/about\_plants.html">https://plants.usda.gov/about\_plants.html</a>). In 2022, many of the vegetated areas were covered with lyngbya, a filamentous alga (Figure 5).

Native species found in 2022 were likely influenced by the 2021 and 2022 ProcellaCOR® treatments. Found in all four CAES IAPP surveys (2006, 2013, 2018, 2022) include arrowhead, eelgrass, mudmat, Robbins' pondweed, slender watermilfoil, spotted pondweed, swamp loosestrife, variable pondweed, watershield, white water lily, and yellow water lily. Species gained since our 2018 survey and therefore after the ProcellaCOR® treatments were Berchtold's pondweed, burweed, coontail, great duckweed, little floating heart, and slender naiad. Species lost since 2018 include common bladderwort, golden hedge-hyssop, humped bladderwort, purple bladderwort, small pondweed, and snailseed pondweed. Vegetation did not occur as consistently around the shoreline as in 2018, but abundance in the coves was similar. Many coves had a heavy abundance of emergent vegetation such as

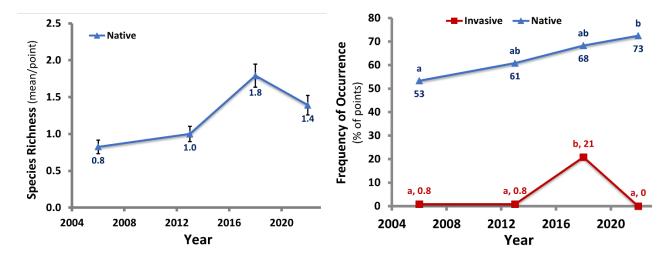


Figure 6. Native species richness (left) and frequency of occurrence (FOQ) of native and invasive aquatic plants (right) on transects in Amos Lake in 2006, 2013, 2018, and 2022.

white and yellow water lily along with lyngbya which can be undesirable for swimmers and boaters (Figure 5). The CAES IAPP website contains digitized survey maps where individual plant layers can be viewed separately (portal.ct.gov/caes-iapp).

Comparisons of our frequency of occurrence (FOQ) transect data from each survey year found a consistent increase in total occurrence of native species, and a decrease in invasive species from 2018 to 2022 (Figure 6, right). Occurrence of native species on transects was the highest in 2022 at 73% with a steady increase from the low of 53% in 2006. The difference from 2006 to 2022 was statistically significant. 2022 was the first year that no invasive species were found on transects. This is likely due to the ProcellaCOR® treatments selectively removing Eurasian watermilfoil and allowing native species to fill the void. As in our previous survey, Robbins' pondweed was the most frequently found native species with an FOQ of 49% (Table 1). Other commonly found plants were white water lily (31%), eelgrass (10%), yellow water lily (10%), and large-leaf pondweed (9%). The most notable difference in native species from survey years is the complete absence of all bladderwort species in 2022. Common bladderwort, humped bladderwort, and purple bladderwort were all found in 2018, but not in 2022. This is likely caused by sensitivity to ProcellaCOR®.

Species richness refers to the average number of species per transect point. A higher species richness indicates more species found. Since only one invasive species was found in each survey year, species richness was only calculated for native species. Overall species richness of native species was 1.4 in 2022 compared to 1.8 in 2018, which was not statistically significant (Figure 6, left).

#### Water Chemistry:

CAES IAPP has found that the occurrence of invasive plants in lakes can be attributed to specific water chemistries (June-Wells et al. 2013). For instance, lakes with higher alkalinities and conductivities are more likely to support Eurasian watermilfoil, minor naiad, and curlyleaf pondweed while lakes with lower values support fanwort and vari-

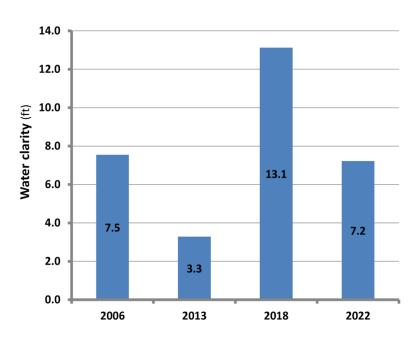


Figure 7. Water clarity in Amos Lake during CAES IAPP surveys.

able-leaf watermilfoil. Water clarity in Connecticut's lakes ranges from 1-33 feet with an average of 7 feet (CAES IAPP, 2023). Amos Lake had a water clarity of 7 feet in 2022 compared to 13 ft in 2018, 3 feet in 2013, and 8 feet in 2008 (Figure 7). Differences among years may be attributed to natural variation and decaying plants from the 2021 and 2022 herbicide treatments that can increase tannins and promote algae. In all survey years, the summer thermocline began at a depth of around 12 feet. Dissolved oxygen responded similarly, with highly oxygenated water above the thermocline and a rapid depletion to near 0 mg/L below.

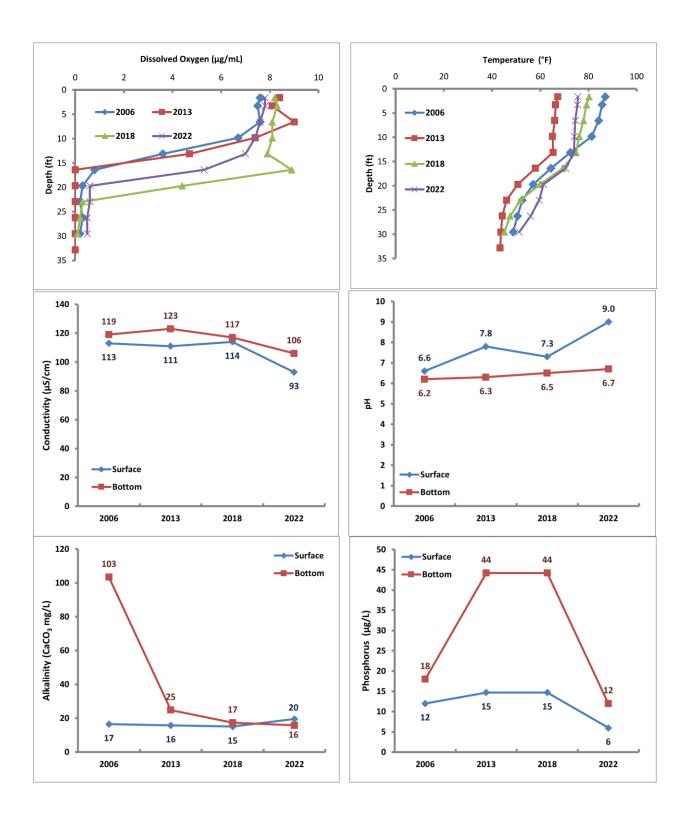


Figure 8. Water chemistry for Amos Lake in 2006, 2013, 2018, and 2022.

Amos Lake's surface pH ranged from 6.7 in 2006 to 9.0 in 2022. The increase could be related to a daytime reduction in carbonic acid associated with photosynthesizing algae/cyanobacteria promote by plant decay. Bottom water pH ranged from 6.2 - 6.7 throughout the years which is considered stable. Amos Lake's surface alkalinity has also remained stable from 2006 - 2022 falling within a narrow range of 17 - 20 mg/L CaCO<sub>3</sub>. This is relatively low for Connecticut lakes which can range as high as >170 mg/L CaCO₃ (CAES IAPP, 2023). Low alkalinity waterbodies are more prone to pH change due to outside influences such as watershed activities and acid rain. Conductivity is an indicator of dissolved ions that come from natural and man-made sources (mineral weathering, organic matter decomposition, fertilizers, septic systems, road salts, etc.). Connecticut waterbodies have conductivities that range from 50 -250 µS/cm. Amos Lake's conductivity of 93 µS/cm at the surface and 106 µS/cm at the bottom in 2022 was lower than in our previous surveys. This may be caused by removal of ions by the increased vegetation, less road salts, or other factors. Amos Lake's low alkalinity and conductivity suggests it is most suitable for variable-leaf watermilfoil and less so for Eurasian watermilfoil. This could limit the spread of the Eurasian watermilfoil found in the one location in 2022 and promote regrowth of variable watermilfoil.

A key parameter used to categorize a lake's trophic state is phosphorus (P) in the water column. High levels of P can lead to nuisance or toxic algal blooms (Frink and Norvell 1984, Wetzel 2001). Rooted macrophytes are less dependent on P from the water column as they obtain most of their nutrients from the hydrosoil (Bristow and Whitcombe 1971). Lakes with P levels from 0 - 10  $\mu$ g/L are considered nutrient-poor or oligotrophic. When P concentrations reach 15 - 25  $\mu$ g/L, lakes are classified as moderately fertile or mesotrophic and when P reaches 30 - 50  $\mu$ g/L they are considered fertile or eutrophic (Frink and Norvell, 1984). Lakes with P concentrations >50  $\mu$ g/L are categorized as extremely fertile or hypereutrophic. Amos Lake's P concentration in 2022 was 6  $\mu$ g/L at surface and 12  $\mu$ g/L near the bottom. Although this suggests an oligotrophic condition removal of P by vegetation and algae

particularly in dry years such as 2022 can skew data (Figure 8). We tested total nitrogen (TN) for the first time in 2022 and found 625  $\mu$ g/L the surface and 691  $\mu$ g/L near the bottom. Although nitrogen is likely less limiting to the growth of aquatic plants and algae compared to terrestrial plants, it may play a role in lake productivity. Frink and Norvell (1984) found TN in Connecticut lakes ranged from 193 - 1830  $\mu$ g/L and averaged 554  $\mu$ g/L.

#### Conclusions:

In 2022, after the two treatments of ProcellaCOR, no variable-leaf watermilfoil was found in the lake. Although changes in native species occurred such as the reduction in bladderworts, 20 species were observed in 2022 which is similar the number found in 2006, 2013, and 2018. Invasive Eurasian watermilfoil was found in one location in 2022 and was hand-pulled. Most of the coves contained a heavy abundance of waterlilies at the surface with Robbins' pondweed underneath. Lyngbya, a filamentous alga, was found frequently throughout the lake and can be undesirable for swimmers and boaters. Aquatic plant monitoring should continue to ensure a resurgence of variable-leaf watermilfoil is avoided and Eurasian watermilfoil does not become a problem.

## **Acknowledgments:**

The technical assistance of Emily Pysh, Eva Ramey, Roslyn Reeps, Jordan Wostbrock, and Samantha Wysocki is gratefully acknowledged.

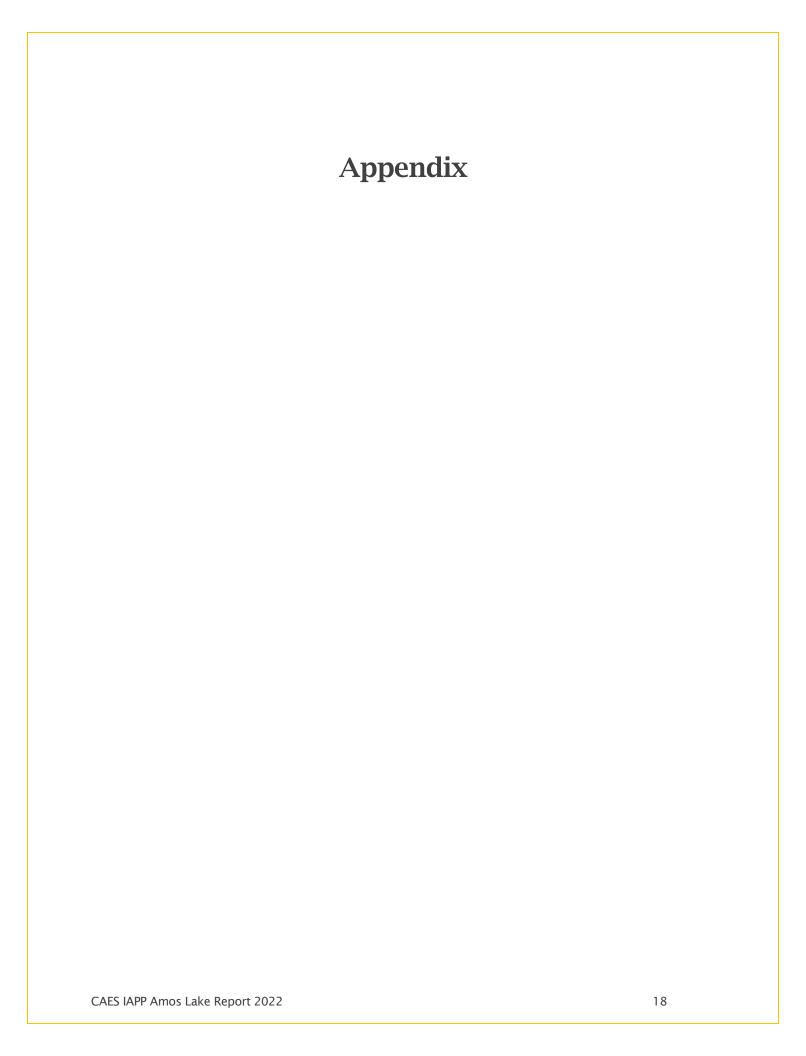
## **Funding:**


This project was funded through grants from the Amos Lake Association the Control of Aquatic Invasive Species administered by the Connecticut Department of Energy and Environmental Protection (DEEP), and the United States Department of Agriculture under Hatch CONH00783.

#### **References:**

- American Public Health Association. 1995. Standard methods for the examination of water and wastewater. 19th ed. American Public Health Association, 1015 Fifteenth St. NW Washington, DC 2005. 4:108-116.
- Bristow JM and Whitcombe M. 1971. The role of roots in the nutrition of aquatic vascular plants. Amer. J. Bot., 58:8-13.
- CAES IAPP. 2023. The Connecticut Agricultural Experiment Station Invasive Aquatic Plant Program (CAES IAPP). Retrieved January 26, 2023. <a href="https://portal.ct.gov/caes-iapp">https://portal.ct.gov/caes-iapp</a>.
- Connecticut Department of Environmental Protection (CT DEP). 2005. Nuisance
  Aquatic Vegetation Management: A Guidebook. Pesticide Management Program, 79 Elm St. Hartford, CT 06106-5127. <a href="https://portal.ct.gov/-/me-dia/DEEP/pesticides/Certification/Supervisor/aweedspdf.pdf?la=en">https://portal.ct.gov/-/me-dia/DEEP/pesticides/Certification/Supervisor/aweedspdf.pdf?la=en</a>
- Cooke GD, Welch EB, Peterson SA and Nichols SA. 2005. Restoration and Management of Lakes and Reservoirs. Boca Raton, FL. Taylor and Francis Group LLC.
- Crow GE, Hellquist CB. 2000a. Aquatic and Wetland Plants of Northeastern North America. Volume One Pteridophytes, Gymnosperms, and Angiosperms: Dicotyledons. Madison, Wisconsin. The University of Wisconsin Press. 480 pp.
- Crow GE, Hellquist CB. 2000b. Aquatic and Wetland Plants of Northeastern North America. Volume Two Angiosperms: Monocotyledons. Madison, Wisconsin. The University of Wisconsin Press. 400 pp.
- Frink CR and Norvell WA. 1984. Chemical and physical properties of Connecticut lakes. Conn. Agric. Exp. Sta. Bull. 817.
- June-Wells MF, Gallagher J, Gibbons JA, Bugbee GJ. 2013. Water chemistry preferences of five nonnative aquatic macrophyte species in Connecticut: A preliminary risk assessment tool. Lake and Reservoir Management. 29:303-316.

- Rahel FJ, Olden JD, 2008. Assessing the Effects of Climate Change on Aquatic Invasive Species. Conservation Biology. 22(3):521-533.
- State Board of Fisheries and Game Lake and Pond Survey Unit. 1959. A Fishery Survey of Lakes and Ponds of Connecticut. Report No.1. State Board of Fisheries and Game. 395 pp.
- Wetzel RG. 2001. Limnology: Lake and River Ecosystems 3rd ed. Academic Press, San Diego, CA. http://www.academicpress.com.





# Myriophyllum heterophyllum

#### Common names:

Variable-leaf watermilfoil Variable watermilfoil Two-leaf watermilfoil

#### Origin:

Southern United States

#### Key features:

Plants are submersed

Stems: Dark brown stems extend to the water's surface and spread to form large mats

Leaves: Triangular with  $\leq$  11 pairs of leaflets. Leaves are dissected and whorled (4-6 leaves/whorl) resulting in a feathery appearance with leaf whorls < 1 inch apart giving it a ropy appearance

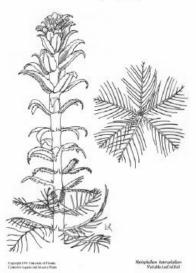
Flowers: Inflorescence spike 2-14 inches (5-35 cm) long extend beyond the water's surface with flowers in whorls of four with reddish petals


Fruits/Seeds: Fruits are almost round, with a rough

Reproduction: Fragmentation and seeds

### Easily confused species:

Eurasian watermilfoil: Myriophyllum spicatum Low watermilfoil: Myriophyllum humile













# Myriophyllum spicatum

#### Common name:

Eurasian watermilfoil

#### Origin:

Europe and Asia

#### **Key features:**

Plants are submersed

**Stems:** Stem diameter below the inflorescence is

greater with reddish stem tips

**Leaves:** Leaves are rectangular with ≥ 12 pairs of leaflets per leaf and are dissected giving a feathery appearance, arranged in a whorl, whorls are 1 inch (2.5 cm) apart

**Flowers:** Small pinkish male flowers that occur on reddish spikes, female flowers lack petals and sepals and have 4 lobed pistil

**Fruits/Seeds:** Fruit are round 0.08-0.12 inches (2-3 mm) and contain 4 seeds

Reproduction: Fragmentation and seeds


#### Easily confused species:

Variable-leaf watermilfoil: *Myriophyllum heterophyllum* Low watermilfoil: *Myriophyllum humile* Northern watermilfoil: *Myriophyllum sibiricum* Whorled watermilfoil: *Myriophyllum verticillatum* 







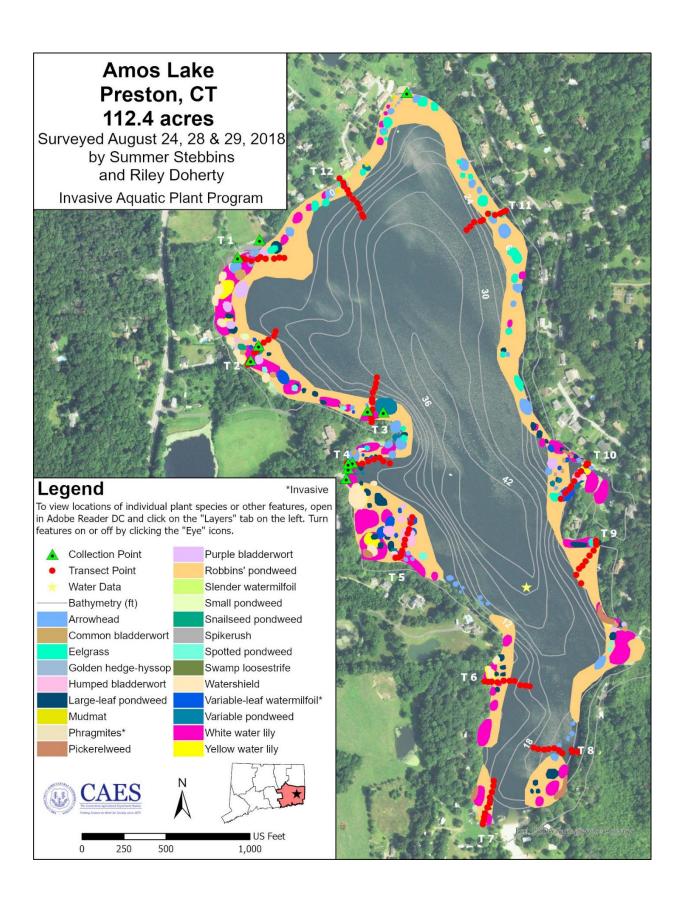


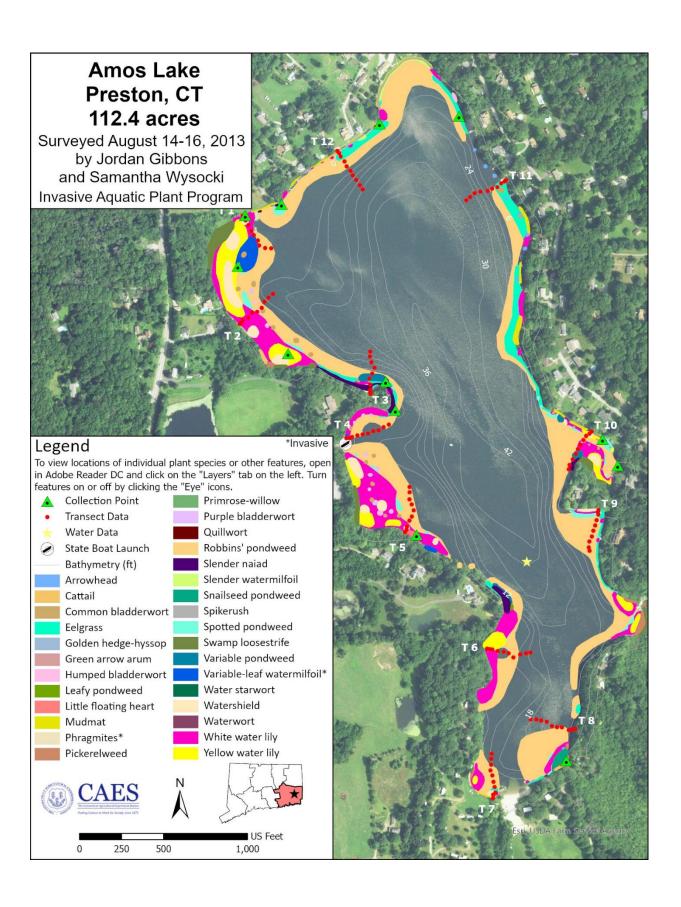


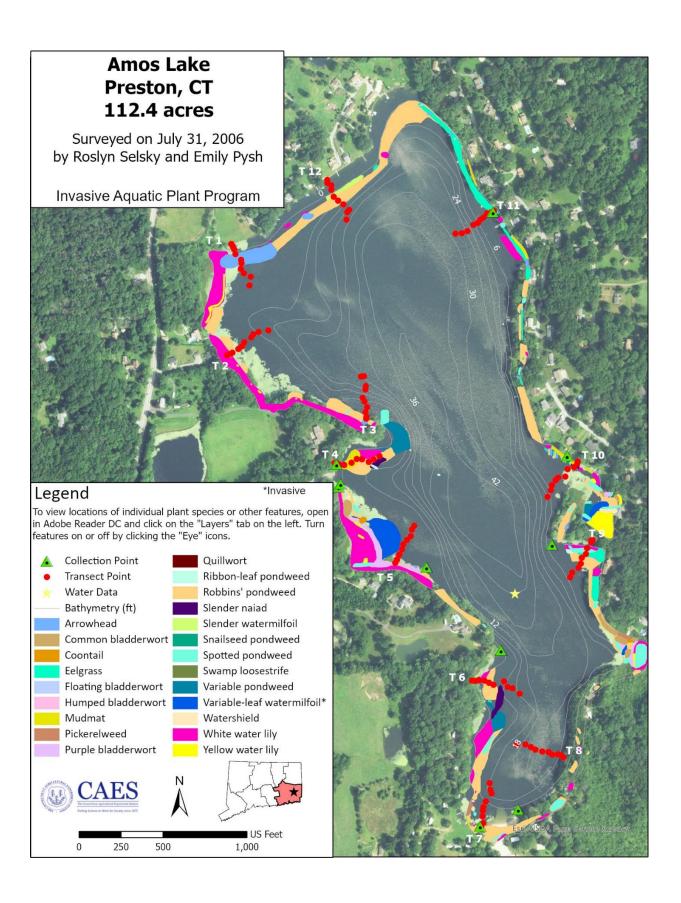
Copyright 1991 Univ. of Florida
Center for Aquatic and Invasive Plants













#### Appendix Amos Lake Transect Data (1 of 3)

		Distance																								
		rom Shore					Depth																			
Transect		(m)	Surveyor	Latitude	Longitude	Date	(m)	Substrate					-	20000				and the same of th						-		
1	1	0.5	Greg Bugbee	41.52036	-71.98045	8/23/2022	0.5	Muck	2	2	0	0	0	0	2	4	0	0	0	0	0	0	2	2	2	0
1	2	5	Greg Bugbee	41.52034	-71.98042	8/23/2022	0.8	Muck	0	2	0	0	0	0	3	4	0	0	0	0	0	0	0	0	2	0
1	3	10	Greg Bugbee	41.52030	-71.98035	8/23/2022	1.0	Muck	0	0	0	0	0	0	3	4	0	0	0	0	0	0	0	0	0	0
1	4	20	Greg Bugbee	41.52024	-71.98026	8/23/2022	1.0	Muck	0	0	0	0	0	0	3	4	0	0	0	0	0	0	0	0	0	0
1	5	30	Greg Bugbee	41.52019	-71.98016	8/23/2022	1.0	Muck	0	0	0	0	0	0	3	4	0	0	0	0	0	0	0	0	0	0
1	6	40	Greg Bugbee	41.52009	-71.98009	8/23/2022	1.5	Muck	0	0	0	0	0	0	0	3	0	0	0	0	0	0	0	0	0	0
1	7	50	Greg Bugbee	41.52002	-71.98005	8/23/2022	1.5	Muck	0	0	0	0	0	0	0	0	0	0	0	0	0	0	0	0	0	0
1	8	60	Greg Bugbee	41.51992	-71.97995	8/23/2022	1.5	Muck	0	0	0	0	0	0	0	0	0	0	0	0	0	0	0	0	0	0
1	9	70	Greg Bugbee	41.51988	-71.97985	8/23/2022	1.5	Muck	0	0	0	0	0	0	0	0	0	0	0	0	0	0	0	0	0	0
1	10	80	Greg Bugbee	41.51982	-71.97975	8/23/2022	1.9	Muck	0	0	0	0	0	0	0	0	0	0	0	0	0	4	0	0	0	0
2	1	0.5	Greg Bugbee	41.51863	-71.98049	8/23/2022	0.5	Muck	0	2	0	0	0	0	2	3	0	0	0	0	0	0	0	0	0	0
2	2	5	Greg Bugbee	41.51866	-71.98043	8/23/2022	0.8	Muck	0	0	0	0	0	0	3	2	0	1	0	0	0	0	0	0	0	0
2	3	10	Greg Bugbee	41.51869	-71.98038	8/23/2022	1.0	Muck	0	0	0	0	0	0	2	4	0	2	0	0	0	0	0	0	0	0
2	4	20	Greg Bugbee	41.51874	-71.98030	8/23/2022	1.2	Muck	0	0	0	0	0	0	3	4	0	2	0	0	0	3	0	0	0	0
2	5	30	Greg Bugbee	41.51880	-71.98021	8/23/2022	1.6	Muck	0	0	0	0	0	0	0	2	0	2	0	0	2	3	0	0	0	0
2	6	40	Greg Bugbee	41.51885	-71.98009	8/23/2022	1.8	Muck	0	0	0	0	0	0	0	0	0	0	0	0	0	3	0	0	0	0
2	7	50	Greg Bugbee	41.51894	-71.97998	8/23/2022	2.3	Muck	0	0	0	0	0	0	0	0	0	0	0	0	0	3	0	0	0	0
2	8	60	Greg Bugbee	41.51903	-71.97991	8/23/2022	4.7	Muck	0	0	0	0	0	0	0	0	0	0	0	0	0	1	0	0	0	0
2	9	70	Greg Bugbee	41.51907	-71.97981	8/23/2022	5.0	Muck	0	0	0	0	0	0	0	0	0	0	0	0	0	0	0	0	0	0
2	10	80	Greg Bugbee	41.51917	-71.97970	8/23/2022	5.6	Muck	0	0	0	0	0	0	0	0	0	0	0	0	0	0	0	0	0	0
3	1	0.5	Greg Bugbee	41.51748	-71.97764	8/23/2022	0.2	Sand	0	0	0	0	0	0	0	0	0	0	0	0	0	0	0	0	0	0
3	2	5	Greg Bugbee	41.51751	-71.97761	8/23/2022	0.5	Sand	0	0	0	0	0	0	0	0	0	0	0	0	0	0	0	0	0	0
3	3	10	Greg Bugbee	41.51755	-71.97760	8/23/2022	1.5	Muck	0	0	0	0	0	0	0	3	0	0	0	0	0	2	2	0	0	0
3	4	20	Greg Bugbee	41.51764	-71.97759	8/23/2022	1.6	Muck	0	0	0	0	0	0	0	2	0	0	0	0	2	3	0	0	0	0
3	5	30	Greg Bugbee	41.51773	-71.97758	8/23/2022	2.0	Muck	0	0	0	0	0	0	0	2	0	0	0	0	0	3	0	0	0	0
3	6	40	Greg Bugbee	41.51784	-71.97755	8/23/2022	2.3	Muck	0	0	0	0	0	0	0	2	0	0	0	0	0	3	0	0	0	0
3	7	50	Greg Bugbee	41.51793	-71.97756	8/23/2022	5.0	Muck	0	0	0	0	0	0	0	0	0	0	0	0	0	0	0	0	0	0
3	8	60	Greg Bugbee	41.51801	-71.97758	8/23/2022	6.0	Muck	0	0	0	0	0	0	0	0	0	0	0	0	0	0	0	0	0	0
3	9	70	Greg Bugbee	41.51810	-71.97759	8/23/2022	8.2	Muck	0	0	0	0	0	0	0	0	0	0	0	0	0	0	0	0	0	0
3	10	80	Greg Bugbee	41.51823	-71.97761	8/23/2022	9.0	Muck	0	0	0	0	0	0	0	0	0	0	0	0	0	0	0	0	0	0
4	1	0.5	Greg Bugbee	41.51675	-71.97815	8/23/2022	0.1	Gravel	0	0	2	0	0	0	0	2	0	0	0	0	0	0	0	0	0	0
4	2	5	Greg Bugbee	41.51677	-71.97807	8/23/2022	1.0	Gravel	0	0	0	0	0	0	0	2	0	0	0	0	0	0	0	0	0	0
4	3	10	Greg Bugbee	41.51679	-71.97800	8/23/2022	1.8	Muck	0	0	0	0	0	0	0	0	0	0	0	0	0	4	0	0	0	0
4	4	20	Greg Bugbee	41.51681	-71.97790	8/23/2022	2.0	Muck	0	0	0	0	0	0	0	0	0	0	0	0	0	4	0	0	0	0
4	5	30	Greg Bugbee	41.51683	-71.97777	8/23/2022	2.5	Muck	0	0	0	0	0	0	0	0	0	0	2	0	0	2	0	0	0	0
4	6	40	Greg Bugbee	41.51682	-71.97767	8/23/2022	3.5	Muck	0	0	0	0	0	0	0	0	0	0	0	0	0	2	0	0	0	0
4	7	50	Greg Bugbee	41.51687	-71.97756	8/23/2022	3.5	Muck	0	0	0	0	0	0	0	0	0	0	2	0	0	0	0	0	0	0
4	8	60	Greg Bugbee	41.51689	-71.97745	8/23/2022	3.6	Muck	0	0	0	0	0	0	0	0	0	0	0	0	0	0	0	0	0	0
4		70	Greg Bugbee	41.51690	-71.97732	8/23/2022	4.5	Muck	0		0	0		0	0	0	0	0	0	0	0	4	0	0	0	0
	10	80	Greg Bugbee	41.51697	-71.97718	8/23/2022	3.2	Muck		0			0									9381				-
5	1	0.5	Greg Bugbee	41.51521	-71.97688	8/23/2022	0.2	Gravel	0	2	0	0	0	0	0	2	0	0	0	0	0	0	0	0	0	0
5	2	5	Greg Bugbee	41.51526	-71.97685	8/23/2022	1.1	Gravel	0	-	0	0	0	0	0	3	0	0	0	-	0		-	0	0	
5 5	3	10	Greg Bugbee	41.51531	-71.97685	8/23/2022	1.5	Muck	0	0	0	0	0	0	0	3	0	0	0	0	2	0	0	0	0	0
_	4	20	Greg Bugbee	41.51539	-71.97678	8/23/2022	1.6	Muck	_	0	0	0		0	0	0		0	0		0	4	0	0	0	0
5	5	30	Greg Bugbee	41.51546	-71.97674	8/23/2022	1.8	Muck	0	0	0	0	0	0	0	0	0	0	0	0	0	4	0	0	0	0
5	6	40	Greg Bugbee	41.51555	-71.97669	8/23/2022	2.2	Muck	0	0	0	0	0	0	0	0	0	0	0	0	0	4	0	0	0	0
5	7 8	50	Greg Bugbee	41.51564	-71.97663	8/23/2022	3.0	Muck	0	0	0	0	0	0	0	0	0	0	0	0	0	4	0	0	0	0
5		60	Greg Bugbee	41.51570	-71.97660	8/23/2022	2.2	Muck	0	0	0	0		0	0	0		0	7.5		0	2.50				0
5	9	70	Greg Bugbee	41.51578	-71.97657	8/23/2022	2.0	Muck	0	0	0	0	0	0	0	0	0	0	0	0	0	4	0	0	0	0
5	10	80	Greg Bugbee	41.51591	-71.97653	8/23/2022	2.0	Muck	U	0	0	0	U	0	0	U	U	0	0	0	0	4	0	0	0	0

#### Appendix Amos Lake Transect Data (2 of 3)

			Distance from Shore					D41-																			
6 1 0.5 Greg Bugbee 415137 71.97514 87.37602 0.3 Muck 0 0 0 0 0 0 1 1 0 0 0 0 0 0 0 0 0 0 0	Tunnenet	Doint		Cumrous	Latituda	Longitudo	Data	Depth (m)		CarDam	Doollor	GlaCla I	u+Cal I	MurTon	NaiEla N	\/a=	NumOdo	DonCor I	at Amn	DetDer	DotGro	DotDul	DotPob	Cagenn	CnaCna	CniDal	ValAma
6 2 5 5 Greg Bugbee 4151127 -7197510 873/2002 10. Muck 0 0 0 0 0 0 0 0 0 0 0 0 0 0 0 0 0 0 0	100000000000000000000000000000000000000							-																			7777
6 4 2 Greg Bugber 4151512 7197509 14717002 10. Muck 0 0 0 0 0 0 0 0 0 0 0 0 0 0 0 0 0 0 0	157									- 5		157	- 7	Ĭ	~	Ĭ	- T	- 3	- 5	978	- 5				- 5	3.7	977
6 4 20 Greg Bugbes 41,5123 .71,9749 87,07202 1.0 Muck 0 0 0 0 0 0 0 0 0 0 0 0 0 0 0 0 0 0 0											- 55				- 7	- 5											
6 5 30 Greg Bugbee 415139 7157468 8737202 22 15 Muck 0 0 0 0 0 0 0 0 0 0 0 0 0 0 1 0 0 0 0		- 15								- 3		15	, and				- 5	100		17.0			- i	- 7	ā	100	
6 6 40 Creg Bughes 415319 -1157488 13/3/2002 25 Muck 0 0 0 0 0 0 0 0 0 0 0 0 0 0 0 0 0 0 0										- 5		17	- 5	100	- 5	- 5				100	- 55			100			
6 7 550 Greg Bugbee 41,51116 -17,197416 87,1974202 4.0 Muck 0 0 0 0 0 0 0 0 0 0 0 0 0 0 0 0 0 0 0																- 5											
6 8 8 60 Greg Bugbee 41,51518 -71,97461 8/32/022 60 Muck 0 0 0 0 0 0 0 0 0 0 0 0 0 0 0 0 0 0 0		- 2									355		- 5				- 7	17.	- 5	- 5	100	70	- 5	100	- 3	100	
6 10 8 Greg Rugbee 41,51318 -11,971471 81,71															- 5	- 3											
6 10 88 0 Greg Bugbee 41,51366 - 71,5791 8/12/3022 1.5 Muck 0 0 0 0 0 0 0 0 0 0 0 0 0 0 0 0 0 0 0		- 17								Ĭ		157	- 5	100	- S	Ĭ	- 5		- 2	17.0		3	- 5		- ā	100	
7 1 0.5 Greg Bugbee 41.5196 - 71.5790 8/13/2022 0.5 Grewel 0 0 0 0 0 0 0 0 0 0 0 0 0 0 0 0 0 0 0										- 5	- 57/		2	100	- 5	- 5				170	170	- 5	173	100			
7 2 S Greg Bughee 4 151091 -719796 87347002 12 Musk 0 0 0 0 0 0 0 0 0 0 0 0 0 0 0 0 0 0 0													- 5			- 5											1000
7 3 10 Greg Bugbee 4.151096 -71.97501 87.34,7002 12 Musk 0 0 0 0 0 0 0 0 0 0 0 0 0 0 0 0 0 0 0	150	1.73									323	355	9	1000	9	- 5			8	170	173	17.8	157		100	1000	100
7 4 20 Greg Bugbee 4 15:1104 -71-97502 8/37/0022 15 Muck 0 0 0 0 0 0 0 0 0 0 0 0 0 0 0 0 0 0 0	150														- 3												100
7 5 30 Greg Bugbee 4 115111 -71.97920 8/37/002 15 Muck 0 0 0 0 0 0 0 0 0 0 0 0 0 0 0 0 0 0 0	86.0										199	1000	8	173	3	•	53			150	370	1770		85	- 0		27
7 6 6 40 Greg Bugbee 4151122 71.97902 872/2002 18 Muck 0 0 0 0 0 0 0 0 0 0 0 0 0 0 0 0 0 0 0		- 23								8	0.00	635	- 8	199	- 8		200	12.5		186		1500	(5)	100		455	45
7													- 3	200 E		- 6							(2)				93
7 8 60 Greg Bugbee 4151139 -71,97504 8/32/2022 3.0 Muck 0 0 0 0 0 0 0 0 0 0 0 0 0 0 0 0 0 0 0	9.5									2	199	493		10.2	-		570	200	- 5	(8.9)	100	1000	100	25		10.55	855
7 9 70 Greg Bugbee 41.511.69 71.97502 8/33/0022 8.8 Muck 0 0 0 0 0 0 0 0 0 0 0 0 0 0 0 0 0 0 0	200														7	-							150				
8 1 0.5 Greg Bugbee 41.51100 -71.97302 8/33/2022 0.2 Gravel 0 0 0 0 0 0 0 0 0 0 0 0 0 0 0 0 0 0 0		450									100	13	18		8		377	35.0		100	12.5	-		0.5	8	10.7	1970
8 1 0.5 Greg Bugbee 41.51290 -71.97328 8/23/2022 0.2 Gravel 0 0 0 0 0 0 0 0 0 0 0 0 0 0 0 0 0 0 0	100	100								- 5	938	853	- 5	953	8		17.0	150	1.75	5392		120	173	1000	- 6	75	W. 75
8 2 5 Greg Bugbee 41,51199 71,97330 8/32/2022 3.5 Muck 0 0 0 0 0 0 0 0 0 0 0 0 0 0 0 0 0 0 0											_				-8-		- 50		- 5	2000	1000	(5.0	100			1/2	275
8 3 10 Greg Bugbee 41.51199 -71.97338 8/23/2022 3.5 Muck 0 0 0 0 0 0 0 0 0 0 0 0 0 0 0 1 0	150									<u> </u>	100	12	- 5		- 8	~			- 5			7.0	178	100		100	100
8 4 20 Greg Bugbee 41.51201 -71.97353 8/23/2022 3.5 Muck 0 0 0 0 0 0 0 0 0 0 0 0 0 0 0 0 0 0 0										3	177		- 5	198	8						- 5		100	43			
8 5 30 Greg Bugbee 41,51203 -71,97374 8/23/2022 4.3 Muck 0 0 0 0 0 0 0 0 0 0 0 0 0 0 0 0 0 0 0		- 45								- 7		100		-			7.0		- 5				-		- 5	100	100
8 6 40 Greg Bugbee 41.51210 -71.97386 8/33/2022 4.3 Muck 0 0 0 0 0 0 0 0 0 0 0 0 0 0 0 0 0 0 0	133												- T		- 1	ĕ							- 17				
8 7 50 Greg Bugbee 41.51211 -71.97386 8/23/2022 6.0 Muck 0 0 0 0 0 0 0 0 0 0 0 0 0 0 0 0 0 0 0											45%	100	2	100	- 2	- 5		176		170	173	77		***		W.A.	W-5
8 8 60 Greg Bugbee 41.51214 -71.97397 8/23/2002 6.0 Muck 0 0 0 0 0 0 0 0 0 0 0 0 0 0 0 0 0 0 0										- 3		100	- 5	- 1	- 5	- 5			- 5		- 7	- 7	- 100	45		100	
8 9 70 Greg Bugbee 41.51212 -71.97407 8/23/2022 6.0 Muck 0 0 0 0 0 0 0 0 0 0 0 0 0 0 0 0 0 0 0										7	157		- 5	4.5	- 5	- 7		170				500	7	100		100	
8 10 80 Greg Bugbee 41.51215 -71.97418 8/23/2022 6.0 Muck 0 0 0 0 0 0 0 0 0 0 0 0 0 0 0 0 0 0 0	300	- 100								- 3	18	0.70	- 5	100	3	ē	- 7	100	7	100		7	- 7	45	- 2	75	100
9 1 0.5 Greg Bugbee 41.51554 -71.97268 8/23/2022 0.2 Gravel 0 0 0 0 0 0 0 0 0 0 0 0 0 0 0 0 0 0 0	172	350									12		73	100	- 5	- 5	- 5		- 5	170	100	10.7	350	7.5	- J	100	4.5
9 2 5 Greg Bugbee 41.51551 -71.97267 8/23/2022 0.8 Gravel 0 0 0 0 0 0 0 0 0 0 0 0 0 0 0 0 0 0 0	7700												- 5														170.00
9 3 10 Greg Bugbee 41.51546 -71.97270 8/23/2022 1.5 Muck 0 0 0 0 0 0 0 0 0 0 0 0 0 0 0 0 0 0 0	120										110	17.5	- 5		-		170			170	170	1200	170			1175	
9 4 20 Greg Bugbee 41.51537 -71.97273 8/23/2022 1.8 Muck 0 0 0 0 0 0 0 0 0 0 0 0 0 0 0 0 0 0 0																- 5											
9 5 30 Greg Bugbee 41.51529 -71.97279 8/23/2022 3.0 Muck 0 0 0 0 0 0 0 0 0 0 0 0 0 0 0 0 0 0 0		0.20								911	112	0.70	-		7			150	3	100		170	100	10.00	- 7	10.00	
9 6 40 Greg Bugbee 41.51519 -71.97282 8/23/2022 3.0 Muck 0 0 0 0 0 0 0 0 0 0 0 0 0 0 0 0 0 0 0	(2)											-	-	25	8	•		678		1700	10-02	(70)	13.50	175		30.00	
9 7 50 Greg Bugbee 41.51511 -71.97286 8/23/2022 3.3 Muck 0 0 0 0 0 0 0 0 0 0 0 0 0 0 0 0 0 0 0											0.5	0.50	- 2		- 3		350	979	0.0	1000	27.0	(50)		10.70		1973	10.50
9 8 60 Greg Bugbee 41.51501 -71.97292 8/23/2022 3.3 Muck 0 0 0 0 0 0 0 0 0 0 0 0 0 0 0 0 0 0 0	100										1.45)		150	100	8	- 5	(7)	270	177	7	97.0	700	100	0.5	- 5	11.71	10.2
9 9 70 Greg Bugbee 41.51491 -71.97293 8/23/2022 3.3 Muck 0 0 0 0 0 0 0 0 0 0 0 0 0 0 0 0 0 0 0	157										1023			44.5		8		10700						10.50		1100	20.00
9 10 80 Greg Bugbee 41.51483 -71.97295 8/23/2022 4.0 Muck 0 0 0 0 0 0 0 0 0 0 0 0 0 0 0 0 0 0 0	9	8		Greg Bugbee	41.51501	-71.97292		3.3	Muck	0	0	10.70	-	0	0	0	0	0.70	0	0	0	0	4	0	0	0	10.00
10 1 0.5 Summer Stebbins 41.51682 -71.97282 8/24/2022 0.2 Muck 0 0 0 2 0 0 0 2 2 2 0 0 0 2 2 0 0 0 0	150	25.5									200	200	-				100	0.74		100		550	550	0.000	18	0.53	100
10 2 5 Summer Stebbins 41.51678 -71.97284 8/24/2022 0.7 Muck 0 0 0 0 0 0 0 2 1 0 0 2 0 0 2 2 0 0 0 0	9	10	80	Greg Bugbee	41.51483	-71.97295	8/23/2022	4.0	Muck	0	0	0	0	0	0	0	0	0	0	0	0	0	4	0	0	0	0
10 3 10 Summer Stebbins 41.51673 -71.97289 8/24/2022 0.7 Muck 0 0 0 0 0 0 0 2 2 0 0 2 0 0 2 0 0 0 0	10	1	0.5	Summer Stebbins	41.51682	-71.97282	8/24/2022	0.2	Muck	0	0	0	2	0	0	0	2	2	2	0	0	2	2	0	0	0	0
10 4 20 Summer Stebbins 41.51668 -71.97297 8/24/2022 0.7 Muck 0 0 0 0 0 0 0 2 2 0 0 0 4 2 0 0 0 0 0 0	10	2	5	Summer Stebbins	41.51678	-71.97284	8/24/2022	0.7	Muck	0	0	0	0	0	0	2	1	0	2	0	0	2	2	0	0	0	0
10 5 30 Summer Stebbins 41.51660 -71.97304 8/24/2022 0.3 Muck 0 0 0 0 0 0 0 0 0 0 0 2 2 0 0 0 0 2 2 1 0 0 0 0	10	3	10	Summer Stebbins	41.51673	-71.97289	8/24/2022	0.7	Muck	0	0	0	0	0	0	2	2	0	2	0	0	2	0	0	0	0	0
10 6 40 Summer Stebbins 41.51651 -71.97312 8/24/2022 0.5 Muck 0 0 0 0 0 0 0 0 3 0 0 0 2 3 2 0 0 0 0 2 1 0 7 50 Summer Stebbins 41.51645 -71.97324 8/24/2022 0.5 Muck 0 0 0 0 0 0 0 0 0 0 0 0 0 0 0 0 0 0 0	10	4	20	Summer Stebbins				0.7	Muck	0	0	0	0	0	0	2	2	0	2	0	0	4	2	0	0	0	0
10 7 50 Summer Stebbins 41.51645 -71.97324 8/24/2022 0.5 Muck 0 0 0 0 0 0 0 0 0 0 0 5 0 0 0 0 0 0 0	10	5	30	Summer Stebbins		-71.97304		0.3	Muck	0	0	0	0	0	0	0	3	0	2	3	0	2	2	0	0	0	2
10 8 60 Summer Stebbins 41.51639 -71.97330 8/24/2022 0.5 Gravel 0 0 0 0 0 0 0 0 0 0 0 4 0 0 0 0 0 0 10 9 70 Summer Stebbins 41.51634 -71.97341 8/24/2022 0.8 Silt 0 0 0 0 0 0 0 0 0 0 0 0 0 0 0 0 0 0 0	10	6	40	Summer Stebbins	41.51651	-71.97312	8/24/2022	0.5	Muck	0	0	0	0	0	0	0	3	0	0	0	2	3	2	0	0	0	2
10 9 70 Summer Stebbins 41.51634 -71.97341 8/24/2022 0.8 Silt 0 0 0 0 0 0 0 0 0 0 0 0 0 0 0 0 0	10	7	50	Summer Stebbins	41.51645	-71.97324	8/24/2022	0.5	Muck	0	0	0	0	0	0	0	0	0	0	0	5	0	0	0	0	0	0
	10	8	60	Summer Stebbins	41.51639	-71.97330	8/24/2022	0.5	Gravel	0	0	0	0	0	0	0	0	0	0	0	4	0	0	0	0	0	0
10 10 80 Summer Stebbins 41.51623 -71.97346 8/24/2022 0.9 Silt 0 0 0 0 0 0 0 0 0 0 0 0 0 0 0 0 0 0 0	10	9	70	Summer Stebbins	41.51634	-71.97341	8/24/2022	0.8	Silt	0	0	0	0	0	0	0	0	0	0	0	0	0	4	0	0	0	0
	10	10	80	Summer Stebbins	41.51623	-71.97346	8/24/2022	0.9	Silt	0	0	0	0	0	0	0	0	0	0	0	0	0	4	0	0	0	0

#### Appendix Amos Lake Transect Data (3 of 3)

		Distance																								
	fre	om Shore	!				Depth																			
Transect P	Point	(m)	Surveyor	Latitude	Longitude	Date	(m)	Substrate	CerDem	DecVer	GloCle	LytSal	MyrTen	NajFle	NupVar	NymOdo	PonCor F	otAmp I	PotBer	PotGra	PotPul	PotRob S	SagSpp	SpaSpp	SpiPol '	ValAme
11	1	0.5	Summer Stebbins	41.52091	-71.97461	8/24/2022	0.1	Sand	0	0	0	0	0	0	0	0	0	0	0	0	0	0	0	0	0	0
11	2	5	Summer Stebbins	41.52090	-71.97465	8/24/2022	0.1	Sand	0	0	3	0	2	0	0	0	0	0	0	0	0	0	0	0	0	0
11	3	10	Summer Stebbins	41.52087	-71.97474	8/24/2022	0.4	Silt	0	0	0	0	0	1	0	0	0	0	0	2	0	3	0	0	0	4
11	4	20	Summer Stebbins	41.52083	-71.97482	8/24/2022	0.7	Silt	0	0	0	0	0	0	0	0	0	0	0	0	0	4	0	0	0	4
11	5	30	Summer Stebbins	41.52080	-71.97494	8/24/2022	1.0	Silt	0	0	0	0	0	0	0	0	0	0	0	0	0	0	0	0	0	2
11	6	40	Summer Stebbins	41.52075	-71.97505	8/24/2022	3.1	Silt	0	0	0	0	0	0	0	0	0	0	0	0	0	1	0	0	0	0
11	7	50	Summer Stebbins	41.52069	-71.97515	8/24/2022	4.6	Silt	0	0	0	0	0	0	0	0	0	0	0	0	0	0	0	0	0	0
11	8	60	Summer Stebbins	41.52061	-71.97526	8/24/2022	5.9	Silt	0	0	0	0	0	0	0	0	0	0	0	0	0	0	0	0	0	0
11	9	70	Summer Stebbins	41.52058	-71.97535	8/24/2022	6.4	Silt	0	0	0	0	0	0	0	0	0	0	0	0	0	0	0	0	0	0
11	10	80	Summer Stebbins	41.52054	-71.97543	8/24/2022	6.6	Silt	0	0	0	0	0	0	0	0	0	0	0	0	0	0	0	0	0	0
12	1	0.5	Summer Stebbins	41.52145	-71.97831	8/24/2022	0.1	Sand	0	0	2	0	0	0	0	0	0	0	0	0	0	0	0	0	0	0
12	2	5	Summer Stebbins	41.52140	-71.97829	8/24/2022	0.2	Sand	0	0	3	0	3	0	0	0	0	0	0	0	0	0	0	0	0	2
12	3	10	Summer Stebbins	41.52136	-71.97824	8/24/2022	0.9	Silt	0	0	0	0	0	1	0	0	0	0	0	0	0	3	3	0	0	4
12	4	20	Summer Stebbins	41.52127	-71.97817	8/24/2022	1.0	Silt	0	0	0	0	0	0	0	0	0	0	0	0	0	4	0	0	0	0
12	5	30	Summer Stebbins	41.52125	-71.97811	8/24/2022	1.5	Silt	0	0	0	0	0	0	0	0	0	0	0	0	0	4	0	0	0	0
12	6	40	Summer Stebbins	41.52112	-71.97804	8/24/2022	4.5	Silt	0	0	0	0	0	0	0	0	0	0	0	0	0	0	0	0	0	0
12	7	50	Summer Stebbins	41.52104	-71.97797	8/24/2022	7.5	Silt	0	0	0	0	0	0	0	0	0	0	0	0	0	0	0	0	0	0
12	8	60	Summer Stebbins	41.52100	-71.97786	8/24/2022	8.9	Silt	0	0	0	0	0	0	0	0	0	0	0	0	0	0	0	0	0	0
12	9	70	Summer Stebbins	41.52094	-71.97774	8/24/2022	9.5	Silt	0	0	0	0	0	0	0	0	0	0	0	0	0	0	0	0	0	0
12	10	80	Summer Stebbins	41.52089	-71.97765	8/24/2022	10.0	Silt	0	0	0	0	0	0	0	0	0	0	0	0	0	0	0	0	0	0