Control of Aquatic Weeds in Lake Quonnipaug

2003

Prepared for

The Guilford Conservation Commission

Guilford CT

By

Gregory J. Bugbee

Jason C. White

Connecticut Agricultural Experiment Station

Department of Soil and Water

P.O. Box 1106

New Haven, CT 06504



Contents

Collaborators	3
Funding	3
Acknowledgments	3
Introduction	4
Objectives	4
Aquatic Plant Survey Map 2002	5
Treatment and Sampling Sites 2003	
Materials and Methods	
Results and Discussion	10
Aquatic Plant Survey Map 2003	13
Conclusions	
Suggestions for 2004	
Budget for 2004	
References	
Appendix	
Additional pictures Diagrams of aquatic plants Observer's aquatic plant survey notes CTDEP permit Public notification - Newspaper Public notification - Signs Water testing	
Navigate label and material safety data sheet	



Collaborators

Friends of Lake Quonnipaug Guilford Conservation Commission Town of Guilford

Funding

Funding for this research is provided by grants from the Town of Guilford, CT and the United States Department of Agriculture/Agricultural Research Service.

Acknowledgments

The assistance of the following individuals is gratefully acknowledged.

First Selectman, Carl Balestracci, Jr.

Rep. Rosa DeLauro

First Selectman, Gene Bishop

Mr. Brian Drew, Connecticut Agricultural Experiment Station

Mr. Ed Finger, Guilford Conservation Commission

Mr. Brian Hunter, Connecticut Department of Environmental Protection

Ms. Jennifer Allcock, Chairman, Guilford Conservation Commission

Mr. Chuck Lee, Connecticut Department of Environmental Protection

Ms. Lauren Pasniewski, Connecticut Agricultural Experiment Station

Mr. Brad Robinson, Connecticut Department of Environmental Protection

Ms. Judy Singer, Connecticut Department of Environmental Protection

Mr. Gerry Smith, Aquatic Control Technologies

Ms. Joan Stettbacher, 5 Cheryl Lane, Guilford, CT

Mr. Ben Sylvester, 114 Quonnipaug Lane, Guilford, CT

Ms. Lydia Wagner, Connecticut Agricultural Experiment Station



Introduction

Concerns about the increasing amounts of weedy aquatic vegetation in Lake Quonnipaug prompted the Guilford Conservation Commission (GCC) to develop an Action Plan for the lake. A priority of this plan was to find ways to control invasive nonnative plant species that threaten the lake's recreational and ecological value. The plant species of greatest concern were Eurasian milfoil (*Myriophyllum spicatum*) and cabomba (*Cabomba caroliniana*). Additional goals included; safeguarding the state protected plant species called water marigold (*Megalodonta beckii*), encouraging the growth of a low growing plant called robbins pondweed (*Potamogeton robbinsii*), protecting biodiversity, preserving wildlife habitat; restoring the southern arm of the lake and maintaining the swim area at the town beach. The GCC is committed to compliance with the state threatened species regulations (RCSA Section 26-306, 1998) and has been proactively searching for solutions to the nonnative invasive plant problems.

In response to the efforts by GCC, The Town of Guilford began funding research by The Connecticut Agricultural Experiment Station (CAES) and others in 2000. During 2000, the Station studied the lakes water chemistry (Bugbee and White, 2000) and concluded the water in Lake Quonnipaug is slightly eutrophic (olig-mesotrophic). This condition has changed little from previous studies (Canavan and Siver, 1995, Frink and Norvell, 1984). Contrary to the somewhat static nature of the lake's water chemistry, the types and densities of rooted aquatic vegetation has changed rapidly. An aquatic vegetation survey by CAES and Northeast Aquatic Research in 2000 (Knocklien, 2001) documented extensive areas of Eurasian milfoil and cabomba. Frink and Norvell (1983) did not report finding cabomba in the lake in 1980 and by the late 1990's the boat launch cove and many other localized areas were choked with the weed. In 2001, CAES studied the effectiveness of controlling cabomba by the state boat launch with granular fluridone (Sonar SRP) and Eurasian milfoil by the town beach with granular 2,4-D (Navigate) (Bugbee and White, 2001). In both cases control was excellent with only slight regrowth in 2002 (Bugbee and White, 2002). Populations of water marigold located outside the treatment areas appeared to not be affected by the herbicides. These herbicides offered the prospect of successfully removing these weeds from select locations. Water chemistry was also tested in 2001 and 2002 with results similar to previous years.

Objectives for 2003

Continue past research on the control of Eurasian milfoil with spot applications of granular 2,4-D in areas near the shoal in the center of the lake and near the town.

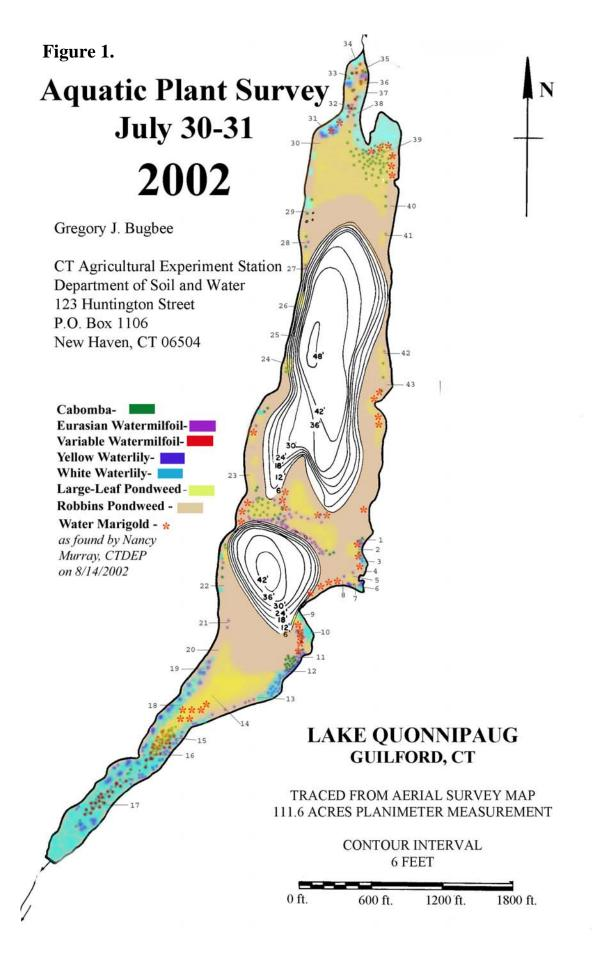
Monitor the residual control of the cabomba treated in 2001 in the boat launch cove with granular fluridone (Sonar SRP).

Document the effectiveness of the fall 2002 glyphosate treatment and hydroraking on the control of lily pads and other emersed vegetation in the south cove.

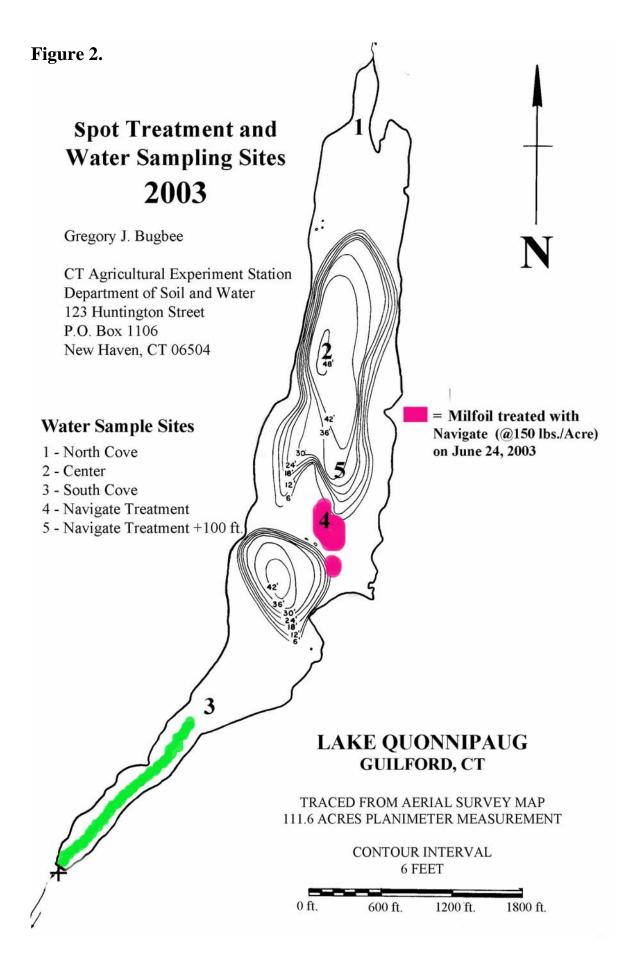
Conduct water testing to quantify herbicide movement and residual concentrations. Test water for general chemistry including pH, alkalinity, conductivity, phosphorus, temperature, dissolved oxygen and transparency.

Survey lake for aquatic vegetation including water marigold. Utilize global positioning technology to precisely locate lake vegetation.













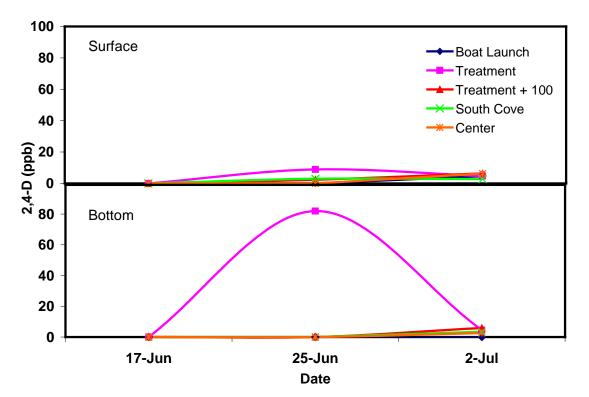
Materials and Methods

Meetings were held with the Guilford Conservation Commission, officials from the town of Guilford, Friends of Lake Quonnipaug and CTDEP to discuss the weed control options. A decision was made to treat Eurasian milfoil in shoal areas in the center of the lake (Figure 3) with Navigate (granular 2,4-D). If Eurasian milfoil was found in the Town beach swim area it would also be treated. Locations for the 2003 Navigate treatment sites were determined by weeds found and documented on the July 30-31, 2002 survey (Figure 1). Visual confirmations by informal surveys were done during the weeks prior to herbicide treatment. The 2000' x 50' wide swath of the south cove, which was treated with glyphosate and hydroraked in fall 2002, was monitored for regrowth by monthly informal surveys and one formal survey in August. A general aquatic vegetation survey was done on August 13-15, 2003 and a survey specific for water marigold was performed on September 10. The general survey was performed both visually and by pulling samples from the bottom with a 25 cm wide rake attached to a rope. The rake was dropped on a grid pattern determine by global positioning system (see Observers Plant Survey Notes in the appendix). Each east/west transect on the grid pattern was one second of latitude apart (100'+/-) and along each transect sampling sites were one second of longitude apart (75'+/-). Resources for plant identification included: Aquatic and Wetland Plants of Northeastern North America: Volumes 1 and 2 (Crow and Hellquist, 2000) and Aquatic Plants of the United States (Muenscher, 1944).

In March 2003, CAES applied to CTDEP for a permit to use 500 pounds of Navigate to control Eurasian water milfoil. The permit was granted in May 2003 (see appendix for forms etc.). Navigate was applied on June 24, 2003 to Eurasian milfoil near shoal areas in the center of the lake (Figure 2) at a rate of 150 pounds per acre. An electric spreader, mounted on the back of a powerboat, was used to distribute the granules. The public was notified of



Figure 4. Concentrations of 2,4-D in lake water.



each herbicide application by a legal notice in the Shoreline Times and signs posted at the town beach and boat launch ramp. Notification protocol was pursuant to Section 22a-66a(g) of the CT General Statutes. A copy of the newspaper notifications and signage are in the appendix of this report. In response to a request from Town officials, vegetation in the swim area was mechanically removed on August 1 using a "Water Weeder" electric weed cutter.

Lake water samples for pH, alkalinity, conductivity and 2,4-D analysis were obtained from five sites (Figure2) located in the boat launch cove, the center of the lake, the center of a treatment site near the center shoal, 100 feet away from the treatment site and in south cove. Samples were obtained from the surface (0.5 m depth) and near the bottom in all sites except the center where the deepest sample came from a depth of 9 meters Sampling began on May 19 and continued until October 31. Sampling was done weekly from June 17 -July 17 to determine residual concentrations of 2.4-D and assure the water was safe for irrigating plants. During other time periods, sampling was performed every two to four weeks. When 2,4-D fell below the detection limit of 10 ppb in all samples this 2,4-D testing ceased. Water was tested for 2,4-D by solid phase extraction and liquidchromatography with a detection limit of 1 ppb. Total phosphorus was measured using the ascorbic acid method and potassium persulfate digestion (APHA et al, 1995). Water temperature and dissolved oxygen where monitored with an YSI 58 meter, at the surface and bottom of all sites except the center where measurements were taken at one meter intervals. Transparency was determined with a Secchi disk at the center site. A Fisher AR20 meter was used to determine pH and conductivity. Alkalinity was quantified using a Hach digital titrator and is expressed as mg/I CaCO₃. The titrant was 0.16 N H_2SO_4 with an end point of pH 4.5.



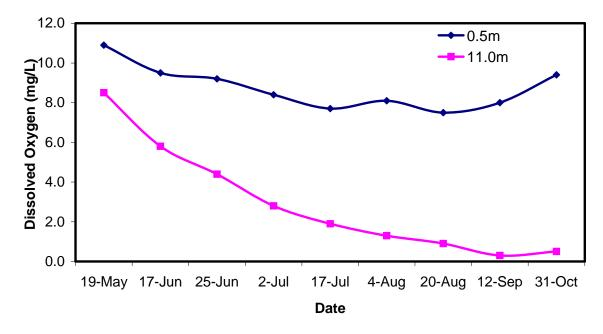
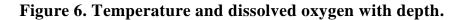
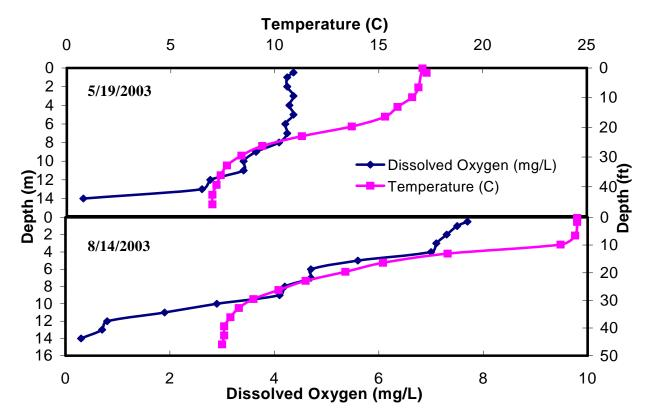
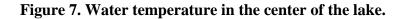


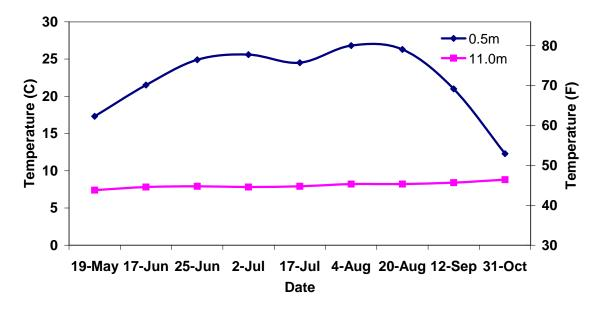
Figure 5. Dissolved oxygen in center of the lake.









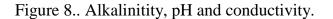


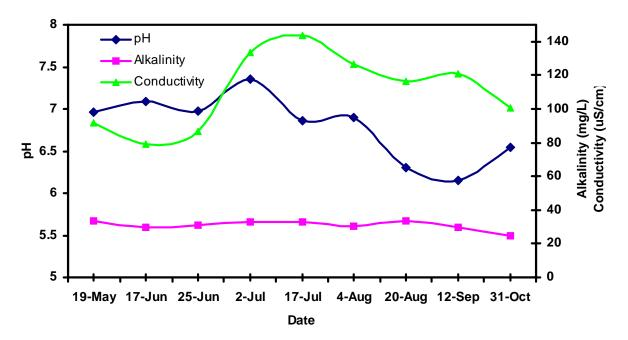
Results and Discussion

The pretreatment visual inspection of the lake for aquatic vegetation was performed on June 17, 2003. Aquatic vegetation present during the survey performed on July 30-31, 2002 (Figure 1) was generally present at this time with the exception of some dense patches of Eurasian milfoil in the center shoal area (see treatment sites in Figure 2) and a lack of water marigold that is not usually visible until later in the growing season. Some cabomba was present in the boat launch cove where granular fluridone was applied in 2002. Close inspection of these plants indicated that most were fragments that had recently floated in and taken root.

The June 24th treatment of the Eurasian milfoil in the center shoal areas with Navigate resulted in slow but steady decline of the milfoil. After two weeks the milfoil looked healthy except for some slight elongation and distortion of the growing tips. After four weeks the milfoil was still visible from the surface but the foliage had begun to thin and turn brown. Some slight distortion of the stems was also apparent. Aquatic plant surveys on August 15-17 found little milfoil in treated areas. 2,4-D concentrations in the treatment site (Figure 4) peaked three days after treatment (DAT) at 82 ppb in water near the bottom. Samples obtained from the surface in the treatment+100' and the south cove three DAT contained 2.4 and 3.0 ppb 2,4D respectively. By July 2 (9 DAT) 2,4-D concentrations fell to near 5 ppb in the treatment site and to between 2.8 and 6.4 ppb elsewhere except in the bottom water near the boat launch where no 2,4-D was detected. This indicates rapid dilution of the herbicide away from the treatment site and into the entire lake. Because the USEPA lists the maximum allowable levels of 2,4-D for irrigation water to be 100 ppb and drinking water to be 60 ppb, these low levels are not considered a concern. Irrigation from the lake was not impacted by the treatment. Levels of 2.4-D, in the treatment site were, never found near the 1000 ppb concentration suggested by Green and Westerdahl (1990) to afford reliable Eurasian milfoil control. Control of Eurasian milfoil was very good, albeit somewhat slow, it ap-







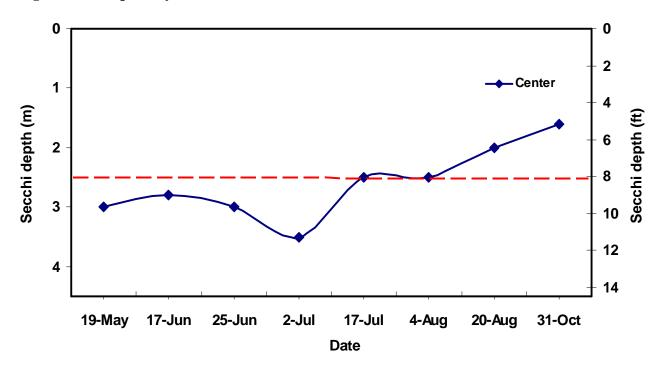
pears the 2,4-D concentration of 1000 ppb thought necessary for good control is considerably higher than needed in Lake Quonnipaug. Mechanical removal of vegetation in the swim area (Figure 16, appendix)) did not find any Eurasian milfoil or cabomba. The primary plant causing the problem with swimmers was tall growing large leaf pondweed (*Potamogeton amplifolius*) and to a lesser extent some Robbins pondweed.

The aquatic plant survey performed from August 13-15 (Figure 11) found sparse to occasionally dense patches of Eurasian milfoil in areas not treated earlier. Densest patches occurred along the southeast shore. Sporadic variable milfoil (*Myriophyllum heterophyllum*) was found primarily in the north and south coves. Robbins pondweed blanketed virtually all areas of the lake less than 3 meters deep where other vegetation was not present. Large leaf pondweed formed very large dense patches in many parts of the lake with the largest areas just outside the boat launch cove and in and around the central shoals. Coontail (*Ceratophyllum sp.*), elodea (*Elodea canadensis*) and lily pads (*Nymphea sp., Nuphur sp.*) were also common along the shoreline particularly in the south cove. Cabomba continued to repopulate the boat launch cove were treatment had nearly eliminated it in 2001. Cabomba was also dense in the small coves on the southeast side of the lake.

The area of the south cove that had been treated with glyphosate and hydroraked in the fall of 2002 had many new floating islands and a dense stand of cabomba. Many of the islands were more than 10 meters in length and width (Figures 12 and 14, appendix). Disruption of the root system appeared to be the reason for the islands. In addition, the hydroraked area contained dense stand of cabomba that was in flower (Figure 13 and 15, appendix). The explosive growth of the cabomba in this area is a major concern because plant fragments and seeds can move into the remainder of the lake on the southerly winds common during the summer. Controlling this cabomba is suggested.



Figure 9. Transparency of lake water.

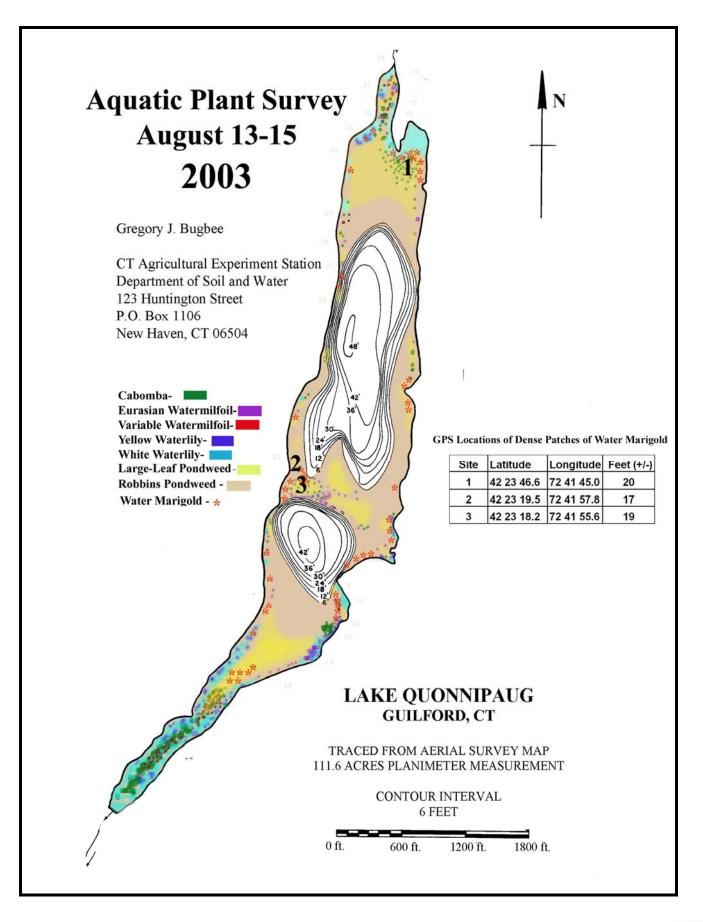


Unlike previous years, water marigold was abundant in the lake in 2003. Large dense patches (Figure 17) were found between the central shoals and the western shore and at other locations shown in Figure 11. The GPS locations of these patches are labeled 1,2 and 3 on Figure 11. The water marigold in site 3 appeared to be in the location that had Eurasian milfoil controlled the year before with Navigate. This suggests the possibility that water marigold is less sensitive to 2,4-D than Eurasian milfoil and that it might reestablish itself if the milfoil is controlled.

Low levels of dissolved oxygen can be associated with the decay of plant tissue when controlling unwanted vegetation with an herbicide. Tests revealed all surface water samples contained abundant dissolved oxygen throughout the sampling period (Figure 5). In the water near the bottom in the center of the lake, dissolved oxygen fell below a desirable level of greater than 3.0 mg/l from July 17 through and October 31. Low levels of dissolved oxygen at the bottom of lakes are common in the summer and fall and the dieback of milfoil was not likely the cause.

Surface water temperatures in the center of the lake warmed from near 17° C in mid-May to a maximum of 27° C in early August (Figure 7). Bottom temperatures remained nearly constant at around 8° C. In the center of the lake, where a complete temperature profile could be determined, the thermocline (demarcation between warm surface and cool subsurface water) was at a depth of near 8 meters on May 19 and rose to near 4 meters on August 14 (Figure 6). Water pH (Figure 8) ranged between 6.0 and 7.5 with the higher levels early in the sampoling period. Alkalinity (Figure 8) ranged from 27 and 32 mg/l CaCO₃ near the surface and 22 to 39 mg/l CaCO₃ near the bottom. Transparency (Figure 9) was between 1.5 to 3.5 meters with the clearest water found early in the season.







Total phosphorus (P) concentrations in the lake water are considered a key indicator of the state of eutrophication. Frink and Norvell (1983) suggest lakes with P levels below 15 ppb can be considered oligotrophic, lakes with P between 15 and 30 pbb are mesotrophic and lakes with P over 30 ppb are eutrophic. P concentrations in 2003 peaked at 41 ppb in the surface water on June 17 (Figure 9) and declined between 8 and 20 ppb thereafter he lowest surface water P occurred on September 12. Water at the 9 meter depth followed a similar trend. These phosphorus levels are similar to concentrations found in previous studies (Canavan and Siver, 1995, Frink and Norvell, 1983).

Conclusions:

Eurasian milfoil continues to be effectively controlled with spot applications of granular 2,4-D. Untreated areas of milfoil and possibly areas within treatment sites that were not totally controlled may dictate the need for occasional follow-up treatments. Use of lake water for irrigation, after a localized treatment, was not a problem as no levels of 2,4-D exceeded the irrigation standard of 100 ppb. The population of water marigold in the lake was much greater in 2003 than in previous years. One extremely dense patch appeared to be in or near a large area of Eurasian milfoil controlled the previous year with granular 2,4-D. The combination of hydroraking and glyphosate herbicide used in the south cove in fall 2002 apparently caused a rapid growth of cabomba in the cove. This cabomba was extremely dense, flowered and limited boating access through the cove. The boat launch cove area treated with Sonar SRP in 2001 exhibited significant regrowth of cabomba. Much of the regrowth was caused by the rooting of plant fragments that floated in from other parts of the lake. A significant population of water marigold was found in many areas of the lake outside the 2001 Sonar SRP treatment site. Water chemistry data for 2002 found the lake to be in the oligo/mesotrophic state of eutrophication, a condition similar to previous years.

Suggestions for 2004:

1) Continue monitor the boat launch cove area spot treated in 2001 with Sonar SRP. No herbicide treatment in 2004 but treatment in 2005 may be necessary.

2) Spot treat Eurasian milfoil in beach area and other areas as needed with Navigate. Limit total Navigate treatment to less than three acres per year. Test water for 2,4-D to monitor herbicide movement and meet irrigation restriction requirements.

3) Remove floating islands in south cove April by hydroraking. Arrange for Aquatic Control Technologies to do the work and Town of Guilford personnel to remove the debris.

4) Arrange for treatment of south cove with either granular fluridone or Fluridone SRP. This requires considerable discussions with CTDEP officials and their consent.

5) File necessary permit applications with CTDEP early 2004.

6) Survey and map the lake for aquatic vegetation before and after treatments.

7) Test water for pH, alkalinity, temperature, dissolved oxygen, transparency and conductivity.



Budget 2004 (This Funding Was Transferred To CAES in 2003)

Connecticut Agricultural Experiment Station

Item	Cost (\$)
Contract hydroraking/weed harvesting south arm of lake (10-15 hrs)	. 4000*
Navigate 1000 pounds	.2000
Sonar or Avast PR 120 pounds	. 800*
Water testing (2,4-D, fluridone, pH, alkalinity etc.)	. 1300
Aquatic plant surveys and map preparation	.1300
Permit preparation, meetings, final report preparation	. 1400

* If CTDEP permits cannot be procured for the Sonar/Avast treatments or hydroraking/weed harvesting is not needed, these expenditures will be either refunded to the town, used for other agreed upon work or credited to work done in 2005.



References:

- APHA, AWWA, WEF. 1995. Standard methods for the examination of water and wastewater. 19th Ed. Mary Ann Franson ed. American Public Health Association, 1015 Fifteenth Street, NW, Washington, DC 20005. 4:106–112.
- Bugbee, G. J. and J. C. White. 2000. Lake Quonnipaug water testing 2000. A report to the Guilford Conservation Commission. The Connecticut Agricultural Experiment Station. P.O. Box 1106, New Haven CT, 06504. 42 pp.
- Bugbee, G. J. and J. C. White. 2001. Control of cabomba and Eurasian milfoil in Lake Quonnipaug 2001. A report to the Guilford Conservation Commission. The Connecticut Agricultural Experiment Station. P.O. Box 1106, New Haven CT, 06504. 25 pp.
- Bugbee, G. J. and J. C. White. 2002. Control of cabomba and Eurasian milfoil in Lake Quonnipaug 2001. A report to the Guilford Conservation Commission. The Connecticut Agricultural Experiment Station. P.O. Box 1106, New Haven CT, 06504. 38 pp.
- Canavan IV, R.W. and P.A. Siver. 1995. Connecticut Lakes: A study of the chemical and physical properties of fifty-six Connecticut Lakes. Connecticut College Arboretum. New London, CT.
- Crow, G.E. and C. B. Hellquist. 2000. Aquatic and Wetland Plants of Northeastern North America. Volume One Pteridophytes, Gymnosperms, and Angiosperms: Dicotyledons. Madison, Wisconsin. The University of Wisconsin Press. 480 pp.
- Crow, G.E. and C. B. Hellquist. 2000. Aquatic and Wetland Plants of Northeastern North America. Volume Two Angiosperms: Monocotyledons. Madison, Wisconsin. The University of Wisconsin Press. 400 pp.
- Frink, C.R. and W.A. Norvell. 1984. Chemical and physical properties of Connecticut lakes. Conn. Agric. Exp. Sta. Bull. 817.
- Knocklein, G.W. 2001. Aquatic plant survey of Lake Quonnipaug. A report to the Guilford Conservation Commission. Northeast Aquatic Research, LLC, 74 Higgins Highway, Mansfield Center, CT 06250
- Madsen, J.D, L.W. Eichler and C.W. Boylen. 1988. Vegetative spread of Eurasian watermilfoil in Lake George, New York. J. Aquat. Plant Manage. 26:47-50
- Muenscher, W.C. 1944. Aquatic Plants of the United States, Ithaca, New York, USA. Comstock Publishing Company Inc. Cornell University




APPENDIX



Additional Figures












Figure 15. Dense cabomba in south cove where the glyphosate application and hydroraking were done the previous year.











Observers Plant Survey Notes

Key:

BW = Bladderwort Ca = Cabomba CT = Coontail E = Elodea EM = Eurasian milfoil LLP = Large leaf pondweed RP = Robbins pondweed V = Tapegrass (Valensaria sp.) VM = Variable Milfoil WS = Water shield

WWL = White water lily

YWL = Yellow water lily



Aquatic Plant Survey

-	S C			n Su nate		- ,				Ra	ke												Vis	sual						
Lat(h)	Lat(m)	Lat(s)	(Long(m)		Accuracy(ft)	RP	LLP	CA	EM	WWL	YWL	BW	Ш	MV	SM	СТ	~	RP'	LLP'	CA'	EM'	WWL'	YWL'	BW'	Ш	VM'	'NS'	СТ	~
41	0	0	72	42	7	16															Х	Х			Х			х		
41	23	0	72	41	0	0													Х											
41	23	1	72	42	6	16													Х		Х	Х						х		
41	23	2	72	42	4	0														Х	Х	Х								
41	23	3	72	42	3	18													Х	Х	Х		Х		Х					
41	23	3	72	42	4	16													Х	Х	Х									
41	23	4	72	42	4	17													Х	Х						Х		х		
41	23	4	72	42	3	16													Х	Х	Х									
41	23	4	72	42	2	18													Х	Х	Х									
41	23	4	72	42	1	16													Х	Х	Х		Х	Х						
41	23	5	72	42	1	20													Х	Х	Х									
41	23	5	72	42	2	16													Х											
41	23	5	72	42	3	17													Х	Х										
41	23	5	72	41	54	22															Х	Х	Х	Х					Х	
41	23	6	72	42	2	0													Х	Х										
41	23	6	72	42	1	16													Х	Х										
41	23	6	72	42	0	21													Х	Х	Х									х
41	23	6	72	42	3	16	Х		Х	Х	Х			Х					Х				Х				Х			
41	23	6	72	42	2	16	Х												Х			Х								
41	23	6	72	42	1	17	Х												Х	Х										
41	23	6	72	42	0	17	Х		Х										Х	Х	Х									х
41	23	6	72	41	54	18															Х	Х	Х	Х					х	
41	23	7	72	42	2	16	Х												Х	Х	Х	Х								
41	23	7	72	41	54	19	Х		Х											Х	Х									
41	23	7	72	41	53	19			Х											Х	Х	Х	Х			Х	Х			х
41	23	7	72	41	55	16	Х												Х	Х	Х									
41	23	7	72	41	56	18		Х		Х				Х				Х		Х	Х	Х								х
41	23	7	72	41	57	17	Х			Х										Х		Х								
41	23			41										х						х		х								
41	23	7	72	41	59	16	х	х												Х	х	Х								
41	23	7	72	42	0	17	х												х	х									х	
	23		72			18	х												х	Х										
	23		72			16													х	Х										
	23			42		16												х	х	Х	Х	Х								Х
	23			42		16													х											



GPS	S Co	oord			vcy	(Ra	ke												Vis	ual						
Lat(h)	Lat(m)	Lat(s)	Long(h)	Long(m)	Long(s)	Accuracy(ft)	RP	LLP	CA	EM	MWL	YWL	BW	Е	ΜV	SW	СТ	>	RP'	LLP'	CA'	EM'	WWL'	'YWL'	BW'	Ē	VM'	'SW	СŢ	~
41	23	8	72	42	0	16	х												х											
41	23	8	72	41	59	16	х													Х										
41	23	8	72	41	58	17	х	Х												Х										
41	23	8	72	41	57	16	х													Х										
41	23	8	72	41	56	16	х	Х												Х										
41	23	8	72	41	55	16	х													Х										
41	23	8	72	41	54	17	х		Х											Х	Х	Х	Х							
41	23	8	72	41	53	16				Х											Х	Х	Х	Х		Х				
41	23	9	72	41	54	15	х	Х											х	Х	Х		Х							
41	23	9	72	41	55	15	х																							
41	23	9	72	41	56	15	х																							
41	23	9	72	41	57	15																								
41	23	9	72	41	58	14																								
41	23	9	72	41	59	15	х																							
41	23	9	72	42	0	14	х																							
41	23	9	72	42	1	16	х												х	Х										
41	23	9	72	42	2	16	х											Х	х		Х									х
41	23	10	72	42	2	16	x												х		Х									х
41	23	10	72	42	1	15	х																							
41	23	10	72	42	0	16																								
41	23	10	72	41	59	15																								
41	23	10	72	41	58	14																								
41	23	10	72	41	57	14																								
41	23	10	72	41	56	14																								
41	23	10	72	41	55	15																								
41	23	10	72	41	54	14	х											Х	х	Х										х
41	23	11	72	41	46	22													х			Х							х	
41	23	11	72	41	47	22													х	Х	Х	Х							х	х
41	23	11	72	41	52	16	х												х											
41	23	11	72	41	53	18	х																							
41		11																												
41	23	11	72	41	55	18																								
41		11																												
41		11			57																									
41		11																												



GPS	S Co	oord	dina		,	(Ra	ke												Vis	ual						
Lat(h)	Lat(m)	Lat(s)	Long(h)	Long(m)	Long(s)	Accuracy(ft)	RP	LLP	CA	EM	WWL	YWL	BW	Е	ΜV	MS	СТ	^	RP'	LLP'	CA'	EM'	WWL'	'YWL'	BW'	Ē	'M'	'SW	CT	~
41	23	11	72	41	59	20																								
41	23	11	72	42	0	21																								
41	23	11	72	42	1	20																Х								
41	23	11	72	42	2	21	Х													Х		Х								
41	23	12	72	42	2	19	Х												Х			Х								
41	23	12	72	42	1	17																								
41	23	12	72	42	0	16																								
41	23	12	72	41	59	16																								
41	23	12	72	41	58	16																								
41	23	12	72	41	57	16																								
41	23	12	72	41	56	17																								
41	23	12	72	41	55	16																								
41	23	12	72	41	54	18																								
41	23	12	72	41	53	15																								
41	23	12	72	41	52	16	Х																							
41	23	12	72	41	51	16	Х													Х										
41	23	12	72	41	50	16	Х												Х	Х	Х									
41	23	12	72	41	49	19	Х												Х	Х										
41	23	12	72	41	48	18	Х												Х	Х										
41	23	12	72	41	47	16	Х												Х	Х	Х									Х
41	23	12	72	41	46	18	х												Х	Х		Х	Х							
41	23	13	72	41	55	16																								
41	23	13	72	41	56	17																								
41	23	13	72	41	57	16																								
41	23	13	72	41	58	16																								
41	23	13	72	41	59	18																								
41	23	13	72	42	0	16																								
41	23	13	72	42	1	17																								
41	23	13	72	42	2	18	х												Х		Х									
41	23	13	72	41	46	16	Х			Х									Х			Х								х
41	23	13	72	41	47	16	Х												Х											
41	23	13	72	41	48	16	х												Х											
41	23	13	72	41	49	15	Х												Х											
41	23	13	72	41	50	15	Х																							
41	23	13	72	41	51	15	Х																							



GPS					,	(00				Ra	ke												Vis	ual						
Lat(h)	Lat(m)	Lat(s)	Long(h)	Long(m)	Long(s)	Accuracy(ft)	RP	LLP	CA	EM	WWL	YWL	BW	Е	ΝN	SW	СТ	~	RP'	LLP'	CA'	EM'	WWL'	'YWL	BW'	Ē	'M'	'SW	СŢ	^'
41	23	13	72	41	52	15																								
41	23	13	72	41	53	15																								
41	23	13	72	41	54	16																								
41	23	14	72	42	1	17	Х												Х		Х		Х							
41	23	14	72	42	0	16																								
41	23	14	72	42	0	16																								
41	23	14	72	41	59	17																								
41	23	14	72	41	58	16																								
41	23	14	72	41	57	16																								
41	23	14	72	41	56	16																								
41	23	14	72	41	55	16																								
41	23	14	72	41	54	17																								
41	23	14	72	41	53	17																								
41	23	14	72	41	52	17																								
41	23	14	72	41	51	16	Х																							
41	23	14	72	41	50	17	Х																							
41	23	14	72	41	49	16	Х																							
41	23	14	72	41	48	17	Х												Х											
41	23	14	72	41	47	16	Х												Х	Х	Х	Х								Х
41	23	15	72	41	47	15	Х												Х	Х	Х									Х
41	23	15	72	41	48	16	Х																							
41	23	15	72	41	49	16	Х																							
41	23	15	72	41	50	14	Х																							
41	23	15	72	41	51	14	Х																							
41	23	15	72	41	52	15	Х																							
41	23	15	72	41	53	16																								
41	23	15	72	41	54	16																								
41	23	15	72	41	55	16																								
41	23	15	72	41	56	16																								
41	23	15	72	41	57	16																								
41	23	15	72	41	58	16																								
41	23	15	72	41	59	16																								
41	23	15	72	42	0	16																								
41	23	15	72	42	1	16	Х												Х											
41	23	16	72	42	0	18	Х												Х		Х		Х							



GP	S Co	oord	lina		,	(00)				Ra	ke												Vis	ual						
Lat(h)	Lat(m)	Lat(s)	Long(h)	Long(m)	Long(s)	Accuracy(ft)	RP	LLP	CA	EM	WWL	YWL	BW	Ш	ν	MS.	ст	>	RP'	LLP'	CA'	EM'	WWL'	'YWL'	BW'	Ē	'M'	'SW	СŢ	~
41	23	16	72	41	59	18																								
41	23	16	72	41	58	18																								
41	23	16	72	41	57	16																								
41	23	16	72	41	56	16																								
41	23	16	72	41	55	16																								
41	23	16	72	41	54	15																								
41	23	16	72	41	53	14																								
41	23	16	72	41	52	14		Х		Х										Х		Х								
41	23	16	72	41	51	14		Х		Х										Х										
41	23	16	72	41	50	15	Х																							
41	23	16	72	41	49	14	Х																							
41	23	16	72	41	48	16	Х													Х										
41	23	16	72	41	47	17	Х	Х											Х	Х										
41	23	16	72	41	46	17	Х	Х										Х	Х	Х	Х	Х								х
41	23	16	72	41	60	16	Х												Х		Х		Х							х
41	23	17	72	41	52	17	Х												х	Х		Х				Х				
41	23	17	72	41	53	13	Х			х												Х								
41	23	17	72	41	54	13																								
41	23	17	72	41	55	13																								
41	23	17	72	41	56	16																								
41	23	17	72	41	57	13																								
41	23	17	72	41	58	16																								
41	23	17	72	41	59	18																Х								
41	23	17	72	41	60	17	Х												х											
41	23	17	72	41	46	18					Х	Х							х	Х	х									х
41	23	17	72	41	47	17	х	х												Х										
41	23	17	72	41	48	17	Х																							
41	23	17	72	41	49	20				х																				
41	23	17	72	41	50	17																Х								
41	23	17	72	41	51	17		Х												Х		Х								
41	23	17	72	42	0	25	Х												х		х									
41	23	18	72	41	59	17	Х															Х								
41	23	18	72	41	58	16																								
41	23	18	72	41	57	16																								
41	23	18	72	41	56	16	х													Х										



			ant			(co	ntir	nue										1	1											
GP	S Co	oor	dina	tes						Ra	ke	1	1					_					Vis	ual						
Lat(h)	Lat(m)	Lat(s)	Long(h)	Long(m)	Long(s)	Accuracy(ft)	RP	LLP	CA	EM	WWL	YWL	BW	Е	ΜV	WS	СТ	Λ	RP'	LLP'	CA'	EM'	WWL'	'YWL'	BW'	ш	'M'	'NS'	СŢ	.>
41	23	18	72	41	55	16	х													Х										
41	23	18		41	54	17		х										Х		Х		Х				Х				х
41	23	18		41	54	15																								
41	23	18	72	41	53	15	х												х							Х				
41	23	18	72	41	52	15	х	Х												Х		Х								х
41	23	18	72	41	51	15	х													Х										
41	23	18	72	41	50	16																								
41	23	18	72	41	49	16																								
41	23	18	72	41	48	16	х																							
41	23	18	72	41	47	16	х													Х										
41	23	18	72	41	46	18					Х	Х											Х	Х						
41	23	18	72	41	60	24													Х		Х									Х
41	23	19	72	41	45	21	Х												Х		Х	Х								Х
41	23	19	72	41	46	20	Х																							
41	23	19	72	41	47	18	Х																							
41	23	19	72	41	48	16																								
41	23	19	72	41	49	16																								
41	23	19	72	41	50	17																								
41	23	19	72	41	51	17	Х			Х										Х		Х								
41	23	19	72	41	52	17	Х			Х										Х		Х								
41	23	19	72	41	53	16	Х																							
41	23	19	72	41	54	16	Х													Х										
41	23	19	72	41	55	16	Х		Х											Х	Х	Х								
41	23	19	72	41	56	16		Х												Х	Х									
41	23	19	72	41	57	16	Х	Х	Х	Х										Х	Х	Х								
41	23	19		41	58	16		Х						Х					Х							Х				Х
41			72			18		Х						Х				Х	X	Х	Х									Х
41			72			16																								
41			72																											
41			72																											
41			72			17																								
41			72			22													Х											
41			72			30		Х													Х									Х
41			72			15														Х										
41	23	20	72	41	57	16	Х	Х											Х	Х										



GPS	S Co	oord			vcy	(Ra	ke												Vis	ual						
Lat(h)	Lat(m)	Lat(s)	Long(h)	Long(m)	Long(s)	Accuracy(ft)	RP	LLP	CA	EM	WWL	YWL	BW	Е	MV	SW	СТ	^	RP'	LLP'	CA	EM'	WWL'	'YWL'	BW'	ш	VM'	'SW	СŢ	~
41	23	20	72	41	56	16	х																							
41	23	20	72	41	55	16	х										Х													
41	23	20	72	41	54	16	х																							
41	23	20	72	41	53	14	х														Х									
41	23	20	72	41	52	14	х															Х								
41	23	20	72	41	50	14																								
41	23	21	72	41	60	30	х												Х		Х					Х			х	Х
41	23	21	72	41	59	20	х	Х											Х	Х	Х									
41	23	21	72	41	58	21	х	Х																						
41	23	21	72	41	57	21	х																							
41	23	21	72	41	56	21	х															Х								
41	23	21	72	41	55	22		Х												Х										
41	23	22	72	41	60	34	х											Х	Х	Х	Х	Х								х
41	23	22	72	41	59	19	х												Х	Х										
41	23	22	72	41	58	19	х																							
41	23	22	72	41	57	21																								
41	23	23	72	41	59	18	х	Х			Х							Х	Х	Х	Х	Х	Х							Х
41	23	23	72	41	58	19	х																							
41	23	23	72	41	57	19																								
41	23	24	72	41	58	17	Х											Х	Х		Х									Х
41	23	24	72	41	58	17	х																							
41	23	24	72	41	57	19	x																							
41	23	24	72	41	56	19																								
41	23	25	72	41	58	17	Х											Х	Х		Х									
41	23	25	72	41	57	17	Х																							
41	23	25	72	41	26	17																								
41	23	27	72	41	44	0																								
41	23	27	72	41	45	0																								
41	23	27	72	41	46	0																								
41	23	27	72	41	47	0																								
41	23	27	72	41	48	0																								
41	23	27	72	41	49	0																								
41	23	28	72	41	56	0																								
41	23	28	72	41	55	0																								
41	23	28	72	41	54	0																								



GPS					,	(00				Ra	ke												Vis	ual						
Lat(h)	Lat(m)	Lat(s)	Long(h)	Long(m)	Long(s)	Accuracy(ft)	RP	LLP	CA	EM	WWL	YWL	BW	ш	MV	WS	СТ	>	RP'	LLP'	CA'	EM'	WWL'	YWL'	BW'	Ē	'W'	'SW	СŢ	~
41	23	28	72	41	53	0																								
41	23	28	72	41	52	0																								
41	23	28	72	41	51	0																								
41	23	28	72	41	50	0																								
41	23	28	72	41	49	0																								
41	23	28	72	41	48	0																								
41	23	28	72	41	47	0																								
41	23	28	72	41	46	17																								
41	23	28	72	41	45	19	Х																							
41	23	28	72	41	44	18	Х												Х	Х										
41	23	29	72	41	44	19																								
41	23	29	72	41	45	0																								
41	23	29	72	41	46	0																								
41	23	29	72	41	47	0																								
41	23	29	72	41	48	0																								
41	23	29	72	41	49	0																								
41	23	29	72	41	50	0																								
41	23	29	72	41	51	0																								
41	23	29	72	41	52	0																								
41	23	29	72	41	53	0																								
41	23	29	72	41	54	0																								
41	23	29	72	41	55	0																								
41	23	29	72	41	56	0																								
41	23	29	72	41	43	0	Х												Х											
41	23	30	72	41	56	0																								
41	23	30	72	41	55	0	Х																							
41	23	30	72	41	54	0	Х							Х																
41	23	30	72	41	53	0																								
41	23	30	72	41	52	0																								
41	23	30	72	41	51	0																								
41	23	30	72	41	50	0																								
41	23	30	72	41	49	0																								
41	23	30	72	41	48	0																								
41	23	30	72	41	47	0																								
41	23	30	72	41	46	0																								



GPS					vcy	(Ral	ke												Vis	sual	I					
Lat(h)	Lat(m)	Lat(s)	Long(h)	Long(m)	Long(s)	Accuracy(ft)	RP	LLP	CA	EM	MWL	YWL	BW	Е	ΜV	MS	СТ	٨	RP'	LLP'	CA'	EM'	WWL'	'YWL'	BW'	Ē	'M'	'SW	сŢ	^
41	23	30	72	41	45	0																								
41	23	30	72	41	44	19																								
41	23	30	72	41	43	17	Х																							
41	23	30	72	41	43	0	Х		Х																					
41	23	31	72	41	44	16	Х																							
41	23	31	72	41	45	0																								
41	23	31	72	41	46	0																								
41	23	31	72	41	47	0																								
41	23	31	72	41	48	0																								
41	23	31	72	41	49	0																								
41	23	31	72	41	50	0																								
41	23	31	72	41	51	0																								
41	23	31	72	41	52	0																								
41	23	31	72	41	53	16																								
41	23	31	72	41	54	16																								
41	23	31	72	41	55	0																								
41	23	31	72	41	56	0																								
41	23	31	72	41	43	0	Х																							
41	23	31	72	41	43	0	Х		Х									Х												
41	23	32	72	41	56	0																								
41	23	32	72	41	55	0																								
41	23	32	72	41	54	0																								
41	23	32	72	41	53	0																								
41	23	32	72	41	52	0																								
41	23	32	72	41	51	0																								
41	23	32	72	41	50	0																								
41	23	32	72	41	49	0																								
41	23	32	72	41	48	0																								
41	23	32	72	41	47	0																								
41	23	32	72	41	46	0																								
41	23	32	72	41	45	0																								
41	23	32	72	41	43	0	Х												Х	Х	Х	Х								Х
41	23	32	72	41	44	0	Х																							
41	23	33	72	41	43	0																								
41	23	33	72	41	44	20	Х												Х											
41	23	33	72	41	45	0																								
41	23	33	72	41	46	0																								
41	23	33	72	41	47	0																								



GP			dina		,	(00				Ra	ke												Vis	ual						
Lat(h)	Lat(m)	Lat(s)	Long(h)		Long(s)	Accuracy(ft)	RP	LLP	CA		WWL	YWL	BW	ш	ΝΛ	MS	СТ	Λ	RP'	LLP'	CA		-,		BW'	ш	VM'	'SW	сŢ	^
41	23	33	72	41	45	0																								
41	23	33	72	41	46	0																								
41	23	33	72	41	47	0																								
41	23	33	72	41	48	0																								
41	23	33	72	41	49	0																								
41	23	33	72	41	50	0																								
41	23	33	72	41	51	0																								
41	23	33	72	41	52	0																								
41	23	33	72	41	53	0																								
41	23	33	72	41	54	0																								
41	23	33	72	41	55	0																								
41	23	33	72	41	56	0																								
41	23	34	72	41	56	0																								
41	23	34	72	41	55	0																								
41	23	34	72	41	53	0	Х																							
41	23	34	72	41	53	18																								
41	23	34	72	41	52	0																								
41	23	34	72	41	51	0																								
41	23	34	72	41	50	0																								
41	23	34	72	41	49	0																								
41	23	34	72	41	48	0																								
41	23	34	72	41	47	0																								
41	23	34	72	41	46	0																								
41	23	34	72	41	45	0																								
41	23	34	72	41	44	0	Х												Х		Х									
41	23	34	72	41	45	16																								
41	23	34	72	41	52	17																								
41	23	34	72	41	53	16	Х	Х												Х	Х	Х								
41	23	34	72	41	44	18	Х												Х		Х									
41	23	35	72	41	45	17																								
41	23	35	72	41	53	15	Х												Х											
41	23	35	72	41	52	14																								
41	23	35	72	41	52	16																								
41	23	35	72	41	44	18																								
41	23	36	72	41	45	18																								



			ant		vey	(co	ntir	nue		Ra								i	1											
GP	S Co	oor	dina	tes						1			Visual																	
Lat(h)	Lat(m)	Lat(s)	Long(h)	Long(m)	Long(s)	Accuracy(ft)	RP	LLP	CA	EM	WWL	YWL	BW	Е	νM	MS	СТ	٨	RP'	LLP'	CA'	EM'	'WWL'	'YWL'	BW'	Ŀ	'W'	'NS'	сŢ	^
41	23	36	72	41	53	16	х													Х			Х							х
41	23		72	41	52																									
41	23	36	72	41	44		х																							
41	23	37	72	41	45	16																								
41	23	37	72	41	53	16	Х												х											х
41	23	37	72	41	52	16																								
41	23	37	72	41	44	17				Х												Х								х
41	23	37	72	41	44	19																								
41	23	38	72	41	45	16																								
41	23	38	72	41	53	16	Х												Х	Х										Х
41	23	38	72	41	52	16																								
41	23	38	72	41	44	18																								
41	23	38	72	41	44	27																								
41	23	39	72	41	45	16																								
41	23	39	72	41	53	18	Х												Х	Х										Х
41	23	39	72	41	52	16																								
41	23	39	72	41	44	18																Х								
41	23	40	72	41	45	16																								
41	23	40	72	41	53		Х												Х			Х								
41	23	40	72	41	53	18	Х												Х		Х	Х								
41	23	40	72	41	52	18																								
41	23	40	72	41	44	18	Х												Х			Х								
41	23	40	72	41	44	18	Х												Х			Х								
41	23	41	72	41	53	18	Х											Х	Х	Х		Х								Х
41	23	41	72	41	52	16																								
41	23	41	72	41	44	18		Х											Х	Х										
41	23	41			45	17																								
41																			Х			Х								
41			72						X												Х									
41			72																											
41		42		41															Х			Х								
41			72			27													Х		Х	Х								
41		42																												
41					53														Х		Х	Х								
41	23	42	72	41	52	20	Х																							



$ \begin{array}{ $	GPS	S Co	oord	dina		,	(Rake												Visual												
41 23 42 72 41 49 16	Lat(h)	Lat(m)	Lat(s)	Long(h)	Long(m)	Long(s)	Accuracy(ft)	RP	LLP	CA	EM	MWL	YWL	BW	Е	ΜV	MS	СТ	>	RP'	LLP'	CA	EM'	WWL'	'YWL'	BW'	Ē	'M'	'SM	CT	~	
41 23 42 72 41 44 18 X<	41	23	42	72	41	51	20	Х															Х									
41 23 42 72 41 44 18 X X X X X X 41 23 42 72 41 45 17 X X X X X X X 41 23 43 72 41 49 20 X	41	23	42	72	41	50	18	Х																								
41 23 42 72 41 45 17 X<	41	23	42	72	41	49	16																									
44 22 43 72 41 50 19 X X X X X X 41 23 43 72 41 49 20 X X X X X X 41 23 43 72 41 48 20 X X X X X X X 41 23 43 72 41 44 20 X X X X X X X 41 23 43 72 41 44 24 X X X X X X X 41 23 43 72 41 45 16 X	41	23	42	72	41	44	18	Х												Х			Х									
41 23 43 72 41 50 19 X 1<	41	23	42	72	41	45	17																									
41 23 43 72 41 49 20 X Image: Constraint of the constraint	41	23	43	72	41	51	20	Х							Х					Х												
41 23 43 72 41 48 20 X<	41	23	43	72	41	50	19	Х																								
41 23 43 72 41 47 20 X<	41	23	43	72	41	49	20	Х																								
41 23 43 72 41 44 24 X<	41	23	43	72	41	48	20	Х																								
41 23 43 72 41 44 19 X<	41	23	43	72	41	47	20	Х																								
41 23 43 72 41 45 16 x x x x x 41 23 43 72 41 46 16 x x x x x 41 23 43 72 41 52 19 x x x x x 41 23 43 72 41 44 22 x x x x x x 41 23 43 72 41 44 22 x x x x x x 41 23 43 72 41 45 17 x x x x x 41 23 43 72 41 51 17 x <td< td=""><td>41</td><td>23</td><td>43</td><td>72</td><td>41</td><td>44</td><td>24</td><td>Х</td><td>Х</td><td></td><td></td><td></td><td></td><td></td><td></td><td></td><td></td><td></td><td></td><td>Х</td><td>Х</td><td>Х</td><td>Х</td><td></td><td></td><td></td><td></td><td></td><td></td><td></td><td>Х</td></td<>	41	23	43	72	41	44	24	Х	Х											Х	Х	Х	Х								Х	
41 23 43 72 41 46 16 X<	41	23	43	72	41	44	19	Х												Х	Х	Х										
41 23 43 72 41 52 19 X<	41	23	43	72	41	45	16	Х														Х										
41 23 43 72 41 44 22 X<	41	23	43	72	41	46	16	Х															Х									
41 23 43 72 41 45 17 X<	41	23	43	72	41	52	19	Х							х								Х									
41 23 43 72 41 45 17 X<	41	23	43	72	41	44	22		Х										Х	х	Х		Х								х	
41 23 44 72 41 52 25 X<	41	23	43	72	41	45	17	х																								
41 23 44 72 41 51 21 X<	41	23	43	72	41	45	17	х												х												
41 23 44 72 41 50 21 X<	41	23	44	72	41	52	25	х												х												
41 23 44 72 41 49 21 X<	41	23	44	72	41	51	21	х												х		х										
41 23 44 72 41 48 21 X<	41	23	44	72	41	50	21	х												х	Х											
41 23 44 72 41 47 22 X<	41	23	44	72	41	49	21	х												х												
41 23 44 72 41 46 21 X<	41	23	44	72	41	48	21	х												х	Х											
41 23 44 72 41 45 16 X<	41	23	44	72	41	47	22	х												х	Х											
41 23 44 72 41 43 19 X<	41	23	44	72	41	46	21	х	Х											х	Х											
41 23 45 72 41 44 16 X<	41	23	44	72	41	45	16	х	Х											х	Х											
41 23 45 72 41 44 16 X<	41	23	44	72	41	43	19	х										Х		х	Х	х									х	
41 23 45 72 41 43 16 X<	41																							Х								
41 23 45 72 41 46 16 X<	41																															
41 23 45 72 41 46 16 X<																																
41 23 45 72 41 47 17 X<																																
41 23 45 72 41 48 16 X<																																
41 23 45 72 41 49 16 X X A A A A A A A A A A A A A A A A A																																
	41																															



			ant		vey	(co	ntir	nue										1	1												
GP	S Co	ooro	dina	tes				1		Ra	ke		I				-	Visual													
Lat(h)	Lat(m)	Lat(s)	Long(h)	Long(m)	Long(s)	Accuracy(ft)	RP	LLP	CA	EM	WWL	ΥWL	BW	Е	νM	MS	ст	Λ	RP'	LLP'	CA'	EM'	WWL'	'YWL'	BW'	ш	'W'	'SW	сŢ	~	
41	23	45	72	41	51	18	х	х											х	х	Х									_	
41	23	45	72	41	52	17	х												х	Х											
41	23	46	72	41	50	17	х	Х									Х														
41	23	46	72	41	49	46	х												х	Х	Х										
41	23	46	72	41	48	16	х												х	Х											
41	23	46	72	47	16	0	х	Х											х	Х	Х	Х									
41	23	46	72	41	46	16	Х	Х	Х										Х	Х	Х	Х									
41	23	46	72	45	17	0	Х	Х											Х	Х											
41	23	46	72	41	44	18					Х			Х					Х	Х	Х		Х								
41	23	46	72	41	43	0					Х												Х								
41	23	46	72	41	44	19	Х	Х											Х		Х	Х	Х				Х			Х	
41	23	46	72	41	52	17	Х												Х	Х										Х	
41	23	46	72	41	51	17	Х												Х	Х											
41	23	47	72	41	44	19	Х	Х			Х						Х		Х	Х	Х		Х							Х	
41	23	47	72	41	45	18	Х	Х											Х	Х	Х	Х	Х							Х	
41	23	47	72	41	46	18	Х												Х	Х	Х		Х				Х				
41	23	47	72	41	47	18		Х											Х	Х	Х										
41	23	47	72	41	48	16		Х											Х	Х											
41	23	47	72	41	49	16		Х											Х	Х											
41	23	47	72	41	50	17	Х	Х											Х	Х	Х										
41	23	47	72	41	51	16		Х											Х	Х						_					
41	23	47	72	41	52	19	Х												X	Х											
41	23	48	72	41	45	17			X								X				X	X	X			Х	Х		Х		
41	23	48	72	41	46	17	X		X		X						X		~		X	X	X		X	_					
41	23	48	72	41	47	17	X	X	Х		Х						Х		X	X	Х	Х	Х		Х						
41	23	48	72	41	48	18		X						_		_			X	X						_					
41					49														X			v									
41 41	23		72 72		50 51	16 17		Х											X		X X					_					
41					52						Х							X			X			х		_			х		
41	23				47						X						х				X								X		
41	23				51						~						~			~	~	X		х		_			~		
41					50	16		х									Х			х		X		X		х					
41	23				49	17													Х												
41			72		48	18													X												



Aqu	Jatic	: Pla	ant	Sur	vey	(CO	ntir	nue	a)																								
GP	S Co	oord	dina	tes		Rake														Visual													
Lat(h)	Lat(m)	Lat(s)	Long(h)	Long(m)	Long(s)	Accuracy(ft)	RP	LLP	CA	EM	WWL	YWL	BW	Ш	NM	SM	СТ	Λ	RP'	LLP'	CA	EM'	WWL'	YWL'	BW'	Ŀ	'M'	'SW	СŢ	Ņ			
41	23	50	72	41	47	19	х	х	х	х					х		х		х		х	х	Х										
41	23	50	72	41	48	19	Х		Х				Х	Х			Х		х	Х	х	Х			Х	Х							
41	23	50	72	41	49	19	Х	х											х	Х		Х											
41	23	50	72	41	50	19	Х												х	Х		Х	Х										
41	23	50	72	41	51	18	Х												х	Х			Х										
41	23	51	72	41	48	18													х														
41	23	51	72	41	47	23	Х	х		Х			Х	Х			Х		х		х	Х	Х										
41	23	52	72	41	47	19	Х		Х	Х									х		х				Х	Х	Х		Х				
41	23	52	72	41	48	22	Х	Х						Х					х		х	Х	Х		Х								
41	23	53	72	41	47	25	Х												х		х	Х	Х	Х			Х		Х				
41	23	53	72	41	47	22	Х		Х										х		х	Х					Х						
41	23	54	72	41	47	19	Х			Х	Х								х	Х		Х	Х						Х				
41	23	54	72	41	47	22	Х		Х	Х		х					Х		х		х	Х	Х	Х									
41	0	59	72	42	8	0													х		Х	Х	Х					Х	Х				



Diagrams of Aquatic Plants

From:

- Crow, G.E. and C. B. Hellquist. 2000. Aquatic and Wetland Plants of Northeastern North America. Volume One Pteridophytes, Gymnosperms, and Angiosperms: Dicotyledons. Madison, Wisconsin. The University of Wisconsin Press. 480 pp.
- Crow, G.E. and C. B. Hellquist. 2000. Aquatic and Wetland Plants of Northeastern North America. Volume Two Angiosperms: Monocotyledons. Madison, Wisconsin. The University of Wisconsin Press. 400 pp.



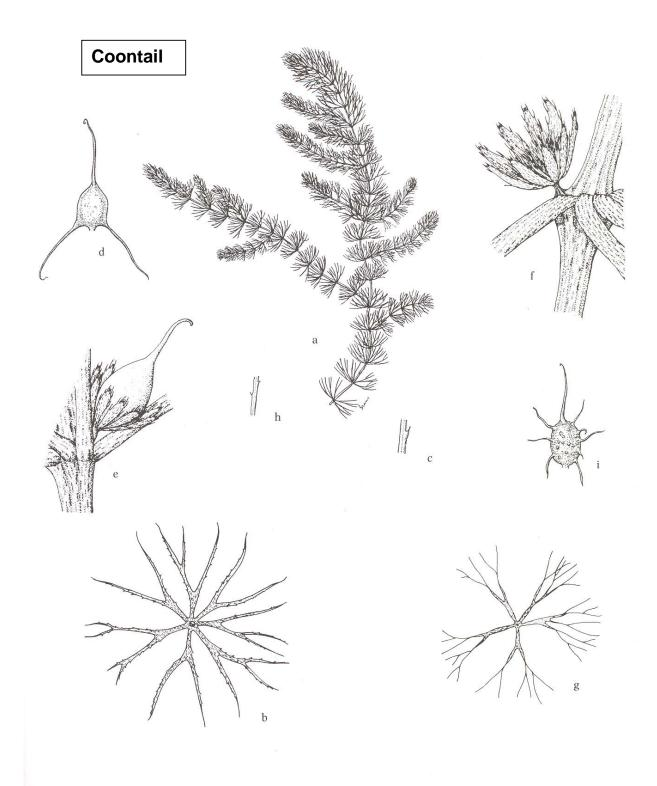


Fig. 53. *Ceratophyllum demersum:* a. habit (NHAES); b. leaf whorl (NYSM); c. leaf segment, showing broad-based marginal tooth (NHAES); d. fruit (NHAES). *Ceratophyllum echinatum:* e. pistillate flower (NYSM); f. staminate flower (NYSM); g. leaf whorl (NYSM); h. leaf segment (NHAES); i. fruit (NHAES).







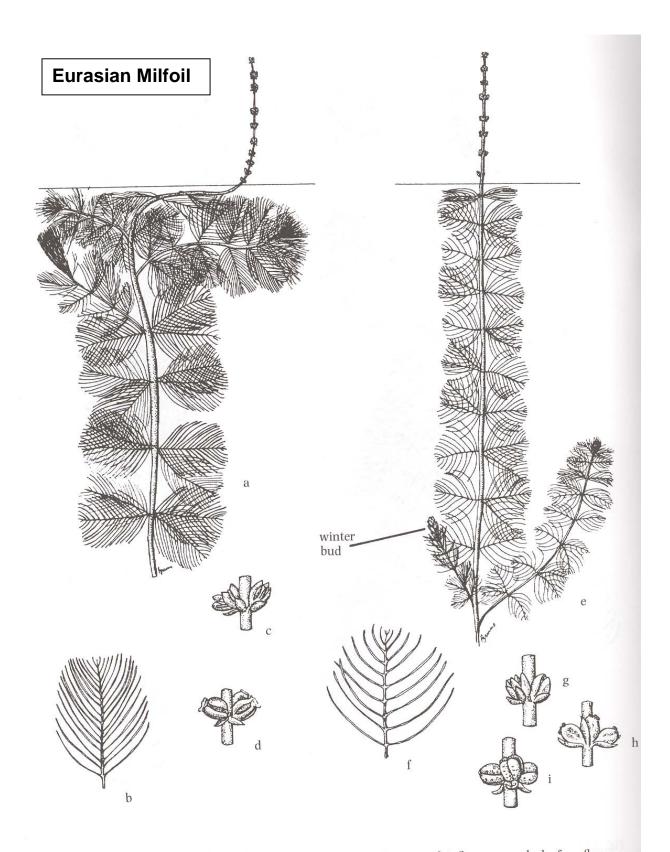


Fig. 160. Myriophyllum spicatum: a. habit, submersed form with emersed inflorescence; b. leaf; c. flowers; d. fruits (NHAES).
Myriophyllum sibiricum: e. habit, submersed form with emersed inflorescence; f. leaf; g. flowers; h. immature fruit; i. mature fruit (NHAES).



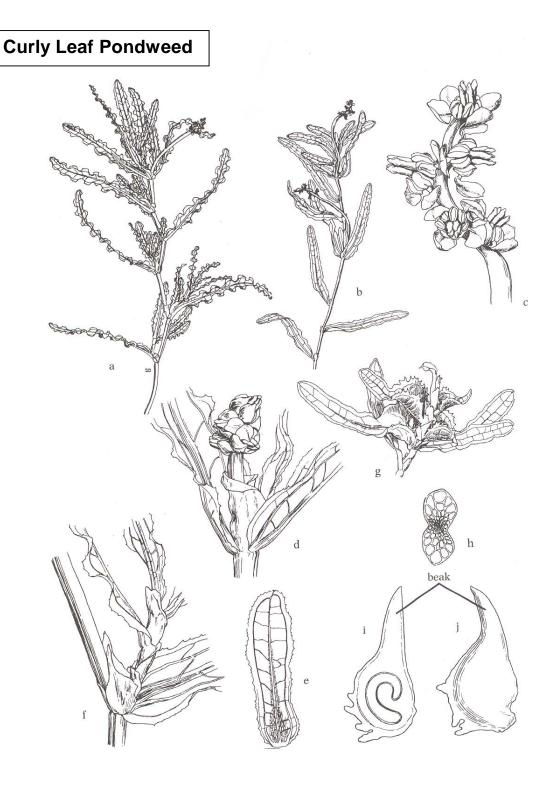


Fig. 381. *Potamogeton crispus:* a, b. upper portion of plant; c. young inflorescence; d. inflorescence; e. leaf; f. section of stem with leaf bases and stipules; g. winter bud; h. stem, cross-section; i, j. fruit (Mason).



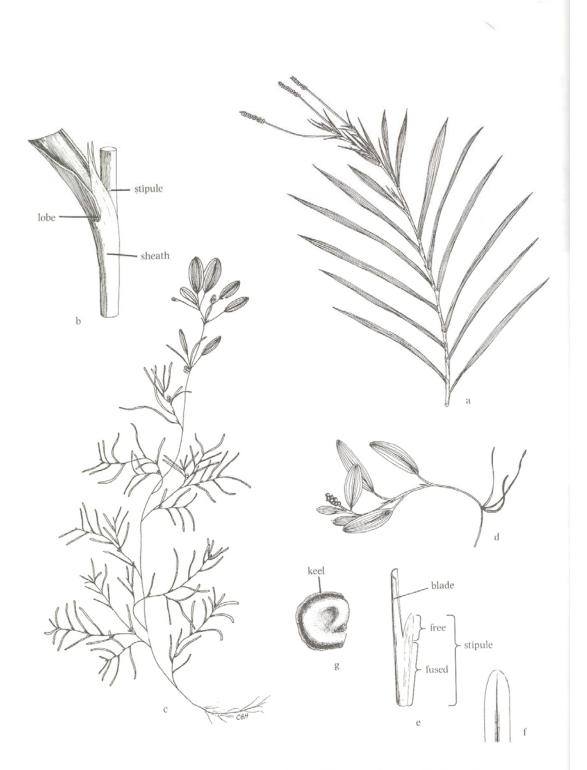



Fig. 371. Potamogeton robbinsii: a. upper portion of plant (PB); b. section of stem with leaf base (F). Potamogeton spirillus: c. habit (NHAES); d. upper portion of plant (F); e. leaf base with stipule (F); f. leaf apex (F); g. fruit (F).


















CTDEP Permit





STATE OF CONNECTICUT DEPARTMENT OF ENVIRONMENTAL PROTECTION



GREG BUGBEE STATE OF CONNECTICUT, AGRICULTURAL EXPERIMENT STATION PO BOX 1106 NEW HAVEN, CT 06504-

Dear Applicant:

This letter is to confirm the receipt of the following application package:

Permit Type: AQUATICS

LAKE QUONNIPAUG IN GUILFORD - NO GIS# GIVEN

Your application has been assigned the following application number: 200300671 Please include this number on all correspondence regarding this application.

As of today, the following materials have been received:

ITEM	REQUIRED FEE FEE RECEIVED		FEE RECEIVED	RECEIVED ON	
Application Package					FEBRUARY 27, 2003
Application Fee:	ş	25.00	Ş	25.00	FEBRUARY 27, 2003

If there are any questions regarding this notice, please feel free to contact the Central Permit Processing Unit at (860)424-4004.

Your application has been forwarded to the appropriate permit program. As a reminder, depending on the type of permit you are seeking, you may be required to publish notice of your application in accordance with Section 22a-6g of the General Statutes and submit a copy of such notice to DEP. If this is the case, DEP will not process your application further until we have received the certified copy of such notice.

If you have specific technical questions regarding your application, please contact the permit program directly:

PESTICIDES PROGRAM, (860) 424-3369

Please be aware that any work without the permits or authorizations required by

Section 22a-66z CGS

is a violation of state law, and may subject you to enforcement action. Also, the application review process is a continuing one. The department may request further information to evaluate your application.

Thank You.

Sincerely,

Central Permit Processing Unit

(Printed on Recycled Paper) 79 Elm Street * Hartford, CT 06106 - 5127 http://dep.state.ct.us An Equal Opportunity Employer



TICUT DEPLO
S State and the
T A
BAMENTAL PROTECT

STATE OF CONNECTICUT DEPARTMENT OF ENVIRONMENTAL PROTECTION

DEP USE ONLY

Permit Application Transmittal Form

Please complete this transmittal form in accordance with the instructions in order to ensure the proper handling of your application(s) and the associated fee(s). Print legibly or type.

79 Elm Street

Central Permit Processing Unit

Hartford, CT 06106-5127

Part I: Applicant Information

Applicant: The Connecticut Agricultural Experiment Company Name or, if applicant is an individual, write Title (Mr, Ms, Dr) First Name Middle	name in the following format:
Mailing Address: P.O. Box 1106	
City/Town: New Haven	State: CT Zip Code: 06504-
Business Phone: 203-974-8512	ext.: Fax: 203-974-8502
Contact Person: Greg Bugbee	Phone: 203-974-8512 ext.
Applicant (check one): individual company	federal gov't State agency municipality
If a Company, list company type (e.g., corporation, limit	ted partnership, etc.):
Check if any co-applicants. If so, attach additiona above.	I sheet(s) with the required information as supplied
Please provide the following information to be used for	billing purposes only, if different:
Company/Individual Name:	
Mailing Address:	
City/Town:	State: Zip Code: -
Contact Person:	Phone: ext.

Part II: Project Information

Brief Description of Project: (Example: Development of a 50 slip marina on Long Island Sound) Application of aquatic herbicide to Lake Quonnipaug.

Location (City/Town): Guilford Other Project Related Permits (not included with this form): Issuing Submittal Issuance Denial Permit # Authority Date Date Date Permit Description 11 11 11 11 11 11 11 11 11

DEP-APP-001

1 of 4

Rev. 04/17/01



New, Mod. or Renew	Individual Permit Applications	Initial Fees	No. of Permits Applied For	Total Initial Fees	Original + Required Copies	
	AIR EMISSIONS					
	New Source Review	\$500.00			1+0	
	Title V Operating Permits	none			1+0	
	WATER DISCHARGES					
	To Groundwater	\$700.00			1+2	
	To Surface Water (NPDES)	\$700.00			1+2	
	To Sanitary Sewer (POTW)	\$700.00			1+1	
	INLAND WATER RESOURCES					
	Inland Wetlands and Watercourses	none				
	Stream Channel Encroachment Lines	ı			1+5	
	Inland 401 Water Quality Certification	none			1	
	Water Diversion				1+5	
		1				
	Dam Construction	none			1+2	
_	Flood Management Certification	none			1+1	
	OFFICE OF LONG ISLAND SOUND PROGRAMS					
	Structures and Dredging/Tidal Wetlands	\$350.00			1+3	
-	Coastal 401 Water Quality Certification	none			1+3	
1	Certificate of Permission	\$200.00			1+2	
_	WASTE MANAGEMENT				1.0	
	Waste Transportation	ι			1+0	
	Solid Waste Facilities	ι			1+2	
	RCRA Closure Plan	\$2500.00		-	1 + 0	
	RCRA Post Closure	\$2500.00			1+0	
	CGS Section 22a-454 Waste Facilities	ı			1+1	
	Hazardous Waste Treatment, Storage and Disposal Facilities	1			1+1	
	Aquatic Pesticide Application	\$ 25.00	1	\$25.00	1+0	
	Aerial Pesticide Application		-		1+2	
		l				
	Marine Terminal License	\$125.00 Subtotal=			1+0	
			_			
	GENERAL PERMITS and AUTHORIZATIONS Subtots Enter subtotals from Part IV, pages 3 & 4 of this form Subtots		-			
	то	\$25.00				
	Indicate whether municipal discount or state waiver applies. Less Applicable Discount =					
	AN	\$25.00				
Chec	Check # = Check or money order should be made payable to: ADepartment of Environmental Protection=					

Part III: Individual Permit Application and Fee Information

DEP-APP-001

2 of 4

Rev. 04/17/01





Permit Application for the Use of Pesticides in State Waters

Please complete this form in accordance with Section 22a-66z CGS and the instructions (DEP-PEST-INST-200) in order to ensure the proper handling of your application. Print or type unless otherwise noted.

	_	and the local division of the local division
DEP	USE	ONLY

Application No.: Rec'd CPPU:

Part I: Permit Type and Fee Information

Application of Pesticides in State Waters

Fee: \$ 25.00

Part II: Site Location

- Name of Waterbody: Lake Quonnipaug Street address and/or description of location: Route 77 City or Town: Guilford
- 2. GIS/ID No. (If known):

Part III: Applicant Information

1.	Fill in the applicant's name and phone nu (DEP-APP-001).	umber as indicated on	the Permit Application Transmittal Form
	Applicant: The CT Agric. Expt. Station		Phone: 203-974-8512
2.	List primary contact for departmental cor	respondence and inq	uiries, if different than the applicant.
	Name: Greg Bugbee		
	Mailing Address: P.O. 1106		
	City/Town: New Haven	State: CT	Zip Code: 06505-
	Business Phone: 203-974-8512	ext.	Fax: 203-974-8502
	Contact Person: Greg Bugbee	т	itle: Research Scientist
3.	List attorney or other representative, if a	pplicable.	
	Firm Name:		
	Mailing Address:		
	City/Town:	State:	Zip Code: -
	Business Phone:	ext.	Fax:
	Attorney:	Т	Title:

Part III: Applicant Information (continued)

Bureau of Waste Management DEP-PEST-APP-200	1 of 4	Rev. 01/17/01



List the owner(s) of the site(s) to be treated. Check box if additional sheets are attached. Name: The State of CT					
Mailing Address: CTDEP, 79 Elm St.					
City/Town: Hartford	State: CT	Zip Code: 06106-5127			
Business Phone: 860-424-3716	ext.	Fax: 860-424-4055			
Contact Person: Chuck Lee	T	Title: Director of Lakes			
5. List the person or company applying the	List the person or company applying the pesticides.				
Name: Greg Bugbee					
Mailing Address: P.O. Box 1106					
City/Town: New Haven	State: CT	Zip Code: 06504-			
Business Phone: 203-974-8512	ext.	Fax: 203-974-8502			
Contact Person: Greg Bugbee		Title: Research Scientist			
Certification Number: S-1299					

Part IV: Site Information

1.	Is the activity, which is the subject of this application located within the coastal boundary as delineated on DEP approved coastal boundary maps?			
	If yes, you must submit a <i>Coastal Consistency Review Form</i> (DEP-APP-004) with your application as Attachment C.			
2.	(Optional - See Instructions) Is the project site located within an area identified as a habitat for endangered, threatened or special concern species as identified on the "State and Federal Listed Species and Natural Communities Map"? Yes I No Date of Map: / /			
	If yes, complete and submit a <i>Connecticut Natural Diversity Data Base</i> (CT NDDB) <i>Review Request Form</i> (DEP-APP-007) to the address specified on the form.			
	When submitting this permit application, please include copies of any correspondence to the NDDB, including copies of the completed CT NDDB Review Request Form, any field surveys, and any other information which may lead you to believe that endangered or threatened species may or may not be located in the area of your existing or proposed permitted activity, as Attachment D.			
	Has a field survey been conducted to determine the presence of any endangered, threatened or special concern species? X Yes I No If yes, provide:			
	Biologist's Name: Dr. George Knocklien			
	Address: Northeast Aquatic Research			
	and submit a copy of the field survey with your application as Attachment D.			
3.	Type of area to be treated: 🗌 Tidal Waters 🛛 Pond or Lake 🗌 Stream			
4.	4. Name and number of drainage basin (if known): West River, 5110			
Dar	t IV: Site Information (continued)			



Bureau of Waste Management DEP-PEST-APP-200

2 of 4

Rev. 01/17/01



_		7.4					
5.	5. Is the waterbody located in a public water supply watershed? Yes	X No					
6.	Where does the waterbody flow to? West River						
	Is the outflow usually flowing? $igsquare$ Yes \hgodown No \hgodown Can outflow be stopped	d? 🗌 Yes 🖾 N	0				
7.	7. Identify the size of the waterbody: 6000 Length (ft.) 600 W	Vidth (ft.) 112	Acres				
	50Maximum Depth (ft.)10Average Depth (ft.)1120	Volume (Ac-ft)					
8.	8. Portion of the waterbody to be treated: 5.8 Acres NA	Volume (Ac-ft.)					
9.	9. Does the waterbody have public access? X Yes No						
10.	10. Is the waterbody stocked with fish by the state? \Box Yes \Box No						
11.	11. Identify use(s) of waterbody:						
	domestic water supply irrigation watering livestock	🛛 swimming	S fishing				
12	12. Are there any downstream users of the water who may be affected by trea	atment? 🗌 Yes 🕻	No.				
12.	If yes, please explain:		3.00				
	n 300, prodob orphann						
13.	13. Within 1/2 mile of the treatment area, are there any drinking water wells 5	0 ft. or less from the	e shoreline?				
	Yes X No						
14.	14. Identify all plants or animals to be controlled: Eurasian Milfoil, Fanwort,	Water lily					
15	15. Identify all types of fish present: Bass. pickeral. trout, perch, crappie, et	Identify all types of fish present: Bass, pickeral, trout, perch, crappie, eels, sunnies, bluegills, shiners,					
	carp, catfish		-				
16	16. Identify chemicals to be used, the amount per treatment and number of the	mes:					
	Chemical Amount per Treatment	Number of	f Times				
	a) 2,4-D, Navigate 500 lbs/2.5A	1					
	b) Rodeo 8 pints/1.3A	1					
	c)						
17	17. Projected date(s) of pesticide use: May 15 - June 15						
10	18. List prior years in which chemicals were applied to this waterbody:	List prior years in which chemicals were applied to this waterbody:					
10							
10	2001, 2002						

3 of 4

Rev. 01/17/01



Part V: Supporting Documents

IF.

IF.

Be sure to read the instructions (DEP-PEST-INST-200) to determine whether the attachments listed are applicable to your specific activity. Please enter a check mark by the attachments as verification that all applicable attachments have been submitted with this permit application form. When submitting any supporting documents, please label the documents as indicated in this Part (e.g., Attachment A, etc.) and be sure to include the applicant's name as indicated on the Permit Application Transmittal Form.

Attachment A:	An 8-1/2" x 11" copy or original of a USGS Topographic Quadrangle Map (scale 1:24,000) indicating the exact location of the area to be treated.
Attachment B:	Applicant Compliance Information Form (DEP-APP-002) (if applicable)
Attachment C:	Coastal Consistency Review Form (DEP-APP-004) (if applicable)
Attachment D:	Connecticut NDDB Review Request Form (DEP-APP-007) and copies of any correspondence to the NDDB, including copies of any field survey conducted to identify the presence of any endangered, threatened or special concern species (if applicable)

Part VI: Application Certification


The applicant *and* the individual(s) responsible for actually preparing the application must sign this part. An application will be considered insufficient unless *all* required signatures are provided.

to the best of my knowledge and belief. I understand	nable investigation, including my inquiry of the ne submitted information is true, accurate and complete that a false statement in the submitted information may th Section 22a-6 of the Connecticut General Statutes,
I certify that this application is on complete and accura alteration of the text.	ate forms as prescribed by the commissioner without
SIgnature of Applicant	02/20/2003 Date
Gregory J. Bugbee Name of Applicant (print or type)	Research Scientist Title (if applicable)
Signature of Preparer	02/20/2003 Date
Gregory J. Bugbee Name of Preparer (print or type)	Research Scientist Title (if applicable)
Please enter a check mark if additional signatures attach signed copies to this sheet.	s are necessary. If so, please reproduce this sheet and
Note: Please send one copy of your completed applic the appropriate local inland wetland agency.	ation along with the required cover letter (see attached) to
Bureau of Waste Management DEP-PEST-APP-200	4 of 4 Rev. 01/17/0



٦

DEP-PEST-APP-200





CAES Lake Quonnipaug Research Project 2003 Page 54



Connecticut Natural Diversity Data Base Review Request Form

Please complete this form *only* if you have conducted a review which determined that your activity is located in an area of concern.

Name: Greg Bugbee		
Affiliation: The Connecticut Agricultuiral	Experiment Station	
Mailing Address: P.O. Box 1106		
City/Town: New Haven	State: CT	Zip Code: 06504-
Business Phone: 203-974-8512	ext.	Fax: 203-974-8502
Contact Person: Greg Bugbee		Title: Research Scientist
Project or Site Name: Lake Quonnipaug		
Project Location		
Town: Guilford		USGS Quad:
Brief Description of Proposed Activities:		
Research on spot treating aquatic week	is with herbicide.	
Have you conducted a "State and Federal Yes No Date of M Has a field survey been previously conduc special concern species? Yes	1ap: / /	atural Communities Map" review? resence of any endangered, threatened or
If yes, provide the following information an	d submit a copy of the	field survey with this form.
Biologists Name: 1) Dr. George Knocklie	n, 2) Nancy Murray	
Address: 1) Northeast Aquatic Research	n, 2) CTDEP	
If the project will require a permit, list type Aquatic herbicde permit, date of applic		

(See reverse side - you must sign the certification on the reverse side of this form)

DEP-APP-007

1 of 2

Rev. 12/10/99



The Connect	icut Natural Diversity Data Base (CT NDDB) information will be used for:
	permit application
	environmental assessment (give reasons for assessment):
	other (specify):
"I certify that the CT NDDI	the information supplied on this form is complete and accurate, and that any material supplied by B will not be published without prior permission."
Signature	Ant Baffer 02/20/2003 Date

All requests must include a USGS topographic map with the project boundary clearly delineated.

Return completed form to:

NATURAL DIVERSITY DATA BASE/DATA REQUEST ENVIRONMENTAL & GEOGRAPHIC INFORMATION CENTER DEPARTMENT OF ENVIRONMENTAL PROTECTION 79 ELM STREET, STORE LEVEL HARTFORD, CT 06106-5127

* You must submit a copy of this completed form with your registration or permit application.



PAGE: 1 OF RUN DATE: 23-MAY-20



STATE OF CONNECTICUT DEPARTMENT OF ENVIRONMENTAL PROTECTION

STATE OF CONNECTICUT, AGRICULTURAL EXPERIMENT STATION PO BOX 1106 NEW HAVEN CT 06504-

1. This permit is hereby issued pursuant to Section 22a-66z of the General Statutes, and regulations adopted thereunder.

2. This permit 03422 is issued to: STATE OF CONNECTICUT, AGRICULTURAL EXPERIMENT STATION of PO BOX 1106

NEW HAVEN CT 06504-

- 3. This permit authorizes the application of chemicals at the property owned by: STATE OF CONNECTICUT, AGRICULTURAL EXPERIMENT STATION located at: ROUTE 79 GUILFORD
- 4. This permit authorizes the application of chemicals by STATE OF CONNECTICUT, AGRICULTURAL EXPERIMENT STATION .
- 5. This permit is issued on 23-MAY-2003 and will expire on 31-DEC-2003 .
- 6. This permit is subject to the following conditions:
 - a. Permittee may apply the following chemicals to LAKE QUONNIPAUG GIS No.- 9378
- Chemical
 Amount of chemical
 Times Applied

 2, 4-D GRANULAR
 500 POUNDS
 1
 - b. Permittee may conduct the application described in paragraph 6a at least 30 DAYS apart, no more than the number of times specified above, and prior to 31-DEC-03 .

c. The permittee shall follow all restrictions and directions as instructed on the chemical label.

RECEIVED

JUN 0 2 2003

CTAGRICULTURAL EXPERIMENT STATION



d. The permittee shall also adhere to the following specific conditions:

Permit Conditions for Lake Quonnipaug, 2003

- Survey and map the location of private drinking water wells closer than 50 feet from the lake within 500 feet of the 2,4-D treatment area(s) according to the Question #13 on the aquatic permit application form.
- 2. Assure that no treated lake water is used for drinking.
- Determine irrigation uses for lake water according to Item #11 on permit application form and assure that no treated lake water is used for irrigation unless an approved assay indicated that the 2,4-D concentration is 100 ppb or less.
- 4. Identification, location, distribution and density of aquatic vegetation will be conducted for the proposed treatment areas prior to chemical application. Mapped results will be provided to the Connecticut DEP Pesticide Management Division prior to treatment.
- Water quality will be monitored for 2,4D pretreatment and post-treatment according to the description under Materials and Methods, p. 5 of "Control of Invasive Aquatic Weeds in Lake Quonnipaug with Spot Treated Herbicides".
- Post-treatment aquatic vegetation maps prepared during mid-summer and early October 2003 will be submitted to the CTDEP.
- e. For any permit to apply chemicals on a lake or pond with any public access owned by the state or a municipality: The permittee shall, prior to any chemical application authorized by this permit, publish notice of such application and post signs in accordance with Section 22a-66a(h) of the Connecticut General Statutes and regulations adopted thereunder.

For any permit to apply chemicals to a private lake or pond having more than one owner of shoreline property: The permittee shall, prior to any chemical application authorized by this permit, publish notice of such application in accordance with Section 22a-66a(h) of the Connecticut General Statutes and regulations adopted thereunder.

- f. In evaluating the application for this permit and any other document submitted pursuant to this permit, DEP relies on information and data provided by the applicant and on the applicant's representations. If such information proves to be false, deceptive, incomplete or inaccurate, this permit may be modified, suspended or revoked in accordance with Section 22a-3a-5(d) of the Regulations of Connecticut State Agencies, and any unauthorized activities may be subject to enforcement action.
- g. Any document which is required to be submitted by the permittee to DEP under this permit shall be signed by the permittee and by the individual or individuals responsible for actually preparing such document, each of whom shall certify in writing as follows:
 - "I have personally examined and am familiar with the information submitted in this document and all attachments thereto, and I certify that based on reasonable investigation, including my inquiry of those individuals responsible for obtaining the information, the submitted information is true, accurate and complete to the best of my knowledge and belief. I understand that any false statement made in the submitted information may be punishable as a criminal offense, in accordance with Section 22a-6 of the General Statutes, pursuant to Section 53a-157b of the General Statutes, and in accordance with any other applicable statute."
- h. Issuance of this permit does not relieve the permittee of the obligation to obtain any other authorizations required by applicable federal, state and local law.



- i. This permit is subject to and does not derogate any present or future rights or powers of the State of Connecticut and conveys no rights in real or personal property nor any exclusive privileges, and is subject to any and all public and private rights and to any federal, state or local laws pertinent to the property or activity affected by such permit.
- j. This permit shall be signed below by the registered pesticide dealer at the time of chemical purchase. Once signed, this permit is invalid for further purchase of chemicals.

23-MAY-2003

Date of Permit Issuance

03422

Permit Number

Micha

Date of Chemical Purchase

Signature of Registered Pesticide Dealer

Michael Dezzani, Acting Director Pesticide, PCB and Underground Storage Tank Management Division

Bureau of Waste Management

zam

Please cut along dotted line:

.....

The permittee shall return this section to:

PESTICIDE, UNDERGROUND STORAGE TANK, PCB DIVISION BUREAU OF WASTE MANAGEMENT 79 ELM STREET HARTFORD, CT 06106-5127

Please return this section by December 31 of the calendar year in which the permit was issued and indicate the actual date and which of the approved chemicals were applied.

Permit Number: 03422

Date of chemical application:

Place a check mark in the box if the application of chemicals was not performed.



Public Notification Newspaper Shoreline Times



Notice of Pesticide Application in Lake Quonnipaug

Portions of Lake Quonnipaug, Guilford, CT will be treated with the herbicide Navigate, to control Eurasian milfoil. Less than five acres will be treated during the period June 11 – June 30, 2003. This work is part of research by The Connecticut Agricultural Experiment Station on the control of aquatic weeds. There are no use restrictions on water from Lake Quonnipaug following this application. Further information may be obtained from:

Mr. Greg Bugbee Department of Soil and Water The Connecticut Agricultural Experiment Station P.O. Box 1106 New Haven, CT 06504 (203) 974-8512

There are no restrictions on swimming, fishing and watering livestock. Do not use water from Lake Quonnipaug for irrigating plants or sprays for ornamental or agricultural crops until tests show levels of 2,4-D are below 100 parts per billion. The Connecticut Agricultural Experiment Station will be conducting the water tests. You may call Mr. Greg Bugbee (203) 974-8512 for updates on the water test results.



Public Notification Signs



CAUTION

Lake Treated with Pesticide to Control Milfoil

PESTICIDE NAME:NavigateDATE APPLIED: 6/24/2003APPLICATOR:Greg BugbeeTIME APPLIED: 6:30 AM - 3:30 PMDepartment of Soil and WaterPHONE:203 974-8512

Connecticut Agricultural Experiment Station

Do Not Use Water for the Following Purposes Until the Date and Time Noted Below: Swimming or Other Water Contact: *No Restriction* Fishing: *No Restriction* Irrigation: *Do Not Use until testing determines water is safe for plants.* Drinking and Cooking: *Do Not Use.* Livestock Watering: *Do Not Use for watering dairy cattle or farm animals.* Other: *Do Not Use for making pesticide spray solutions*

THIS SIGN MUST REMAIN POSTED UNTIL THE LATEST DATE ABOVE



Water Testing



Quonnipaug 2003	3 7	Temper	ature °C	2						
		5/19	6/17	6/25	7/2	7/17	8/4	8/20	9/12	10/31
Site	depth(m)									
Boat Launch	0.5	20.3	20.5	22	25.4	20.9				
	1	19.6	16.6	18.2	20.3	19.7				
Treatment	0.5		20.6	25.2	24.7	24.9				
	2		19.4	19	23.4	24.5				
Treatment + 100	0.5		21.3	25.3	25.3	24.9				
	4		16.7	17.5	17.2	17.1				
South Cove	0.5		22.4	26.5	26	24.2				
	2		21.4	24.2	24.6	23.9				
Center	0.5	17.3	21.5	24.9	25.6	24.5	26.8	26.3	21.0	12.3
	1.0	17.1	21.5		25.5	24.5	26.7	26.2	21.1	12.2
	2.0	16.9	21.3	20.0	24.2	24.4	26.7	26.1	21.0	12.1
	3.0	16.6	17.8	18.5	29.6	23.7	26.7	25.5	20.9	12.1
	4.0	15.9	16.1	17.1	17.7	18.3	22.3	23.1	20.8	12.1
	5.0	15.3	15.3	15.6	14.5	15.2	17.0	17.7	18.2	12.0
	6.0	13.7	13.9	13.7	13.3	13.4	13.7	14.4	14.7	11.9
	7.0	11.3	11.7	11.9	11.8	11.5	12.3	12.0	12.0	11.9
	8.0	9.4	9.8	10.2	10.5	10.2	10.4	10.5	10.9	11.8
	9.0	8.4	8.7	9.1	9.1	9.0	9.4	9.4	9.6	11.3
	10.0	7.7	8.3	8.5	8.3	8.3	8.6	8.8	8.9	10.3
	11.0	7.4	7.8	7.9	7.8	7.9	8.2	8.2	8.4	8.8
	12.0	7.2		7.5	7.6	7.6	7.7	8	7.8	8.4
	13.0	7.0		7.4	7.4	7.6	7.6	7.8	7.7	8.2
	14.0	7.0		7.4	7.3	7.5	7.5	7.6	7.6	8.2



Quonnipaug 2003		Dissol	ved O	xygen	(mg/L))				
		5/19	6/17	6/25	7/2	7/17	8/4	8/20	9/12	10/31
Site	depth(m)									
Boat Launch	0.5	9.7	11.9	11.3	9	4.0				
	1	10.8	14.6	10.3	14	2.0				
Treatment	0.5		9.5	8.2	8.5	7.6				
	2		10	8.7	7.6	7.4				
Treatment + 100	0.5		9	8.4	8.8	7.6				
	4		8.5	8	8.2	6.6				
South Cove	0.5		10.1	7.7	10.3	6.7				
	2		11.8	11.1	10	6.9				
Center	0.5	10.9	9.5	9.2	8.4	7.7	8.1	7.5	8.0	9.4
	1.0	10.6	9.7		8.6	7.5	7.8	7.5	7.8	9.1
	2.0	10.6	9.9	10.4	8.6	7.3	7.6	7.3	7.5	9.0
	3.0	10.9	9.9	9.6	9.2	7.1	7.6	6.5	7.6	8.9
	4.0	10.7	8.7	9.0	9.0	7.0	7.1	3.5	7.7	8.9
	5.0	10.9	7.5	7.6	6.5	5.6	5.5	3.0	4.3	8.8
	6.0	10.5	7.5	7.6	6.5	4.7	4.0	2.6	3.1	8.6
	7.0	10.6	7.7	7.2	6.2	4.7	3.8	2.6	1.8	8.6
	8.0	10.2	7.8	7.2	6.2	4.2	3.7	2.4	1.1	8.4
	9.0	9.1	7.4	6.8	5.4	4.1	3.3	1.7	0.7	7.2
	10.0	8.5	6.4	6.7	5.0	2.9	2.9	1.3	0.4	5.6
	11.0	8.5	5.8	4.4	2.8	1.9	1.3	0.9	0.3	0.5
	12.0	6.9		3.3	1.7	0.8	0.7	0.4	0.2	0.3
	13.0	6.5		2.6	1.1	0.7	0.5	0.3	0.2	0.3
	14.0	0.8		2.1	0.8	0.3	0.4	0.2	0.2	0.2



Quonnipaug 2003	F	o (ppb)						
Site	depth(m)	6/17	6/25	7/2	7/17	8/20	9/12	10/31
Center	0.5	41	18	29	18	18	8	16
	9.0	36	13		12	12	1	1

Quonnipaug 2003		2	.,4-D (pp	b)
Site	depth(m)	6/17	6/27	7/2
Boat Launch	0.5	0.0	0.0	4.6
	1	0.0	0.0	0.0
Treatment	0.5	0.0	8.9	4.7
	2	0.0	82.0	4.5
Treatment + 100	0.5	0.0	2.4	6.4
	4	0.0	0.0	5.9
South Cove	0.5	0.0	3.0	2.8
	2	0.0	0.0	3.4
Center	0.5	0.0	0.0	6.3
	9.0	0.0	0.0	2.6



Quonnipaug 2003			рΗ							
		5/19	6/17	6/25	7/2	7/17	8/4	8/20	9/12	10/31
Site	depth(m)									
Boat Launch	0.5	6.7	6.8	6.6	7.1	6.4				
	1		6.8	6.7	6.8	6.5				
Treatment	0.5		7.3	7.6	7.9	7.2				
	2		6.8	6.9	7.3	7.2				
Treatment + 100	0.5		7.2	7.1	7.7	7.2				
	4		7.1	6.8	6.7	6.6				
South Cove	0.5		7.9	7.1	8.0	7.0				
	2		7.8	7.4	8.4	6.8				
Center	0.5	6.6	6.7	6.8	7.2	7.2	7.2	6.3	6.3	6.6
	9.0	7.6	6.5	6.7	6.5	6.5	6.6	6.3	6.0	6.5

Quonnipaug 2003	A	Alkalini	ty							
		5/19	6/17	6/25	7/2	7/17	8/4	8/20	9/12	10/31
Site	depth(m)									
Boat Launch	0.5	35	29.5	42.6	35.5	37.3				
	1		29.6	33.3	51.7	40.7				
Treatment	0.5		30	38.3	31.5	30.1				
	2		30.7	27.3	29.7	30.2				
Treatment + 100	0.5		26.7	26.9	30	30.1				
	4		33.3	28.7	29.6	32.1				
South Cove	0.5		28.5	27.1	30.4	30.0				
	2		29.8	26.4	30.4	31.3				
Center	0.5	31.7	28.9	26.0	30.2	30.9	26.5	28.0	28.0	26.9
	9.0	33.1	30.3	34.8	31.5	33.3	34.7	39.0	32.0	22.6

Quonnipaug 2003		C	Conduc	tivity (a	ds/cm)				
Site	depth(m)	5/19	6/17	6/25	7/2 7/17	8/4	8/20	9/12	10/31
Boat Launch	0.5	90.3	72.6	102	0.16 0.172				
	1		81.7	88.4	0.12 0.142				
Treatment	0.5		73.7	79	0.14 0.147				
	2		76.4	79.4	0.14 0.142				
Treatment + 100	0.5		79.9	82.8	0.14 0.137				
	4		86.1	86.8	0.13 0.134				
South Cove	0.5		79.5	85.5	1.16 0.135				
	2		80.1	85.3	0.13 0.141				
Center	0.5	92.6	74.2	79.0	0.13 0.143	118.0	107.0	113.0	102.0
	9.0	92.6	88.1	96.6	0.13 0.146	135.0	126.0	129.0	99.6



Navigate Label and MSDS



NAVIGATE[®]

GRANULAR AQUATIC HERBICIDE FOR CONTROLLING CERTAIN UNWANTED AQUATIC PLANTS

ACTIVE INGREDIENTS:

2,4-Dichloroph	enoxyacetic acid, butoxyethyl ester	
INERT INGREDIENTS:		
	TOTAL	100.0%

*Isomer specific by AOAC method No. 6.D01-5 *2,4-Dichlorophenoxyacetic acid equivalent 19% by weight

EPA Est. No. 407-IA-2

EPA Reg. No. 71368-4-8959

KEEP OUT OF REACH OF CHILDREN

CAUTION

For Chemical Emergency, Spill, Leak, Fire, Exposure or Accident Call Chemtrec Day or Night 1-800-424-9300

STATEMENT OF PRACTICAL TREATMENT

IF SWALLOWED: Call a physician or Poison Control Center. Drink 1 or 2 glasses of water and induce vomiting by touching back of throat with finger. If person s, do not give anything by mouth and do not induce vomiting.

IF ON SKIN: Wash with plenty of soap and water. Get medical attention.

IF INHALED: Remove victim to fresh air. If not breathing, give artificial respiration, preferably mouth-to-mouth. Get medical attention.

IF IN EYES: Flush eyes with plenty of water. Call a physician if irritation persists.

PRECAUTIONARY STATEMENTS

CAUTION

HAZARDS TO HUMANS AND DOMESTIC ANIMALS

Harmful if swallowed, absorbed through skin, or inhaled. Causes eye irritation. Avoid contact with skin, eyes or clothing. Avoid broathing dust. When handling this product, wear chemical resistant gloves. Wash thoroughly with soap and water after handling.

When mixing, loading, or applying this product or repairing or cleaning equipment used with this product, wear eye protection (face shield or safety glasses), chemical resistant gloves, long-sleeved shirt, long pants, socks and shoes. It is recommended that safety glasses include front, brow and temple protection.

Wash hands, face and arms with soap and water as soon as possible after mixing, loading, or applying this product. Wash hands, face and hands with soap and water before eating, smoking or drinking. Wash hands and arms before using toilet. After work, remove all clothing and shower using soap and water. Do not reuse clothing worn during the previous day's mixing and loading or application of this product without cleaning first. Clothing must be kept and washed separately from other household laundry. Remove saturated clothing as soon as possible and shower

ENVIRONMENTAL HAZARDS

This product is toxic to fish. Drift or runoff may adversely affect fish and non-target plants. Do not apply to water except as specified on this label. Do not contaminate water when disposing of equipment washwaters. Do not apply to waters used for irrigation, agricultural sprays, watering dairy animals or domestic water supplies.

Clean spreader equipment thoroughly before using it for any other purposes. Vapors from this product may injure susceptible plants in the immediate vicinity. Avoid drift of dust to susceptible pla

MIXING OR LOADING: Most cases of ground water contamination involving phenoxy herbicides such as 2,4-D have been associated with mixing/loading and disposal sites. Caution should be exercised when handling 2,4-D pesticides at such sites to prevent contamination of ground water supplies. Use of clo systems for mixing or transferring this pesticide will reduce the probability of spills. Placement of the mixing/loading equipment on an impervious pad to contain spills will help prevent ground water contamination.

DIRECTIONS FOR USE

IT IS A VIOLATION OF FEDERAL LAW TO USE THIS PRODUCT IN A MANNER INCONSISTENT WITH ITS LABELING. READ THIS ENTIRE LABEL BEFORE USING THIS PRODUCT

STORAGE AND DISPOSAL

Do not contaminate water, food or feed by storage or disposal.

STORAGE

are in original container in a dry secured storage area.

PESTICIDE DISPOSAL

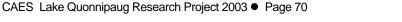
esticide wastes are toxic. Improper disposal of excess pesticide is a violation of Federal law and may contaminate ground water. If these wastes cannot be disposed of by use according to label instructions, contact your State Pesticide or Environmental Control Agency, or the Hazardous Waste representative at the nearest EPA Regional Office for guidance.

CONTAINER DISPOSAL

Do not reuse empty bag. Completely empty bag into application equipment. Then dispose of empty bag in a sanitary landfill or by incineration, or, if allowed by State and local authorities, by burning. If bag is burned, stay out of smoke.

NAVIGATE is a trademark of Applied Biochemists NET WT. 50 LBS. (22.68 KG)

13529





GENERAL PRECAUTIONS AND RESTRICTIONS Do not use in or near a greenhouse.

OXYGEN RATIO

Fish breathe oxygen in the water and a water-oxygen ratio must be maintained. Decaying weeds use up oxygen, but during the period when NAVIGATE[®] should be used, the weed mass is fairly sparse and the weed decomposition rate is slow enough so that the water-oxygen ratio is not disturbed by treating the entire area at one time.

If treatments must be applied later in the season when the weed mass is dense and repeat treatments are needed spread granules in lanes, leaving buffer strips which can then be treated when vegetation in treated lanes has disintegrated. During the growing season, weeds decompose in a 2 to 3 week period following treatment.

Buffer lanes should be 50 to 100 feet wide. Treated lanes should be as wide as the buffer strips.

WATER pH

Best results are generally obtained if the water to be treated has a pH less than 8. A pH of 8 or higher may reduce weed control. If regrowth occurs within a period of 6 to 8 weeks, a second application may be needed.

PERMIT TO USE CHEMICALS IN WATER

In many states, permits are required to control weeds by chemical means in public water. If permits are required, they may be obtained from the Chief, Fish Division, State Department of Conservation or the State Department of Public Health.

GENERAL INFORMATION

NAVIGATE[®] is formulated on special heat treated attactay granules that resist rapid decomposition in water, sink quickly to lake or pond bottoms and release the weed killing chemical in the critical root zone area.

This product is designed to selectively control the weeds listed on the label. While certain other weeds may be suppressed, control may be incomplete. Reduced control may occur in lakes where water replacement comes from bottom springs.

WHEN TO APPLY

For best results, spread NAVIGATE[®] in the spring and early summer, during the time weeds start to grow. If desired, this timing can be checked by sampling the lake bottom in areas heavily infested with weeds the year before.

If treatments are delayed until weeds form a dense mat or reach the surface, two treatments may be necessary. Make the second treatment when weeds show signs of recovery.

Treatments made after September may be less effective depending upon water temperatures and weed growth.

Occasionally, a second application will be necessary if heavy regrowth occurs or weeds reinfest from untreated areas.

HOW TO APPLY

FOR LARGE AREAS: Use a fertilizer spreader or mechanical seeder such as the Gerber or Gandy or other equipment capable of uniformly applying this product. Before spreading any chemical, calibrate your method of application to be sure of spreading the proper amount. When using boats and power equipment, you must determine the proper combination of (1) boat speed (2) rate of delivery from the spreader, and (3) width of swath covered by the granules.

FOR SMALL AREAS: (Around Docks or Isolated Patches of Weeds); Use a portable spreader such as the Cyclone seeder or other equipment capable of uniformly applying this product. Estimate or measure out the area you want to treat. Weight out the amount of material needed and spread this uniformly over the area. More uniform coverage is obtained by dividing the required amount in two and covering the area twice, applying the second half at right angles to the first. Use the following formula to calibrate your spreader's delivery in pounds of NAVIGATE PER MINUTE:

Miles per hour X spreader width X pounds per acre = pounds per 495 minute

Example: To apply 100 pounds of NAVIGATE per acre using a spreader that covers a 20 foot swath from a boat traveling at 4 miles per hour, set the spreader to deliver 16 pounds of NAVIGATE granules per minute.

4 mph x 20 feet x 100 Lbs./A = 16 Lbs/Min.

AMOUNTS TO USE

Rates of application vary with resistance of weed species to the chemical, density of weed mass at time of treatment, stage of growth, water depth, and rate of water flow through the treated area. Use the higher rate for dense weeds, when water is more than 8 feet deep and where there is a large volume turnover.

		POUNDS PER ACRE	POUNDS PER 2000 SQ. FT.
SUSCEPTIBLE V	VEEDS	1.000 M 100 M 100 M 100 M	
Water Milfoil	(Myriophyllum spp.)	100 TO 200	5
Water stargrass	(Heteranthera dubia)		
SLIGHTLY TO M RESISTANT WE			
Bladderwort	(Utricularia spp.)		
White water Lify	(Nymphaea spp.)		
Yellow water lily Or spatterdock*	(Nuphar spp.)	150 to 200	7-1/2 to 10
Water shield	(Brasenia spp.)		
Water chestnut	(Trapa natans)		
Coontail*	(Ceratophyllym Demersum)		

LIMITED WARRANTY AND DISCLAIMER

OR FITNESS FOR A PARTICULAR PURPOSE.

The manufacturer warrants (a) that this product conforms to the chemical description on the label; (b) that this product reasonably fit for the purposes set forth in the directions for use when it is used in accordance with such directions; and (c) that the directions, warning and other statements on the label are based upon responsible experts' evaluation of reasonable tests of effectiveness, of toxicity to laboratory animals and to plants, and of residues on food crops and upon reports of field experience. Tests have not been made on all varieties or in all states or under all conditions. THE MANUFACTURER NEITHER MAKES NOR INTENDS, NOR DOES IT AUTHORIZE ANY AGENT OR REPRESENTATIVE TO MAKE, ANY OTHER WARRANTIES, EXPRESS OR IMPLIED, AND IT EXPRESSLY EXCLUDES AND DISCLAIMS ALL IMPLIED WARRANTIES OF MERCHANTABILITY OF DISCLAIMS ALL IMPLIED WARRANTIES OF MERCHANTABILITY

THIS WARRANTY DOES NOT EXTEND TO, AND THE BUYER SHALL BE SOLELY RESPONSIBLE FOR, ANY AND ALL LOSS OR DAMAGE WHICH RESULTS FROM USE OF THIS PRODUCT IN ANY MANNER WHICH IS INCONSISTENT WITH THE LABEL DIRECTIONS, WARNINGS OR CAUTIONS.

BUYER'S EXCLUSIVE REMEDY AND MANUFACTURER'S OR SELLER'S EXCLUSIVE LIABILITY FOR ANY AND ALL CLAIMS, LOSSES, DAMAGES, OR INJURIES RESULTING FROM THE USE OR HANDLING OF THIS PRODUCT, WHETHER OR NOT BASED IN CONTRACT, NEGLIGENCE, STRICT LIABILITY IN TORT OR OTHERWISE SHALL BE LIMITED. AT THE MANUFACTURER'S OPTION, TO REPLACEMENT OF, OR THE REPAYMENT OF THE PURCHASE PORCIE FOR, THE QUANTITY OF PRODCUT WITH RESPECT TO WHICH DAMAGES ARE CLAIMED. IN NO EVENT SHALL MANUFACTURER OR SELLER BE LIABLE FOR SPECIAL, INDIRECT OR CONSEQUENTIAL DAMAGES RESULTING FROM THE USE OR HANDLING OF THIS PRODUCT.

NOTICE TO BUYER

Purchase of this material does not confer any rights under patents governing this product or the use thereof in countries outside of the United States.

MANUFACTURED FOR:

applied biochemists MILWAUKEE, WI 1-800-558-5106

			RGENC		
	CHE	ENCY: SPILL, LEAK, MTREC - DAY or NIG	FIRE, EXF HT - (800)	OSURE OR A0 424-9300	CIDENT CALL
Product Name:		AB NAVIG	ATE	~	EPA Reg. No. 71368-4-8959
		SECTION I - GEI	NERAL INF	ORMATION	
Manufacturer's Name:		APPLIED BIOCH W175 N11163 S Suite 234	HEMISTS		
Trada Nama 9 Curanuma		Germantown, W (800) 558-5106	1 53022-4	799	
Trade Name & Synonyms Chemical Name & Synony		AB NAVIGATE 2,4-D: 2,4-DICH ESTER	LOROPHE	NOXYACETIC	ACID, BUTOXYETHYL
Generic Description: Formula: D.O.T. Proper Shipping N		AQUATIC HERE H ₁₈ Cl ₂ O ₄ Not Regulated	BICIDE		
U.N. or N.A. Identification D.O.T. Hazard Class: D.O.T. Emergency Respo		Not Regulated Not Applicable Not Assigned			
Hazardous Mat'ls ID System Valu Nat'l Fire Protection Assn. (NFPA	704M): Hea	Ith -1 Flammability	-1	Reactivity -0 Reactivity -0	Personal Protection -F Specific Hazard: None
		SECTION II - HAZ	ARDOUS	NGREDIENTS	
Hazardous Compo 2,4-Dichloropher	onent(s)	<u>CAS#</u>	PEL		TLV
Acid, Butoxyeth Crystalline Silica	nyl Éster	1929-73-3 14808-60-7	10 mg/m ³ 0.1 mg/m	3 3	10 mg/m ³ 0.1 mg/ ³
be health hazards are listed i	if they comprise	1% or more of the comp	osition. Mat	erials identified as	.1200. Materials determined to s carcinogens are listed if they vided in 29 CFR 1910.1200 (i)
(1).	•				
(1).		SECTION III	- PHYSICA	L DATA	
(1). Boiling Point (F): Vapor Pressure (mm Hg): Vapor Density (air = 1): Melting Point (F): Solubility in Water: Appearance & Odor;	NOT KNOWI NOT KNOWI NOT KNOWI NOT KNOWI INSOLUBLE GRAY/TAN C	SECTION III N Specific N % Vola N Evapor N SRANULES WITH MI	- PHYSICA c Gravity (w tile (by Volu ation Rate:	AL DATA vater = 1): ume): (<u>Ether = 1)</u> ULIC ODOR.	NOT KNOWN NOT DETERMINED < 1
(1). Boiling Point (F): Vapor Pressure (mm Hg): Vapor Density (air = 1): Melting Point (F): Solubility in Water: Appearance & Odor:	NOT KNOWI NOT KNOWI NOT KNOWI INSOLUBLE GRAY/TAN O	SECTION III N Specific N % Vola N Evapor N GRANULES WITH MII SECTION IV - FIR	- PHYSICA c Gravity (w tile (by Volu ation Rate: LD PHENC RE & EXPL	AL DATA vater = 1): ume): (<u>Ether = 1)</u> ULIC ODOR. OSION DATA	NOT KNOWN NOT DETERMINED < 1
(1). Boiling Point (F): Vapor Pressure (mm Hg): Vapor Density (air = 1): Melting Point (F): Solubility in Water: Appearance & Odor:	NOT KNOWI NOT KNOWI NOT KNOWI INSOLUBLE GRAY/TAN C RAY/TAN C NOT CO2 THI cedures: WE/	SECTION III N Specific N % Vola N Evapor N SRANULES WITH MII SECTION IV - FIR F FLAMMABLE , WATER, DRY CHE S PRODUCT IS INVC AR APPROVED SELI	- PHYSICA c Gravity (w tile (by Volu ation Rate: LD PHENC LD PHENC RE & EXPL MICAL OR LVED. F-CONTAIN	AL DATA vater = 1): ume): (Ether = 1) ULIC ODOR. OSION DATA Metho FOAM TO FIGH VED BREATHIN	NOT KNOWN NOT DETERMINED < 1 d: hT FIRES IN WHICH IG APPARATUS. DIKE
(1). Boiling Point (F): Vapor Pressure (mm Hg): Vapor Density (air = 1): Melting Point (F): Solubility in Water: Appearance & Odor; Flash Point (F): Extinguishing Media: Special Fire Fighting Proc Unusual Fire & Explosion	NOT KNOWI NOT KNOWI NOT KNOWI INSOLUBLE GRAY/TAN C GRAY/TAN C CO2 THI cedures: WC Hazards: THE SUL	SECTION III N Specific N % Vola N Evapor N SRANULES WITH MII SECTION IV - FIR FLAMMABLE WATER, DRY CHE S PRODUCT IS INVO AR APPROVED SELI PREVENT CONTAMI PREVENT CONTAMI FUR DIOXIDES AND	- PHYSICA c Gravity (w tile (by Volu- ation Rate: LD PHENC RE & EXPL MICAL OR MICAL OR MICAL OR DEVED. CONTAIN NATION O DION PRO() HYDROC	AL DATA vater = 1): Jme): (<u>Ether = 1</u>) ULIC ODOR. OSION DATA Metho FOAM TO FIGH VED BREATHIN F WATER SOU DUCTS INCLUE HLORIC ACID.	NOT KNOWN NOT DETERMINED < 1 d: 1T FIRES IN WHICH IG APPARATUS. DIKE RCES. DE OXIDES OF CARBON,
(1). Boiling Point (F): Vapor Pressure (mm Hg): Vapor Density (air = 1): Melting Point (F): Solubility in Water: Appearance & Odor: Extinguishing Media: Special Fire Fighting Proc Unusual Fire & Explosion	NOT KNOWI NOT KNOWI NOT KNOWI INSOLUBLE GRAY/TAN G GRAY/TAN G CO2 THI cedures: WE/ TO I Hazards: THE SUL	SECTION III N Specific N % Vola N Evapor SRANULES WITH MII SECTION IV - FIR FLAMMABLE , WATER, DRY CHE S PRODUCT IS INVC AR APPROVED SELF PREVENT CONTAMI CRMAL DECOMPOSI FUR DIOXIDES AND SECTION V -	- PHYSICA c Gravity (w tile (by Volu ation Rate: LD PHENC LD PHENC E & EXPL MICAL OR DEVED. F-CONTAIN NATION O TION PROI D HYDROC REACTIVI	AL DATA vater = 1): (Ether = 1) (Ether = 1) ALIC ODOR. OSION DATA Methor FOAM TO FIGH NED BREATHIN F WATER SOU DUCTS INCLUE HLORIC ACID. TY DATA	NOT KNOWN NOT DETERMINED < 1 d: ht FIRES IN WHICH IG APPARATUS. DIKE RCES. DE OXIDES OF CARBON,
(1). Boiling Point (F): Vapor Pressure (mm Hg): Vapor Density (air = 1): Melting Point (F): Solubility in Water: Appearance & Odor: Extinguishing Media: Special Fire Fighting Proc Unusual Fire & Explosion	NOT KNOWI NOT KNOWI NOT KNOWI NOT KNOWI INSOLUBLE GRAY/TAN C GRAY/TAN C CO2 THI CO2 TH	SECTION III N Specific N % Vola N Evapor SRANULES WITH MII SECTION IV - FIR FLAMMABLE , WATER, DRY CHE S PRODUCT IS INVC AR APPROVED SELF PREVENT CONTAMI CRMAL DECOMPOSI FUR DIOXIDES AND SECTION V -	- PHYSICA Gravity (w tile (by Volu ation Rate: LD PHENC LD PHENC E & EXPL MICAL OR E-CONTAIN NATION O TION PROI D HYDROC REACTIVI DIZERS.	AL DATA vater = 1): (Ether = 1) (Ether = 1) ALIC ODOR. OSION DATA Methor FOAM TO FIGH VED BREATHIN F WATER SOU DUCTS INCLUE HLORIC ACID. TY DATA X PRODUCTS INC AND HYDROC	NOT KNOWN NOT DETERMINED < 1 d: ht FIRES IN WHICH IG APPARATUS. DIKE RCES. DE OXIDES OF CARBON, Stable CLUDE OXIDES OF



	zards: lazards:	SECTION VI - HEA LD _{50(Rat)} >2000 mg/Kg THIS PRODUCT CON CRYSTALLINE SILICA HUMAN CARCINOGEN DAMAGE, KIDNEY DA				
Acute Health Ha Chronic Health H	zards: lazards:	LD _{50(Rat)} >2000 mg/Kg THIS PRODUCT CON CRYSTALLINE SILICA HUMAN CARCINOGEI DAMAGE, KIDNEY DA				
		THIS PRODUCT CON CRYSTALLINE SILICA HUMAN CARCINOGEN DAMAGE, KIDNEY DA	TAINE CLAV INDO L		========	
Signs & Symptor	ns of Exposure:	HUMAN CARCINOGEN DAMAGE, KIDNEY DA				
Signs & Symptor	ns of Exposure:	DAMAGE, KIDNEY DA	CRYSTALLINE SILICA (A COMPONENT OF CLAY) AS A PROBABLE			
Signs & Symptor	ns of Exposure:					
	ns of Exposure.	EYE CONTACT MAY C				
			SLIGHT SKIN IRRITATION. INHALATION OF DUST MAY CAUSE			
		IRRITATION TO RESP				
		NAUSEA, VOMITING,			IESS	
Madical Canditia	na Canarally	MYOTONIA, AND A FA	ALL IN BLOOD PRES	SURE.		
Medical Conditio Aggravated by E		MAY AGGRAVATE EX	ISTING CHRONIC RE	SPIRATORY P	ROBLEMS	
iggravated by E	Aposono.	SUCH AS ASTHMA, EI				
		IRRITATE SKIN DISEA	CALENCE STRATE STRATEGY AND A	n, 90,000,000,000,000,000,000,000,000,000		
Chemical Listed	the set of	tential Carcinogen by:				
		oxicology Program:	Yes:	No: 🖌		
		onographs:	Yes:	No: 🗸		
Emergency & Fi	O.S.H.A. st Aid Procedures:	FOR PRINCIPLE ROU	Yes:		EMERCENC	
Emergency & Fi	st Ald Procedures.	PROCEDURES BELOV		REPROPRIATE	LIMEROLING	
		NEVER GIVE ANYTHI		N UNCONSCIO	JS PERSON	
Route of Entry:	Inhalation:	REMOVE TO FRESH A				
	Eyes:	FLUSH WITH FRESH	WATER FOR AT LEA	ST 15 MINUTES	5.	
	Skin:	CALL A PHYSICIAN. WASH SKIN WITH PLI		WATER		
	SKIII.	WASH CLOTHES THC				
	Ingestion:	DRINK 2-3 GLASSES			TING.	
		CALL A PHYSICIAN.				
	SF(CTION VII - SPILL OR LE				
Steps to be Take	n in Case Material is		SWEEP UP AND PLA			
		CONTAINERS.DO NO CONTAMINATION OF		WATER AS II	CAN CAUSE	
Waste Disposal Methods:		DISPOSE OF IN ACCORDANCE WITH LOCAL, STATE AND FEDERAL				
		REGULATIONS. 100 LBS. RESULTS IN A REPORTABLE QUANTITY				
		AS SPECIFIED BY D.C			.===========	
	SECTION VIII	- SPECIAL PROTECTION	AND CONTROL ME	ASURES		
Respiratory Prote	ection (Specify Type)	: NOT REQUIRED				
Ventilation -	Local Exhaust:	MECHANICAL	Special Exha	ust: STAND DC		
	Mechanical Exhaus	t.	Other Exhaus	WHEN US	NG.	
22 N. 5425 Marca		PLASTIC OR CHE	MICAL RESISTANT			
Protective Equip			S OR CHEMICAL GO	GGLES		
		DDOTE OTH IT AL				
Eye Protection: Other Protective	Equipment:	PROTECTIVE CLC				
Protective Equip Eye Protection: Other Protective Work or Hygienic	Equipment:	USE SAFE CHEM	DO DDECENITED DV	I DI DI VIA I EN AL		
Eye Protection: Other Protective Work or Hygienic	Equipment:	USE SAFE CHEM FOR THE HAZARI	DS PRESENTED BY			
Eye Protection: Other Protective Work or Hygienic	Equipment: c Practices:	USE SAFE CHEM FOR THE HAZARI SECTION IX - SPECIAL F	PRECAUTIONS			
Eye Protection: Other Protective Work or Hygienio	Equipment: c Practices:	USE SAFE CHEM FOR THE HAZARI SECTION IX - SPECIAL F	PRECAUTIONS			
Eye Protection: Other Protective Work or Hygienio	Equipment: c Practices: e Taken in Handling a DO NOT S	USE SAFE CHEM FOR THE HAZARI SECTION IX - SPECIAL F and Storage: SWALLOW, BREATH DUS	PRECAUTIONS	OD, CONTAMIN	ATE WATEF	
Eye Protection: Other Protective Work or Hygienio	Equipment: c Practices: e Taken in Handling a DO NOT S FOOD OR	USE SAFE CHEM FOR THE HAZARI SECTION IX - SPECIAL F and Storage: WALLOW, BREATH DUS FEED, APPLY TO WATE	PRECAUTIONS T, STORE NEAR FO	OD, CONTAMIN	ATE WATER	
Eye Protection: Other Protective Work or Hygienia	Equipment: c Practices: e Taken in Handling a DO NOT S FOOD OR SPRAYS,	USE SAFE CHEM FOR THE HAZARI SECTION IX - SPECIAL F and Storage: SWALLOW, BREATH DUS FEED, APPLY TO WATE WATERING DAIRY ANIM	PRECAUTIONS T, STORE NEAR FO RS USED FOR IRRIC ALS OR DOMESTIC N	OD, CONTAMIN GATION, AGRIC WATER SUPPL	ATE WATEF ULTURAL ES.	
Eye Protection: Other Protective Work or Hygienio	Equipment: c Practices: e Taken in Handling a DO NOT S FOOD OR SPRAYS, ns: AVOID DR	USE SAFE CHEM FOR THE HAZARI SECTION IX - SPECIAL F and Storage: WALLOW, BREATH DUS FEED, APPLY TO WATE WATERING DAIRY ANIM. RIFT TO SUSCEPTIBLE PI	PRECAUTIONS T, STORE NEAR FO RS USED FOR IRRIC ALS OR DOMESTIC V LANTS. AVOID GET	OD, CONTAMIN GATION, AGRIC WATER SUPPLI TING INTO EYE	ATE WATER ULTURAL ES.	
Eye Protection: Other Protective Work or Hygienic EEEEEEEEEEEEEEEEEEEEEEEEEEEEEEEEEEEE	Equipment: c Practices: e Taken in Handling a DO NOT S FOOD OR SPRAYS, ns: AVOID DR	USE SAFE CHEM FOR THE HAZARI SECTION IX - SPECIAL F and Storage: WALLOW, BREATH DUS FEED, APPLY TO WATE WATERING DAIRY ANIM. RIFT TO SUSCEPTIBLE PI CLOTHING. KEEP O	PRECAUTIONS T, STORE NEAR FO RS USED FOR IRRIC ALS OR DOMESTIC N	OD, CONTAMIN GATION, AGRIC WATER SUPPLI TING INTO EYE	ATE WATER ULTURAL ES.	
Eye Protection: Other Protective Work or Hygienia Precautions to b Other Precautior	Equipment: c Practices: e Taken in Handling a DO NOT S FOOD OR SPRAYS, is: AVOID DR SKIN OR O	USE SAFE CHEM FOR THE HAZARI SECTION IX - SPECIAL F and Storage: WALLOW, BREATH DUS FEED, APPLY TO WATE WATERING DAIRY ANIM, RIFT TO SUSCEPTIBLE PI CLOTHING. KEEP O LAS TYPICAL VALUES AND NOT	PRECAUTIONS ST, STORE NEAR FOU RS USED FOR IRRIC ALS OR DOMESTIC N LANTS. AVOID GET UT OF REACH OF CI	OD, CONTAMIN BATION, AGRIC WATER SUPPL TING INTO EYE HILDREN	ATE WATEF ULTURAL IES. S, ON ANTY, EITHER	
Eye Protection: Other Protective Work or Hygienia Precautions to b Other Precaution THESE DATA ARE C EXPRESSED OR IMF	Equipment: c Practices: e Taken in Handling a DO NOT S FOOD OR SPRAYS, is: AVOID DR SKIN OR (OFFERED IN GOOD FAITH PLIED, IS HEREBY MADE.	USE SAFE CHEM FOR THE HAZARI SECTION IX - SPECIAL F and Storage: SWALLOW, BREATH DUS FEED, APPLY TO WATE WATERING DAIRY ANIM RIFT TO SUSCEPTIBLE PI CLOTHING. KEEP O	PRECAUTIONS T, STORE NEAR FOU RS USED FOR IRRIC ALS OR DOMESTIC N LANTS. AVOID GET UT OF REACH OF CI T AS A PRODUCT SPECIFIC RIAL HYGIENE AND SAFE	OD, CONTAMIN GATION, AGRIC WATER SUPPL TING INTO EYE HILDREN CATION, NO WARR HANDLING PROCEI	ATE WATER ULTURAL IES. S, ON ANTY, EITHER DURES ARE	

DJK Date of Last Revision: 9/30/99

